

2021 DISTRICT LEAGUE TABLE REPORT





Generating Evidence for Addressing Unequal Access to Services and Development Opportunities for Children

November 2022

National Development Planning Commission (NDPC) and UNICEF Ghana







2021 District League Table (2021 DLT)

Published by:

National Development Planning Commission, No.13 Switchback Road, Cantonments, Accra.

© National Development Planning Commission All rights reserved.

Material in this publication may be freely quoted or reprinted, subject to acknowledgement .

This report is available on the NDPC website: www.ndpc.gov.gh and UNICEF Ghana website: www.unicef.org/ghana

Foreword



The District League Table (DLT), since its inception in 2014 has served as one of the important tools for measuring the status of development at the subnational level. The tool is in pursuance of the National Development Planning Commission's mandate of monitoring and evaluating development outcomes by highlighting inequalities and disparities in wellbeing across the country. It also provides a multi-sectoral, integrated assessment of how Ghana is developing across all its Metropolises, Municipalities and Districts (MMDs), based on selected sectors and indicators.

The 2021 DLT Report ranked all 261 MMDs on the wellbeing of its citizens based on seven sectors and twenty-two indicators with a focus on the survival and development of children. The selected indicators incorporate both the Sustainable Development Goals (SDGs) and African Union Agenda 2063 indicators to generate appropriate district level data and analysis for achieving these international commitments. The sectors are: health; education; water; sanitation; energy; nutrition; and governance. Compared to the 2020 DLT Report, the sectors have been expanded to include nutrition. Similarity in the selected sectors and indicators offers the opportunity for further analysis and comparison of progress for the current



(2021) and immediate past (2020) editions. Significant efforts have also been made to enhance the quality of the analysis, despite challenges related to the availability, regularity, and accuracy of administrative data on development outcomes at the district level.

The National Development Planning Commission (NDPC) and the United Nations Children's Fund (UNICEF) continue to collaborate to generate evidence through robust monitoring and evaluation systems at all levels for informed decision making and effective resource mobilisation for implementation of plans. Results from the 2020 DLT Report attracted support from some partners to address the disparities at the district level while sustaining gains made by best ranked districts.

NDPC, in collaboration with UNICEF and other partners, is committed to addressing disparities in development. Efforts are being made to integrate DLT into the allocation formula used for the District Assemblies Common Fund (DACF) to ensure resources are equitably distributed. This therefore calls for effective collaboration with all partners and district assemblies to work towards sustaining the DLT.

Professor George Gyan-Baffour Chairman, NDPC

Kodjo Esseim Mensah-Abrampa, PhD **Director-General. NDPC**

Acknowledgements

NDPC and UNICEF Ghana are appreciative of the support in the form of data and contributions received from Ministries, Departments and Agencies (MDAs) and Metropolitan, Municipal and District Assemblies (MMDAs). Special appreciation goes to the Ministry of Health, Ghana Health Service, Ministry of Education, Ghana Education Service, Ministry of Gender, Children and Social Protection, National Health Insurance Authority, Ministry of Local Government, Decentralization and Rural Development, Office of Head of Local Government Services and Ghana

Statistical Service. In addition, MMDAs are acknowledged for the submission of reports that provided valuable information for the District League Table Report.

Further appreciation goes to the data analysis team from the Center for Social Policy Studies, University of Ghana, led by Dr. Kwadwo Opoku, the DLT Steering Committee and Technical Working Group from selected MDAs, the Social Policy and Inclusion Section of UNICEF Ghana, and the staff at NDPC working on the DLT for their technical expertise.

Table of Contents

Foreword	"	3.4 Water	20
Acknowledgements	iii	3.4.1 District Analysis	20
Table of Contents	iv	3.4.2 Regional Analysis	22
List of Tables, Figures and Maps	v	3.5 Sanitation	24
List of Abbreviations	vii	3.5.1 District Analysis	24
Executive Summary	viii	3.5.2 Regional Analysis	26
1. Introduction	1	3.6 Energy	28
2. Methodology	3	3.6.1 District Analysis	28
2.1 Data Cleaning, Standardization Indicator Selection	and 3	3.6.2 Regional Analysis	31
2.2 Calculation of Sectoral Index Scor		3.7 Governance	33
Each District	4	3.7.1 District Analysis	33
2.3 Derivation of DLT Index Score for District	Each 4	3.7.2 Regional Analysis	35
3. Sector Analysis	5	4. Total DLT Score and Ranking	37
3.1 Education	5	4.1 District Total DLT Analysis	37
3.1.1 District Analysis	5	4.2 Regional total DLT Analysis	39
3.1.2 Regional Analysis	8	F. Complysion and December dati	
3.2 Health	10	5. Conclusions and Recommendati	10ns 41
3.2.1 District Analysis	10	5.1 Conclusions	41
3.2.2 Regional Analysis	13	5.2 Policy Recommendations	41
3.3 Nutrition	15	Annex I: District DLT Total and	
3.3.1 District Analysis	15	Sectoral Scores	42
3.3.2 Regional Analysis	18		

List of Tables, Figures and Maps

List of Tables	Table 18: Regional District League Table Scores and Ranking 39
Table 1: Sectors and indicators used for District League Table 2	Table A1: MMDs DLT Scores and Ranking by Sectors 42
Table 2: Top 10 MMDs in Education Sector 5	
Table 3: 10 Least Scoring MMDs in Education Sector 6	List of Figures Figure 1: Education Performance by
Table 4: Top 10 MMDs in the Health Sector	Region 8
Table 5: 10 MMDs with the Least Scores in	Figure 2: Health Performance by Region
the Health Sector 11	Figure 3: Nutrition Performance by Region
Table 6: Top 10 MMDs in the Nutrition Sector 15	Figure 4: Water Performance by Region
Table 7: Lowest Scoring 10 MMDs in the Nutrition Sector 15	Figure 5: Sanitation Performance by Region 26
Table 8: Top 12 MMDs in the Water Sector	Figure 6: Energy Performance by Region
Table 9: Lowest Scoring 10 MMDs in the Water Sector 20	Figure 7: Governance Performance by Region
Table 10: Top 12 MMDs in the Sanitation Sector 24	Region
Table 11: Lowest Scoring 10 MMDs in the	List of Maps
Sanitation Sector 24	Map 1: Distribution of Education Scores by District
Table 12: Top 30 MMDs in Energy 28	Map 2: Regional Distribution of Education
Table 13: Lowest Scoring 11 MMDs in Energy 29	Scores 9
Table 14: Top 10 MMDs in the Governance Sector 33	Map 3: Distribution of Health Scores by District 12
Table 15: Lowest Scoring 10 MMDs in Governance Sector 33	Map 4: Regional Distribution of Health Scores 14
Table 16: Top 10 MMDsin DLT Scores 37	Map 5: Distribution of Nutrition Scores by District 17
Table 17: Ten MMDs with the Least Score in	La con income con income

DLT

Map 6: Regional Distribution of Nutrition

2021 DLT

Map 7: Distribution of Water Scores by District 21	Map 12: Regional Distribution of Energy Scores 32
Map 8: Regional Distribution of Water Scores 23	Map 13: Distribution of Governance Scores by District 34
Map 9: Distribution of Sanitation Scores by District 25	Map 14: Regional Distribution of Governance Scores 36
Map 10: Regional Distribution of Sanitation Scores 27	Map 15: Distribution of Overall Scores by District 38
Map 11: Distribution of Energy Scores by District 30	Map 16: Regional Distribution of Overall Scores 40

List of Abbreviations

ANC	Antenatal care
APR	Annual Progress Report
BECE	Basic Education Certificate Examination
CDD-Ghana	Ghana Center for Democratic Development
DACF	District Assemblies Common Fund
DHIMS	District Health Information Management System
DLT	District League Table
EFA	Explanatory Factor Analysis
EMIS	Educational Management Information System
JHS	Junior High School
KG	Kindergarten
MDAs	Ministries, Departments and Agencies
MDs	Municipalities and Districts
MMDAs	Metropolitan, Municipal, and District Assemblies
MMDs	Metropolises, Municipalities, and Districts
MSA	Measuring of Sampling Adequacy
NDPC	National Development Planning Commission
PCA	Principal Component Analysis
PNC	Postnatal care
SDGs	Sustainable Development Goals
SHS	Senior High School
UNICEF	United Nations Children's Fund

Executive Summary

The 2021 District League Table (DLT) Report builds on the progress of work accomplished over the last six editions and provides an assessment of the levels of development across all the 261 Metropolises, Municipalities and Districts (MMDs) of Ghana, based on selected indicators from health, nutrition, education, water, sanitation, energy and governance. In all, 22 indicators were used to prepare the 2021 DLT report.

As in previous years, the indicators were selected, taking into consideration four important criteria – (i) key priority for people's social wellbeing and development; (ii) available in an annually produced national database for every district in Ghana on a timely basis; (iii) represent an output or outcome, not an input; (iv) assess equity and accessibility. The data used for the DLT scores were provided by the Ministries, Departments and Agencies (MDAs) responsible for the respective sectors and indicators.

The factor analysis methodology was deployed in developing the scores and rankings to allow for weighting as some sectors had more than one indicator. The report ranks all MMDs in each of the seven sectors. Regional level analysis has also been done to show the levels of regional disparities across each of the seven sectors, as well as for the overall ranking.

The 2021 District League Table Report has once again provided evidence of the wide disparities in the levels of social development across the country and highlights how some segments of the population, including children, are left behind in access to service delivery and development outcomes simply as a result of where they reside.

Education



In the education sector, the gap between the top-ranked district, Ga West Municipality

(with a score of 90.16%) and Ayawaso North Municipality (with a score of only 3.52%) is 86.64 percentage points. In general, the average regional scores for education are not good, with the best performing region, Greater Accra scoring just 32.41 percent, compared to 14.46 percent for the worst performing region.

Health



In the health sector, seven (7) MMDs – Asutifi South District, Korle-Klottey Municipality, Ayawaso North Municipality, Tema Metropolis, Ayawaso East District, Birim Central Municipality and Chereponi District – scored 100 percent, while the bottom- ranked, Ga Central Municipality, scored just 7.47 percent. At the regional level, the North East Region topped with 90.48 percent, while Greater Accra Region was at the bottom with 55.88 percent.

Nutrition



In the area of nutrition, Okere District in the Eastern Region topped with a score of 100 percent, while the bottom-ranked, Kassena Nankana Municipality in the Upper East Region scored just 7.82 percent. The regional analysis shows that Eastern Region topped with 90.18 percent, and Upper East Region came in at the bottom with 70.68 percent. All Municipalities and Districts (MDs) in the Eastern Region, with the exception of Akyemansa District scored above 80 percent.

Water



In the water sector, 12 MMDs - Mampong Municipality, Ablekuma West Municipality, Krowor Municipality, Korle-Klottey Municipality, Cape Coast Metropolis, Accra Metropolis, Ga North Municipality, Ablekuma North Municipality, Effutu Municipality, La Dade-Kotopon Municipality, Kpone-Katamanso Municipality, and

Ayawaso Central Municipality–scored 100 percent, while the bottom-ranked district, Nanton District, scored just 1.11 percent. For the regional analysis, Greater Accra Region had 90.86 percent to place first, while Northern Region scored 54.91 percent to place sixteenth.

Sanitation



For the sanitation sector, two municipalities Krowor and Adentan – scored 100 percent, while Sekyere South District, recorded the lowest score of 6.65 percent. The average regional scores for sanitation had Greater Accra Region topping with 68.58 percent, compared to 24.31 percent for the bottom region, Savannah.

Energy 4



Thirty MMDs had universal access to electricity, with over half of them in the Greater Accra Region, while Yunyoo-Nansuan District in the North East Region had only 5 percent coverage. Overall, the Greater Accra Region topped at the regional level with 97.92 percent coverage, while the Savannah Region scored 47.40 percent.

Governance



Generally MMDs performed very well in the area of governance with scores exceeding 80 percent. Four Municipalities and Districts (MDs) - Suaman District (Western North), Afigya-Kwabre North District (Ashanti),

Berekum East Municipality (Bono) and Karaga District (Northern) topped with a score of 100 percent each, while the bottomranked, Keta Municipality (Volta), scored just 22.89 percent. The regional analysis shows that Greater Accra Region topped with 92.43 percent, with North East Region coming in at the bottom with 80.61 percent.

Overall

The Tema Metropolis emerged as the overall top-ranked MMD for the 2021 District League Table, with an overall score of 81.78 percent. This is the second time that Tema has been adjudged the best MMD in the DLT, making it the only local authority to achieve this fete. The lowest ranked district of the 2021 DLT was Nanton in the Northern Region, with a score of 38.66 percent. The obvious wide gap between Tema and Nanton should therefore be a cause of concern for all development actors - from the national to the sub-national level. In terms of the regional ranking, the Greater Accra Region had 72.37 percent to place first and the Savannah Region was sixteenth with 52.61 percent.

It is obvious from the wide disparities in service delivery across the country that, many populations, especially in the lower ranked MMDs are being left behind, simply because of where they live. Without a deliberate effort at reducing inequality, accompanied by equitable resource allocation, the SDGs are unlikely to be achieved by the 2030 target year.

1. Introduction

Background

The District League Table (DLT) was initiated by UNICEF Ghana, in partnership with CDD-Ghana in 2014, as a tool for tracking national development; highlighting districts that are doing well and those challenged in terms of wellbeing of their populations. The DLT ranks all Metropolis, Municipalities and Districts (MMDs) in Ghana based on selected indicators from various sectors of the country. The DLT has been produced and disseminated annually with various modifications to indicators and methodology.

Key partners over the years have included the Ministry of Local Government, Decentralization and Rural Development, the Ghana Statistical Service, the Office of Head of Local Government Service. the Ministry of Health and the Ministry of Education. The Regional and District Planning and Coordinating Units have also been involved, especially during the regional pre-launch and post-launch events. Parliament, notably the Committees on Local Government and Poverty Reduction have also appreciated the outcomes of the DLT and are committed to supporting efforts toward equitable resource allocation to the districts.

Activities, with respect to past DLTs, especially the national and regional Launches of the reports have generated a significant amount of public interest with the support of the media, leading to increased awareness of disparities among districts. The report has also generated discussions at the district level, and therefore provided a platform for enhanced social accountability between District Assemblies and their citizens.

Even though the DLT has raised issues regarding wide disparities in wellbeing among the 261 MMDs, the bigger objective of generating action by Government and its stakeholders towards ensuring better

prioritisation and equitable resource allocation, has not been achieved. In this regard, the partnership structure changed in 2021 to involve NDPC, the government's lead agency for national development planning, to enhance the use of the DLT Reports.

Goal for the DLT

The goal of the 2021 DLT remains the same as previous ones: to generate appropriate district level data, conduct an independent analysis, and make findings and recommendations with key messages to engender policy dialogue and actions at both the national and district levels, towards reducing inequalities and leaving no child behind in achieving the SDGs.

Objectives of the DLT

The objectives of the DLT have not changed over the years, and are as follows:

- 1. To enable Government gain better understanding of the status of wellbeing across the MMDs in the country
- To provide the evidence and basis for more equitable resource allocation and social investment to reduce disparities among MMDs
- 3. To increase social accountability around service delivery between national/local government and citizens; and
- 4. To improve state responsiveness to development issues at the subnational level

Scope

The DLT concept is developed around a framework composed of two important elements: sectors and indicators. The sectors represent development dimensions of wellbeing. Appropriate indicators provide best measure of development within the sectors.

The selection of indicators for the DLT is mainly influenced by the following criteria:

- 1. A key priority sector for people's wellbeing and MMDs development;
- 2. Represent an output or outcome indicator;
- 3. Administrative data must be annually available for most districts; and
- 4. Help assess equity and accessibility, in service delivery.

At the early stages of the sector and indicator selection process, over 10 sectors and 60 indicators were considered. Due to the lack of or insufficient data, seven sectors 22 indicators were picked for the analysis. The sectors and their respective indicators that met the criteria for the 2021 District League Table are as follows:

Table 1: Sectors and indicators used for District League Table

Sector	Indicator	Source of the Data
	1. Gross access rate to kindergartens	
	2. Final Exam (BECE) Pass Rate	
	3. Net enrolment rates at KG	
Education	4. Net enrolment rates at Primary	EMIS Report 2020/21
	5. Net enrolment rates at JHS	
	6. Completion rate at primary	
	7. Completion rate at JHS	
	8. Proportion of mothers who made at least 4 ANC visits	
Health	9. Proportion of newborns/mothers receiving PNC within 48 hours of delivery	
пеанн	10. Proportion of children under 1 year fully immunised (Penta 3 as proxy)	
	11. Skilled attendant at delivery	
	12. Exclusive breastfeeding rate among infants 0-3 months	
	13. Percentage of girls (10-19 years) screened for anaemia during the month	DHIMS 2
	14. Vitamin A Coverage for children 6-59months	
Nutrition	15. Early initiation of breastfeeding Rate	
	16. Percentage of pregnant women anaemic at registration	
	17. Proportion of children 0-59 months who are underweight	
	18. Proportion of children 0-59 months who are stunted	
Water	19. Proportion of population with access to safe drinking water sources	
Sanitation	20. Proportion of population with access to improved sanitation services	MMDAs 2021 APR
Energy	21. Percentage of communities covered by electricity	
Governance	22. Proportion of Annual Action Plan implemented	

2. Methodology

This section describes the methodology that was used to calculate the scores for the 2021 DLT. The section provides a step-by-step overview of the process for constructing the 2021 DLT, which included data collection, dealing with missing values or data non-availability, data transformation, assessment of the fit, and aggregation.

2.1 Data Cleaning, Standardization and Indicator Selection

The report adapted the appropriate steps of Stern et al. (2018) and Kapoor et al. (2017)¹ to estimate scores for ranking Metropolises, Municipalities, and Districts (MMDs), based on the selected indicators.

For some indicators, the coverage was not 100 percent for all MMDs. Some MMDs did not report the required information. The unavailable information or data of such MMDs were imputed by using averages of selected similar MMDs within a region if at least 80 percent of the MMDs have data on the indicator. Average of MMDs categories for each region were used for the imputation.

The indicators for the DLT were measured in different units and are incomparable. Indicators with relatively fewer variations but measured on larger scales compared to other variables may appear to have much greater variation than it does. Hence, the importance of standardisation to facilitate comparison. Standardisation helps in solving the problem by making indicators unitless as it rescales them with a mean of zero and standard deviation of one.

$$X_{new} = \frac{X - \mu}{\sigma}$$

Where μ and σ are population mean and

population standard deviation, respectively. X and X_{new} denote an original indicator and its standardised values, respectively.

Some indicators were measured such that social and economic progress were indicated by reduction in values. For those indicators, the values were inverted to make sure that improvement was denoted by an increase. For example, percentage of children suffering from stunting were recomputed to become percentage of children not suffering from stunting so that improvement was seen through upward movement in the values of the indicator.

Indicators set within a sector were expected to capture the development concept in the best possible manner. Thus, the indicator selection process involved the inclusion of only the indicators that were conceptually linked to each other and effectively described the concept of the sector's development. Indicators that did not meet the criteria were excluded from the analysis. The assessment of multiple aspects of fit between indicators and the resultant scores were critical in producing the DLT Index for comparison and ranking. In this regard, a series of fitness tests were conducted in the calculation of the index. First, there was a need to understand the relationship between indicators and the concept of development in the sector. The exploratory factor analysis (EFA) was used to test the underlying factors among the set of selected indicators for each sector. This helped with identifying relevant indicators for a sector. Second, the Kaiser-Meyer-Olkin (KMO) measure of sampling adequacy (MSA) was used to evaluate the goodness of fit of the factor analysis. The MSA was a single value that was used to assess the adequacy of the inter-correlations of a set of variables. and each variable for an EFA. The KMO index ranges from 0 to 1, as a rule of thumb, KMO scores should be above 0.5 (Williams et al.,

See Stern et al., 2018 – for Social Progress Index: https://ndlink.org/wp-content/uploads/2018/09/2018-Social-Progress-Index-Methodology.pdf; Kapoor et al., 2017 – for Social Progress Index: States of India: https://socialprogress.in/wp-content/uploads/2017/10/SPI_2017_Methodology.pdf

2010). The indicators that were statistically incompatible were removed at the end of the EFA process.

2.2 Calculation of Sectoral Index Scores for Each District

The DLT index used the Principal Component Analysis (PCA) for calculating the weights of indicators within a sector. Scoring coefficients were used as weight of the indicators in the construction of the sectoral score. Thus, instead of using equal weight for each indicator, factor analysis used the correlation among indicators and between the unobserved factors to generate weight for each indicator. The sectoral sum values were calculated by summing the weighted values using the following formula:

$$Sector_sum_j = \sum weight_{ij} * indicator_{ij}$$

where i is for each indicator, and j is for each district.

The computed sums in each sector was then transformed into values ranging from a scale of 0 to 100, for ease of comparison across MMDs. These rescaled sectoral scores were calculated by dividing the difference between sectoral sum score for each MMDs and the lowest sum score among MMDs, with the difference between the highest

and lowest sum scores. The formula below was used for the transformation:

$$Sector\ transformed_{j} = \frac{Sector\ sum_{j} - Worst\ Value}{Best\ Value - Worst\ Value}\ X\ 100$$

where Best Value represents the highest sectoral sum score and Worst Value represents the lowest sectoral sum score among districts.

2.3 Derivation of DLT Index Score for Each District

The seven sectors—education, health, nutrition, water, sanitation, energy and governance—that were used to compute the overall DLT index for each Metropolis, Municipality and District (MMD), equally reflect important aspects of the development progress. Therefore, while calculating the index, no priority was given to any sector. Equal weights were assigned to each of them to highlight their role in development. The DLT Index Score for each MMD was derived by averaging sectoral transformed scores of the district.

$$DLT_j = 1/7 \sum_{i} Sector_transformed_j$$

where DLT_j is the DLT index for each MMDs

3. Sector Analysis

The results of the 2021 DLT are presented in the following sectoral analysis, maps and tables with scores and ranking distributions among Metropolis, Municipalities, and Districts (MMDs). The sectors covered are: education; health; nutrition; water; sanitation; governance, and energy. Factor scores for sectors with more than one indicator or standardised scores in the case of one indicator are reported. The computed factor scores of all MMDs in Ghana are used to compute groups of MMDs in five categories based on percentage scores. Specifically, MMDs were grouped into 0-20 percent, 21-40 percent, 41-60 percent, 61-80 percent and 81-100 percent. Each map shows the distribution of MMDs rankings according to these scores. The top and least performing MMDs are presented and analysed with tables. The entire scores and rankings of all the MMDs in all the seven sectors are reported in Annex I of this report.

3.1 Education

Indicators used to measure the progress in the education sector include gross access rate to kindergartens; final exam pass rate at BECE; net enrolment rates at KG, primary and JHS; and completion rates at primary and JHS.

3.1.1 District Analysis

Table 2 presents the top 10 MMDs in education. Seven out of the top 10 are municipalities. None of the six metropolises appeared in the top 10. The top 10 MMDs in the educational sector are concentrated in three regions—Greater Accra, Central and Ashanti. Five out of the 10 top MMDs are in the Greater Accra Region, with Ashanti and Central regions accounting for three and two MMDs in the top 10. Ga West Municipality maintained its 2020 position as the best performing MMD in the education sector.

Table 2: Top 10 MMDs in Education Sector

Name	Region	Description	Score	Ranking				
Ga West Municipality	Greater Accra	Municipal	90.16	1				
Awutu Senya East Municipality	Central	Municipal	86.53	2				
Kpone-Katamanso Municipality	Greater Accra	Municipal	84.64	3				
Ablekuma West Municipality	Greater Accra	Municipal	81.28	4				
Adentan Municipality	Greater Accra	Municipal	78.98	5				
Gomoa East District	Central	District	71.24	6				
Atwima Kwanwoma District	Ashanti	District	63.01	7				
Kwabre East Municipality	Ashanti	Municipal	59.16	8				
Atwima Nwabiagya North District	Ashanti	District	59.00	9				
Ga Central Municipality	Greater Accra	Municipal	53.74	10				


Table 3 presents the 10 lowest ranked MMDs in education. The lowest ranked is Ayawaso North Municipality in the Greater Accra Region—located in the centre of the capital city, Accra. Ayawaso North Municipality was also the lowest ranked MMD in education in 2020, an indication that there are important structural and persistent problems that are

needed to be diagnosed through research and uprooted with specific policies targeted to the people in the municipality. The net enrolment ratios for both primary and JHS for Ayawaso North Municipality were as low as 47.4 percent and 23.7 percent, compared to the country's average of 105.8 percent and 51.3 percent, respectively. Also, the

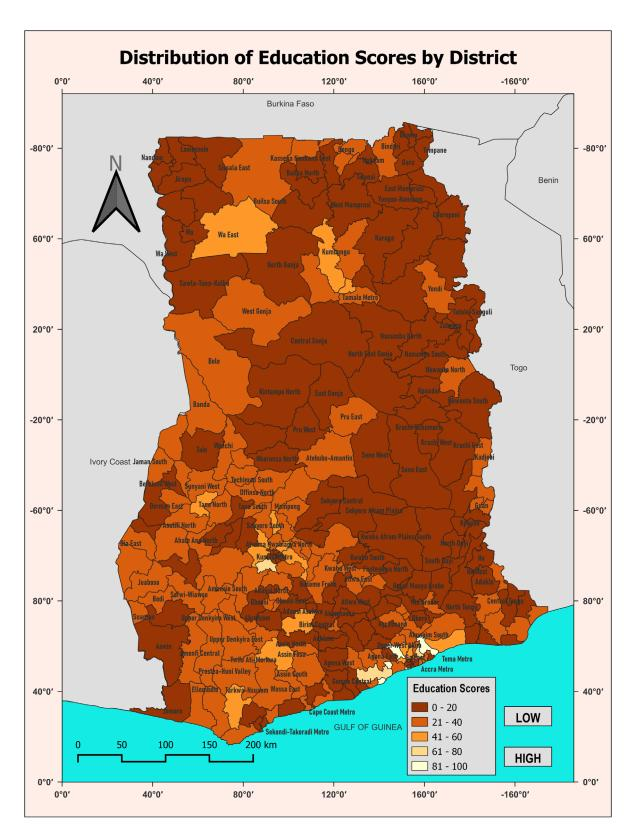
completion rates for primary and JHS in the municipality were 31.7 percent and 26.1 percent, compared to the average of 115.9 percent and 86.4 percent in the country.

Table 3: 10 Least Scoring MMDs in Education Sector

Name	Region	Description	Score	Ranking
Jirapa Municipality	Upper West	Municipal	7.69	252
Sawla-Tuna-Kalba District	Savannah	District	7.49	253
Hohoe Municipality	Volta	Municipal	7.29	254
Ablekuma Central Municipality	Greater Accra	Municipal	7.24	255
Korle-Klottey Municipality	Greater Accra	Municipal	7.09	256
Kwadaso Municipality	Ashanti	Municipal	6.72	257
Akrofuom District	Ashanti	District	5.47	258
Kwahu Afram Plains South District	Eastern	District	4.82	259
Kwahu Afram Plains North District	Eastern	District	4.00	260
Ayawaso North Municipality	Greater Accra	Municipal	3.52	261



Map 1 also indicates that 4 MMDs obtained scores greater than 80 percent and these MMDs are concentrated in the Greater Accra Region. However, most of the MMDs among the low scores of less than 20 percent are in the Savannah, Upper East, Bono East, and Volta regions.

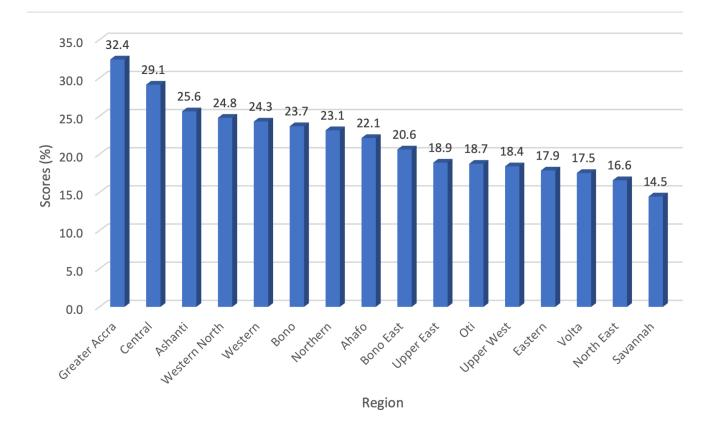


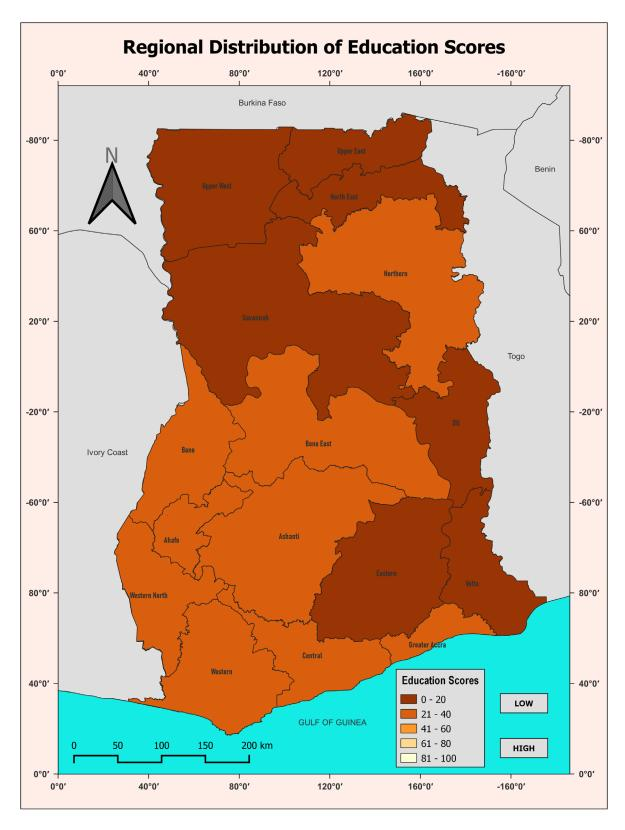
Map 1: Distribution of Education Scores by District

3.1.2 Regional Analysis

As shown in Figure 1 and Map 2, the top ranked regions in the education sector were Greater Accra, Central, Ashanti and Western North, with the lowest ranked regions being Savannah, North East, Volta and Eastern. The Savannah Region maintained its 2020 position, as the least ranked region, with a further drop in index performance (from 15.5% in 2020 to 14.5% in 2021). Figure 1 and Map 2 also indicate that regional scores were very low as no region scored greater than 40 percent.

Figure 1: Education Performance by Region





Map 2: Regional Distribution of Education Scores

3.2 Health

The following indicators were used to measure the performance of all MMDs in the health sector:

- Proportion of mothers who made at least four ANC visits
- Proportion of newborns/mothers receiving PNC within 48 hours of delivery
- Proportion of children under one year fully immunised (Penta 3 as proxy)
- · Skilled attendant at delivery

3.2.1 District Analysis

Table 4 presents the top 10 ranked MMDs in the health sector. The top 10 ranked MMDs in the health sector are spread across six out of the 16 regions. Four out of the top 10 MMDs are located in the Greater Accra Region. Three out of the 10 were districts, five were municipalities and two were metropolises. Ahafo and North East, newly created regions, had a district each in the top ten. Ayawaso North Municipality, which ranked lowest in education performance, is among the top 10 high performing MMDs in healthcare. All top 10 MMDs in 2020 were missing from the top 10 of 2021, raising major concerns about reasons for the drop. Further analysis is required to identify the causal factors for the drop, especially given that similar indicators were assessed in 2021.

Table 4: Top 10 MMDs in the Health Sector

Name	Region	Description	Score	Ranking
Asutifi South District	Ahafo	District	100.00	1
Ayawaso East District	Greater Accra	District	100.00	1
Ayawaso North Municipality	Greater Accra	Municipal	100.00	1
Birim Central Municipality	Eastern	Municipal	100.00	1
Chereponi District	North East	District	100.00	1
Korle-Klottey Municipality	Greater Accra	Municipal	100.00	1
Tema Metropolis	Greater Accra	Metropolitan	100.00	1
Kumasi Metropolis	Ashanti	Metropolitan	99.73	8
Obuasi East District	Ashanti	District	98.78	9
Bawku Municipality	Upper East	Municipal	98.46	10

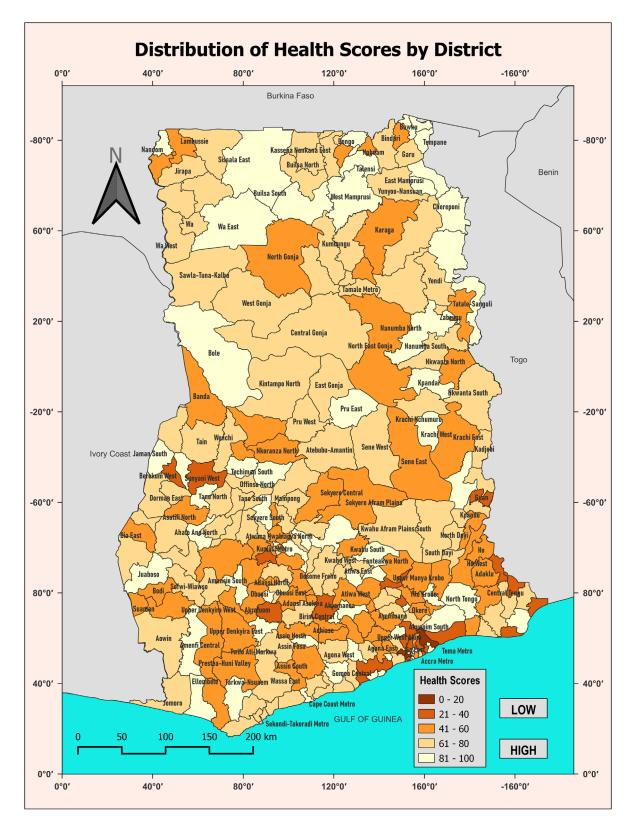
The least-ranked MMDs in the health sector are presented in Table 5. Seven out of the 10 MMDs are municipalities, with the remaining three with the status of district. Seven out of the least 10 are in the Greater Accra Region. The least-ranked MMDs in the health sector is Ga Central Municipality, also located in Greater Accra Region. The municipality, for instance,

recorded skilled delivery attendance of 10.1 percent, compared to the average of 66.1 percent for the country. No MMDs in the five northern regions was among the least 10 ranked MMDs in the health sector. The large number of MMDs in the Greater Accra Region in both the top 10 and the last 10 is an indication of inequality in access to healthcare across the region.

Table 5: 10 MMDs with the Least Scores in the Health Sector

Name	Region	Description	Score	Ranking
Ningo-Prampram District	Greater Accra	District	28.52	252
Adentan Municipality	Greater Accra	Municipal	27.38	253
Akuapim South Municipality	Eastern	Municipal	27.00	254
Ablekuma Central Municipality	Greater Accra	Municipal	24.60	255
Akrofuom District	Ashanti	District	22.71	256
Ablekuma West Municipality	Greater Accra	Municipal	22.02	257
Guan District	Oti	District	20.68	258
Ablekuma North Municipality	Greater Accra	Municipal	20.46	259
Kpone-Katamanso Municipality	Greater Accra	Municipal	19.23	260
Ga Central Municipality	Greater Accra	Municipal	7.47	261

Map 3 indicates that Greater Accra and Ashanti regions have the highest number of MMDs that recorded scores of more than 80 percent. The majority (74.1%) of the low ranked MMDs that scored below 40 percent are in the Greater Accra, Eastern and Volta regions.

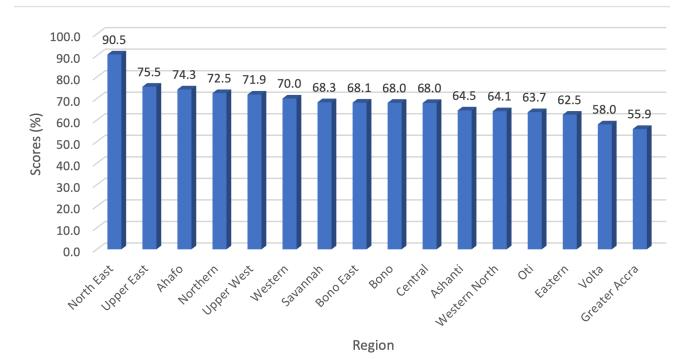


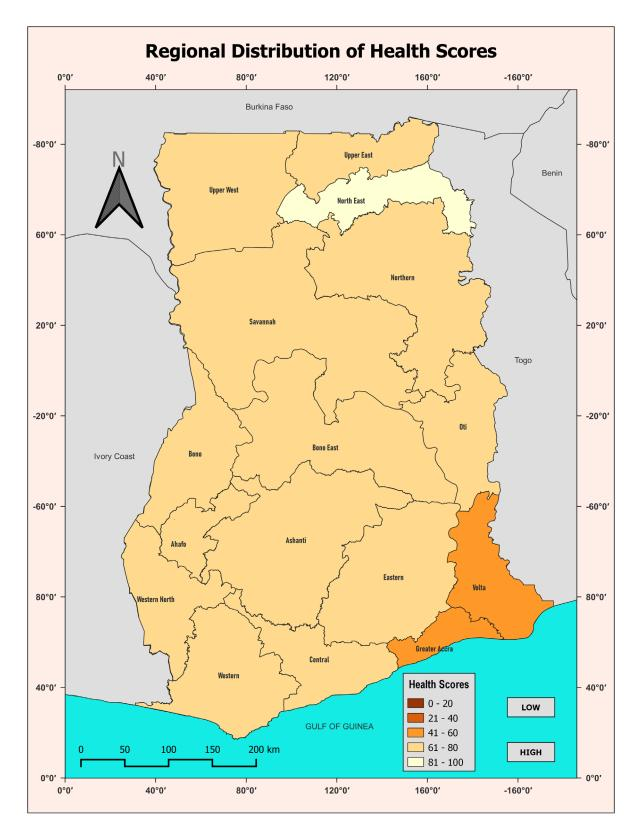
Map 3: Distribution of Health Scores by District

3.2.2 Regional Analysis

Figure 2 and Map 4 indicate that the highest ranked regions are North East, Upper East, Ahafo, Northern and Upper West, suggesting that citizens located in these regions are benefiting from antenatal care, immunisation and services being delivered by healthcare professionals. The least ranked regions in health include Greater Accra, Volta, Eastern, Oti and Western North. The North East Region improved its 2020 position from 2nd to 1st in 2021.

Figure 2: Health Performance by Region





Map 4: Regional Distribution of Health Scores

3.3 Nutrition

Meeting the nutritional needs for children is an important measure of progress of wellbeing or development. The following indicators were used to compute an index to measure the performance in the nutrition sector:

- 1. Exclusive breastfeeding rate among infants 0-3 months
- 2. Percentage of girls (10-19 years) screened for anemia during the month
- 3. Vitamin A coverage for children 6-59 months
- 4. Early initiation of breastfeeding rate
- 5. Percentage of pregnant women anemic at registration
- 6. Proportion of children 0-59 months who are underweight
- 7. Proportion of children 0-59 months who are stunted

The last three indicators—percentage of pregnant women anaemic at registration, proportion of children 0-59 months who are underweight, and proportion of children 0-59 months who are stunted—were inverted to the following descriptions: percentage of pregnant women NOT anaemic at registration, proportion of children 0-59 months who are NOT underweight, and proportion of children 0-59 months NOT stunted.

3.3.1 District Analysis

Table 6 presents the top 10 ranked MMDs in the nutrition sector. The top 10 MMDs in the nutrition sector performance are spread across eight regions. Five out of the top 10 in the nutrition sector are in the district category, with the remaining from municipalities. Okere District in the Eastern Region is the top-ranked MMD in this sector. There were districts from two newly created regions in the top 10.

Table 6: Top 10 MMDs in the Nutrition Sector

Name	Region	Description	Score	District Ranking
Okere District	Eastern	District	100.00	1
Techiman North District	Bono East	District	98.94	2
Effia-Kwesimintsim Municipality	Western	Municipal	98.91	3
Sissala East Municipality	Upper West	Municipal	98.77	4
Ekumfi District	Central	District	98.10	5
Atiwa West District	Eastern	District	98.09	6
Wassa Amenfi West Municipality	Western	Municipal	97.95	7
Biakoye Nkonya District	Oti	District	97.89	8
Nanumba North Municipality	Northern	Municipal	97.83	9
Jaman South Municipality	Bono	Municipal	97.81	10

Table 7 presents results of sector scores and ranking of the least performing MMDs in the nutrition sector. Kassena Nankana Municipality in the Upper East Region, is the lowest ranked MMD in the nutrition sector. Ashanti Region had the most MMDs in the least ten, followed by Greater Accra and Upper East regions.

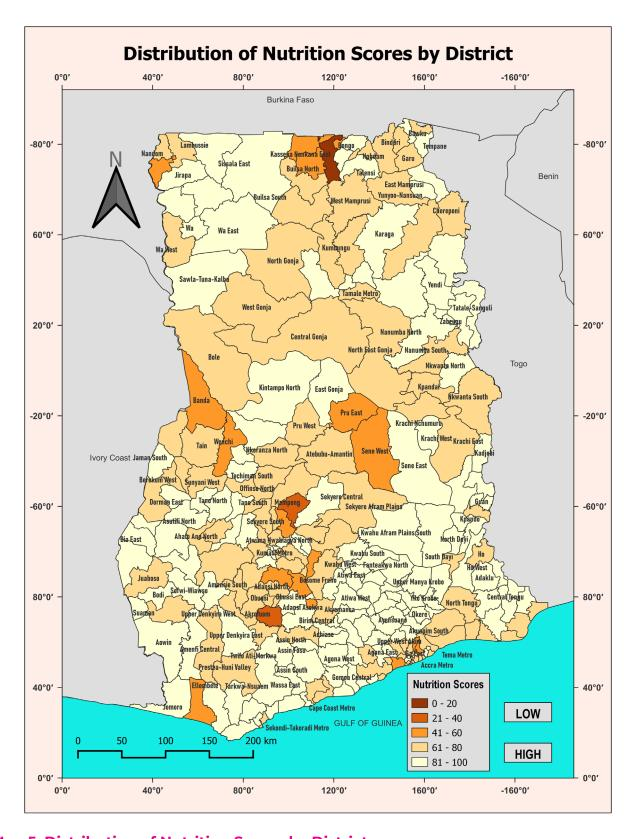
Table 7: Lowest Scoring 10 MMDs in the Nutrition Sector

Name	Region	Description	Score	District Ranking
Lawra Municipality	Upper West	Municipal	53.92	252
La Nkwantanang-Madina Municipality	Greater Accra	Municipal	53.07	253
Kassena Nankana West District	Upper East	District	52.90	254
Accra Metropolis	Greater Accra	Metropolitan	51.98	255
Sene West District	Bono East	District	51.71	256

2021 DLT

Name	Region	Description	Score	District Ranking
Banda District	Bono	District	47.94	257
Asante Akim Central Municipality	Ashanti	Municipal	44.07	258
Akrofuom District	Ashanti	District	29.55	259
Mampong Municipality	Ashanti	Municipal	22.36	260
Kassena Nankana Municipality	Upper East	Municipal	7.82	261

Map 5 shows that MMDs ranked among the top 20 percent were distributed across the country. All municipalities and districts (MDs) with the exception of Akyemansa District in the Eastern Region were in the top 20 percent. This provides an indication that there could be some innovative strategies been implemented, which can be learned from by all other regions. Upper East Region was the only region with MMDs in the least 20 percent.

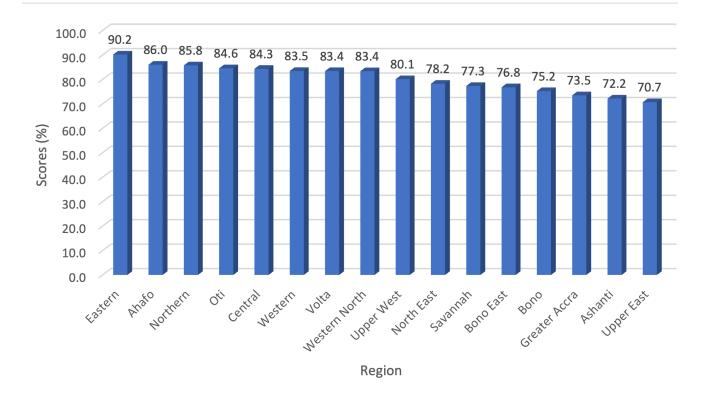


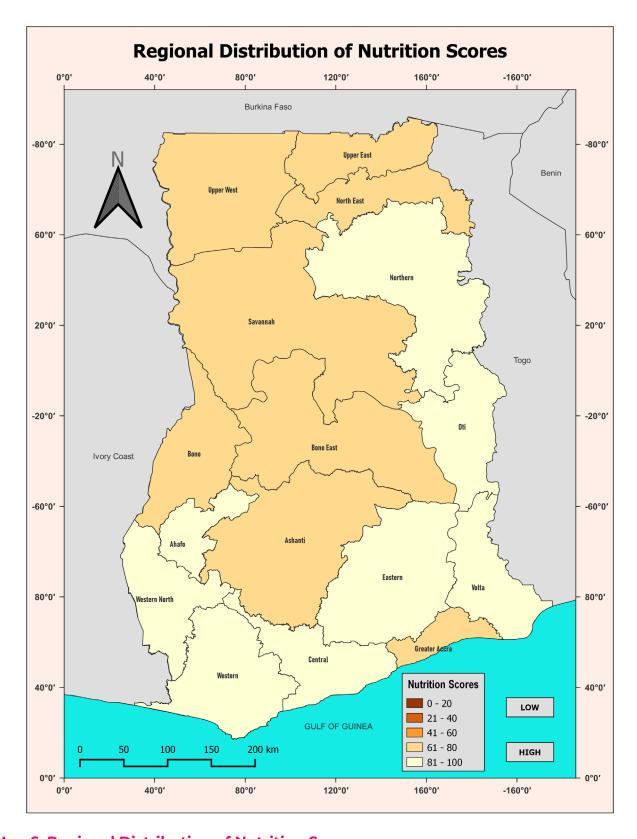
Map 5: Distribution of Nutrition Scores by District

3.3.2 Regional Analysis

Figure 3 and Map 6 present regional analysis of MMDs performance in the nutrition sector. The figure shows that nine out of 16 regions recorded scores higher than 80 percent. The least ranked region is Upper East.

Figure 3: Nutrition Performance by Region





Map 6: Regional Distribution of Nutrition Scores

3.4 Water

Provision and availability of clean water for household consumption is an important measure of progress of wellbeing or development. The developments in access to water is measured in this report using the proportion of population with access to safe drinking water sources.

3.4.1 District Analysis

Table 8 presents the top 12 ranked MMDs in the water sector. All the top 12 MMDs have 100 percent access to safe drinking water sources. Nine out of the top 12 ranked MMDs in water provisions are in the Greater Accra Region, with the remaining in the Central (2) and Ashanti (1) regions. All the top 12 ranked MMDs in the water sector are municipalities and Metropolises, which are predominantly urban in nature.

Table 8: Top 12 MMDs in the Water Sector

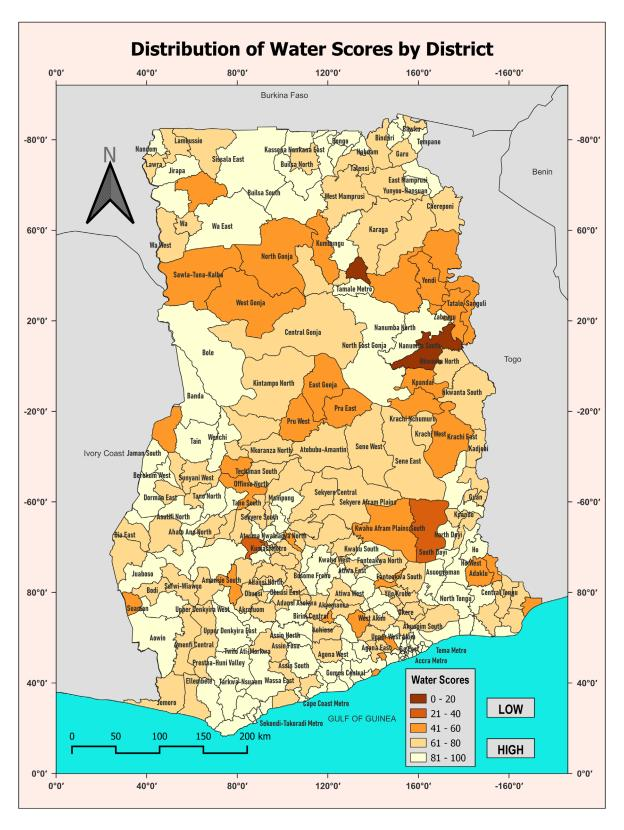
Name	Region	Description	Score	Ranking
Ablekuma North Municipality	Greater Accra	Municipal	100.00	1
Ablekuma West Municipality	Greater Accra	Municipal	100.00	1
Accra Metropolis	Greater Accra	Metropolitan	100.00	1
Ayawaso Central Municipality	Greater Accra	Municipal	100.00	1
Cape Coast Metropolis	Central	Metropolitan	100.00	1
Effutu Municipality	Central	Municipal	100.00	1
Ga North Municipality	Greater Accra	Municipal	100.00	1
Korle-Klottey Municipality	Greater Accra	Municipal	100.00	1
Kpone-Katamanso Municipality	Greater Accra	Municipal	100.00	1
Krowor Municipality	Greater Accra	Municipal	100.00	1
La Dade-Kotopon Municipality	Greater Accra	Municipal	100.00	1
Mampong Municipality	Ashanti	Municipal	100.00	1

Table 9 presents results of the sector scores and rankings of the least performing MMDs. Nine out of the 10 least ranked are districts, with seven located in the Northern Region. Suame Municipality in the centre of Kumasi is the only municipality in the last 10 with only 28 percent of the population having access to safe drinking water sources. Nanton District, in the Northern Region, is the lowest ranked MMD in the water sector with only 1.11 percent of inhabitants having access to safe drinking water sources.

Table 9: Lowest Scoring 10 MMDs in the Water Sector

Name	Region	Description	Score	Ranking
Tatale-Sanguli District	Northern	District	41.22	252
Saboba District	Northern	District	41.22	252
Kumbungu District	Northern	District	41.22	252
Zabzugu District	Northern	District	41.22	252
Mion District	Northern	District	41.22	252
Kwahu Afram Plains North District	Eastern	District	40.00	257
Atwima Nwabiagya North District	Ashanti	District	40.00	257
Suame Municipality	Ashanti	Municipal	28.00	259
Nanumba South District	Northern	District	5.00	260
Nanton District	Northern	District	1.11	261

Map 7 presents interval scores of water provision for all MMDs in Ghana. The Map indicates that 122 MMDs spread around the country performed well with access greater than 80 percent. Only two districts – Nanumba South and Nanton, both located in the Northern Region recorded very low access to water of less than 20 percent.

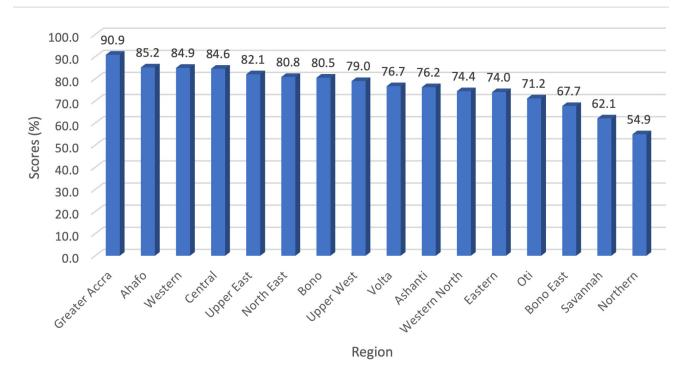


Map 7: Distribution of Water Scores by District

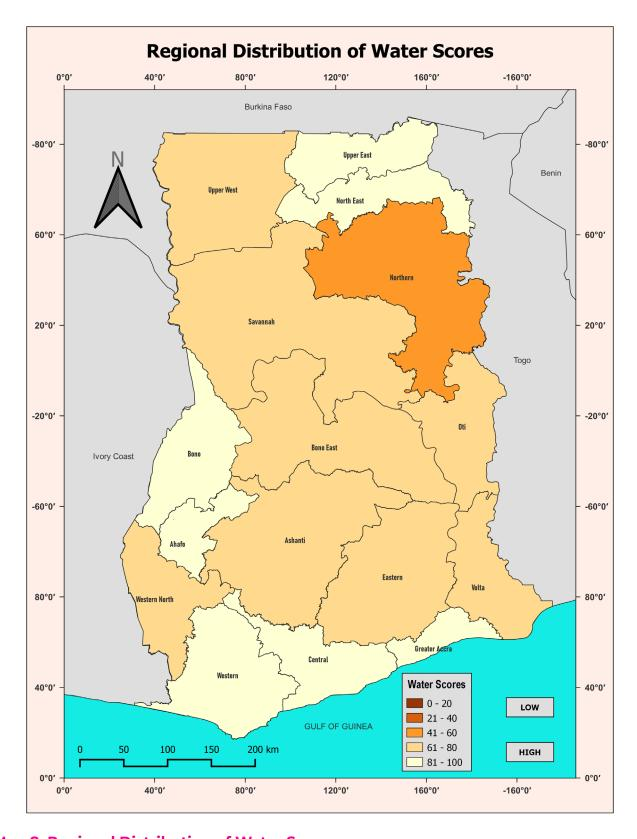
3.4.2 Regional Analysis

Figure 4 and Map 8 present regional analysis of MMDs performance in the water sector. The Figure and the Map show that Greater Accra, Ahafo, Western, Central, Upper East, North East and Bono regions had scores greater than 80 percent. On the other hand, the least ranked regions were Northern and Savannah with scores of 54.9 percent and 62.1 percent, respectively.

Figure 4: Water Performance by Region







Map 8: Regional Distribution of Water Scores

3.5 Sanitation

Provision of adequate sanitation is an important measure of quality of life as it reduces vulnerability to diseases. The key indicator used to measure performance in the sanitation sector is the proportion of population with access to improved sanitation services.

3.5.1 District Analysis

Table 10 presents the top 12 ranked MMDs in the sanitation sector. The top 12 MMDs in the sanitation sector are spread across many regions in Ghana, with concentration in the Greater Accra Region. This is an indication that specific policies to tackle the menace may have been employed by these MMDs. Nine out of the top 12 ranked MMDs in the sanitation sector are Municipalities and Metropolises. Krowor and Adentan Municipalities in the Greater Accra Region are the top ranked in this sector with 100 percent access to improved sanitation services.

Table 10: Top 12 MMDs in the Sanitation Sector

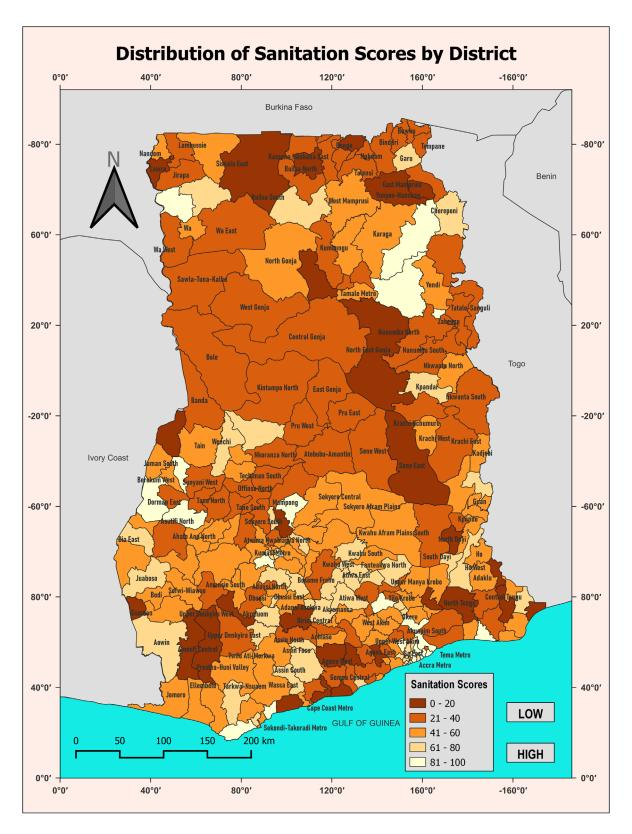
Name	Region	Description	Score	Ranking
Krowor Municipality	Greater Accra	Municipal	100.00	1
Adentan Municipality	Greater Accra	Municipal	100.00	1
Akuapim North Municipality	Eastern	Municipal	98.00	3
Berekum East Municipality	Bono	Municipal	97.50	4
Atwima Kwanwoma District	Ashanti	District	95.00	5
Asutifi North District	Ahafo	District	94.35	6
Tema Metropolis	Greater Accra	Metropolitan	94.00	7
Oforikrom Municipality	Ashanti	Municipal	94.00	7
Tema West Municipality	Greater Accra	Municipal	92.00	9
Accra Metropolis	Greater Accra	Metropolitan	90.00	10
La Dade-Kotopon Municipality	Greater Accra	Municipal	90.00	10
Ada East District	Greater Accra	District	90.00	10

Table 11 presents results of sanitation sector scores and ranking of the least performing MMDs. Eight out of the least 10 are districts, which are usually rural. There were only two municipalities (East Mamprusi and Mfantsiman) in the least 10. Sekyere South in the Ashanti Region is the lowest ranked MMD in the sanitation sector.

Table 11: Lowest Scoring 10 MMDs in the Sanitation Sector

District	Region	Description	Score	Ranking
Lower Manya Krobo District	Eastern	District	12.500	252
East Mamprusi Municipality	North East	Municipal	12.500	252
Mfantsiman Municipality	Central	Municipal	12.000	254
North Dayi District	Volta	District	11.900	255
Adansi South District	Ashanti	District	11.495	256
Asikuma-Odoben-Brakwa District	Central	District	11.000	257
North Gonja District	Savannah	District	10.940	258
Amenfi Central District	Western	District	9.700	259
Builsa North District	Upper East	District	8.500	260
Sekyere South District	Ashanti	District	6.646	261

Map 9 also indicates that the MMDs with low access to sanitation of less than 20 percent are spread across many regions, with some level of concentration in Central and Volta regions.

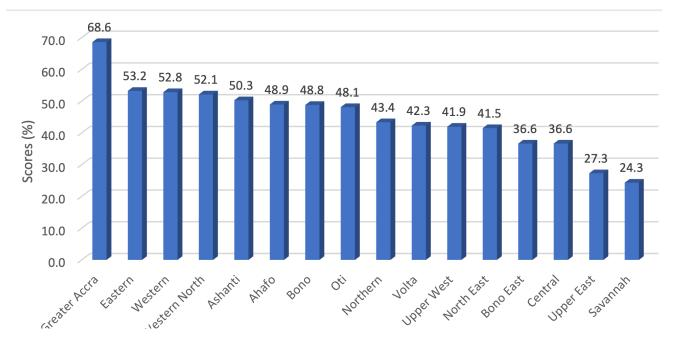


Map 9: Distribution of Sanitation Scores by District

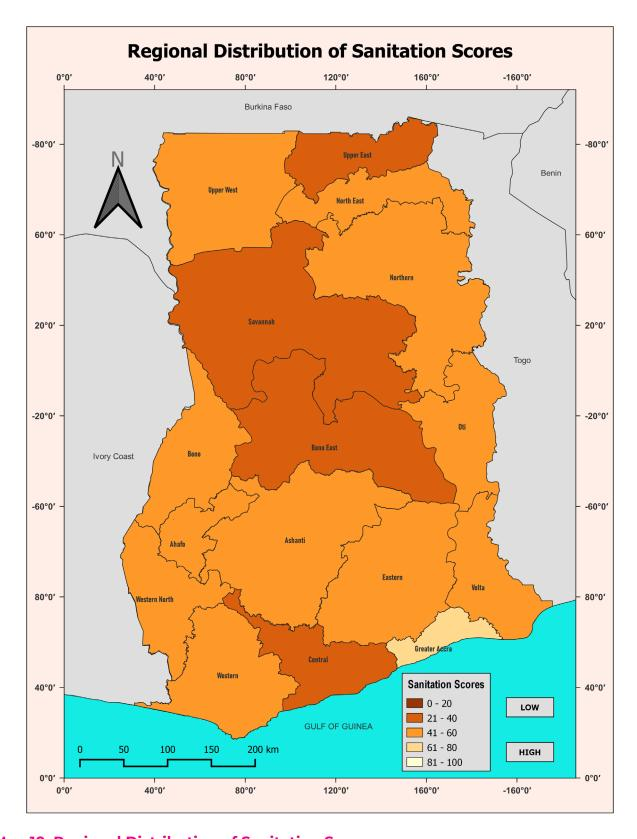
3.5.2 Regional Analysis

Figure 5 and Map 10 present regional analysis of MMDs performance in the sanitation sector. The Figure and the Map show that Greater Accra, Eastern, Western, Western North and Ashanti regions had scores above 50 percent. On the other hand, Savannah and Upper East had scores below 30 percent.

Figure 5: Sanitation Performance by Region







Map 10: Regional Distribution of Sanitation Scores

3.6 Energy

The percentage of communities in the MMDs covered by electricity was the indicator used to measure performance of the sector.

3.6.1 District Analysis

Table 12 presents results for the top 30 MMDs in the energy sector—access to

electricity. The table indicates that access to electricity has been concentrated in the nation's capital (Greater Accra Region). 16 out of the top 30 MMDs in the energy sector is in Greater Accra Region. In addition, 28 out of the top 30 MMDs are municipalities and metropolises, making electricity access a privilege of urban dwellers. All the top 30 MMDs have 100 percent access to electricity.

Table 12: Top 30 MMDs in the Energy Sector

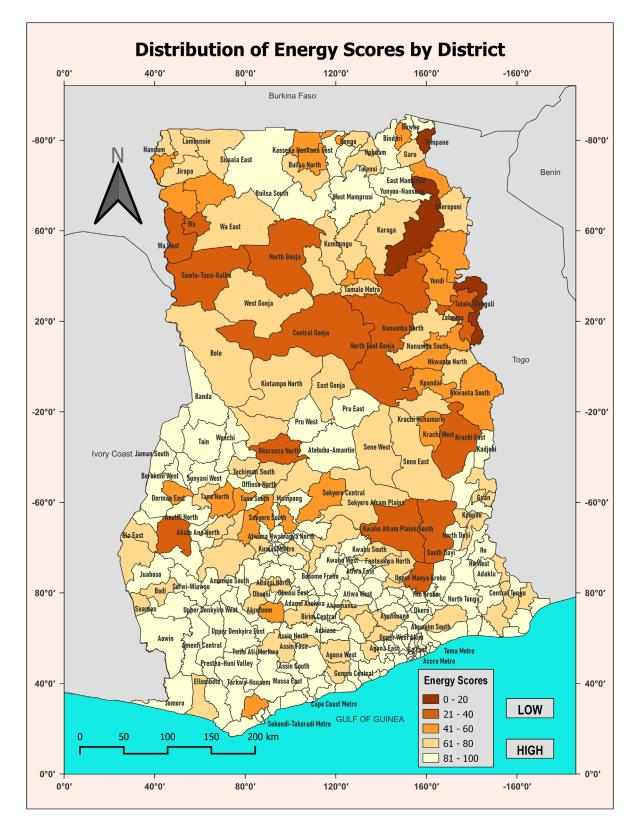
Name	Region	Description	Score	Ranking
Abuakwa North Municipality	Eastern	Municipal	100.00	1
Ablekuma North Municipality	Greater Accra	Municipal	100.00	1
Korle-Klottey Municipality	Greater Accra	Municipal	100.00	1
Ayawaso North Municipality	Greater Accra	Municipal	100.00	1
Komenda-Edina-Eguafo- Abirem Municipality	Central	Municipal	100.00	1
Kumasi Metropolis	Ashanti	Metropolitan	100.00	1
Ashaiman Municipality	Greater Accra	Municipal	100.00	1
Kwadaso Municipality	Ashanti	Municipal	100.00	1
Ekumfi District	Central	District	100.00	1
Ayawaso Central Municipality	Greater Accra	Municipal	100.00	1
Okaikwei North Municipality	Greater Accra	Municipal	100.00	1
Accra Metropolis	Greater Accra	Metropolitan	100.00	1
Effutu Municipality	Central	Municipal	100.00	1
Tarkwa-Nsuaem Municipality	Western	Municipal	100.00	1
Krowor Municipality	Greater Accra	Municipal	100.00	1
Ablekuma Central Municipality	Greater Accra	Municipal	100.00	1
Wassa Amenfi West Municipality	Western	Municipal	100.00	1
Kpone-Katamanso Municipality	Greater Accra	Municipal	100.00	1
La Dade-Kotopon Municipality	Greater Accra	Municipal	100.00	1
Effia-Kwesimintsim Municipality	Western	Municipal	100.00	1
Tema West Municipality	Greater Accra	Municipal	100.00	1
Asokwa Municipality	Ashanti	Municipal	100.00	1
Ayawaso East District	Greater Accra	District	100.00	1
Ga North Municipality	Greater Accra	Municipal	100.00	1
Ho Municipality	Volta	Municipal	100.00	1
Old Tafo Municipality	Ashanti	Municipal	100.00	1
Ablekuma West Municipality	Greater Accra	Municipal	100.00	1
Ga East Municipality	Greater Accra	Municipal	100.00	1
Cape Coast Metropolis	Central	Metropolitan	100.00	1
Wassa Amenfi East Municipality	Western	Municipal	100.00	1

Table 13 presents the least scoring eleven MMDs in the energy sector. With exception of Upper Manya Krobo District and Kwahu Afram Plains North District; and Nkoranza North District in the Eastern and Bono East regions respectively, all the other eight districts and municipalities among the least 11 are in the five regions in the northern part of the country. Also, with exception of the Gushiegu Municipality, all the other 10 in the least ranked are districts.

Table 13: Lowest Scoring 11 MMDs in the Energy Sector

Name	Region	Description	Score	Ranking
Mion District	Northern	District	35.00	251
Kwahu Afram Plains North District	Eastern	District	35.00	251
Upper Manya Krobo District	Eastern	District	31.30	253
Wa East District	Upper West	District	28.50	254
Nkoranza North District	Bono East	District	25.25	255
North Gonja District	Savannah	District	23.10	256
North-East Gonja District	Savannah	District	22.00	257
Gushiegu Municipality	Northern	Municipal	13.92	258
Tatale-Sanguli District	Northern	District	11.70	259
Tempane District	Upper East	District	10.00	260
Yunyoo-Nansuan District	North East	District	5.00	261

Map 11 indicates that there is a sharp inequality in the access to electricity between the southern and northern parts of Ghana. Many MMDs in the southern part of Ghana recorded access to electricity of more than 80 percent. On the contrary, only few MMDs in the northern part of Ghana have access to electricity of more than 80 percent. It is important to note that only four MMDs located in the Northern, Upper East and North East regions had access to electricity of less than 20 percent.

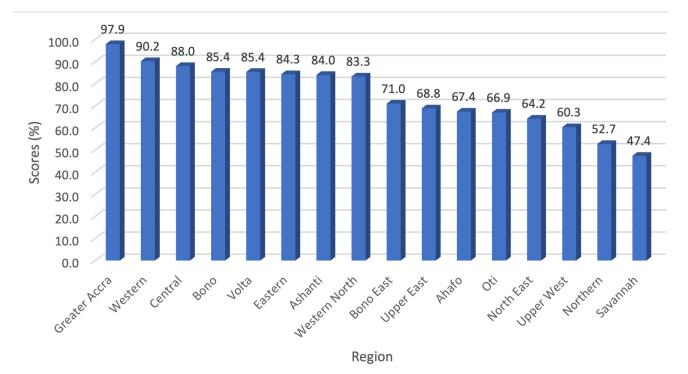


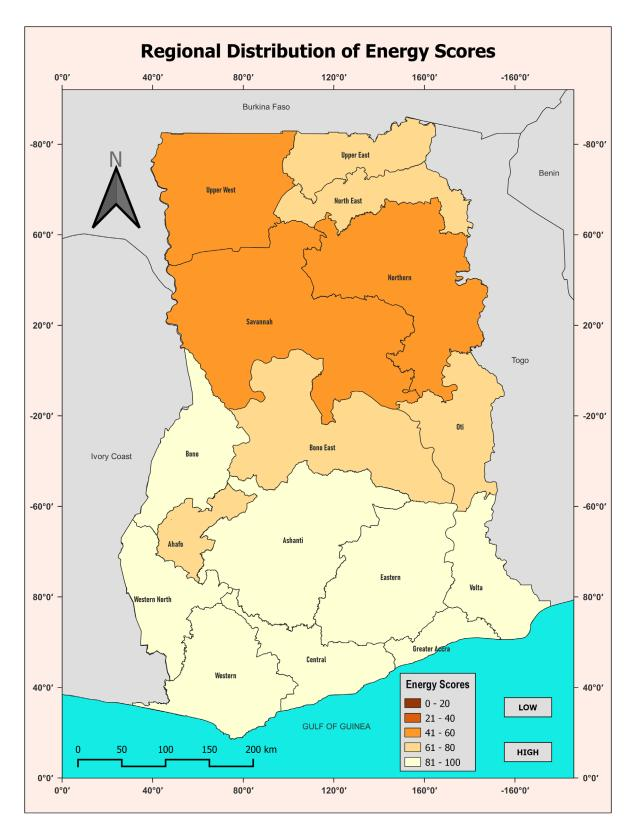
Map 11: Distribution of Energy Scores by District

3.6.2 Regional Analysis

Figure 6 and Map 12 present regional rankings in the energy sector population access to electricity. The Figure indicates that over 97.9 percent of inhabitants in the Greater Accra Region have access to electricity. The Map and the Figure also show that Greater Accra, Western, Central, Bono, Volta, Eastern, Ashanti and Western North regions have electricity access coverage of more than 80 percent. On the other hand, Savannah, Northern, Upper West and North East regions form the bloc of 'energy poverty', being the lowly ranked regions in respect of access to electricity. Only 47.4 percent of the population in Savannah Region have access to electricity compared with 97.9 percent in Greater Accra, an indication of unequal distribution of electricity across regions.

Figure 6: Energy Performance by Region





Map 12: Regional Distribution of Energy Scores

3.7 Governance

Governance sector is measured with one indicator, which is the implementation of the annual action plans of districts. Since only one indicator is used in this sector, raw scores are used for ranking and analysis. The analyses are presented for both district and regional levels.

3.7.1 District Analysis

Table 14 presents the top-ranked 10 MMDs in terms of the implementation of the

annual action plan. These comprise of five municipalities and five districts—across six regions in the country. The top-ranked are Suaman District, Afigya-Kwabre North District, Berekum East Municipality and Karaga District, with 100 percent. With the exception of Afigya-Kwabre North District that remained in the top 10, all others in the top 10 ranked position in 2020, dropped in 2021. Further assessment of the factors leading to Afigya-Kwabre North District maintaining its position might provide useful lessons for other MMDs.

Table 14: Top 10 MMDs in the Governance Sector

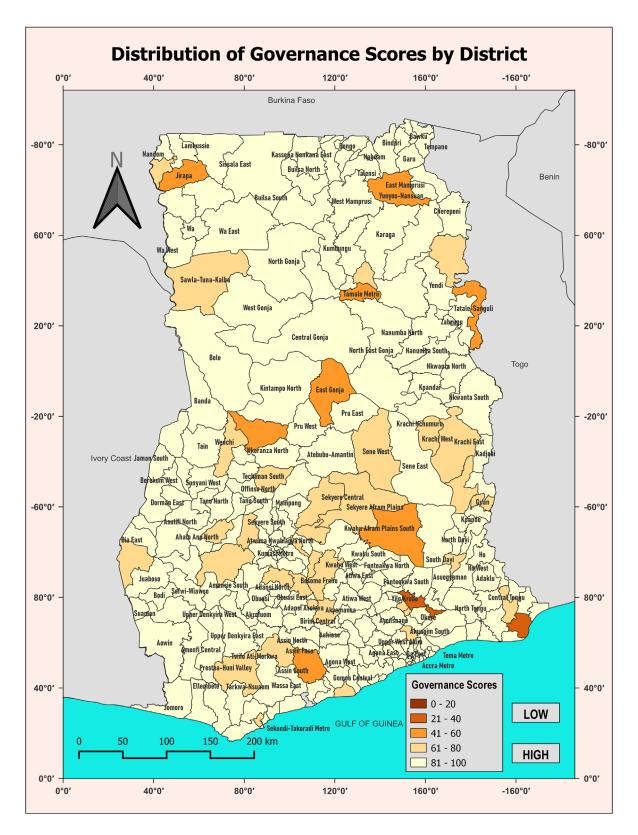
Name	Region	Description	Score	Ranking
Suaman District	Western North	District	100.00	1
Afigya-Kwabre North District	Ashanti	District	100.00	1
Berekum East Municipality	Bono	Municipal	100.00	1
Karaga District	Northern	District	100.00	1
Nkwanta North District	Oti	District	99.50	5
Sunyani Municipality	Bono	Municipal	98.90	6
Akrofuom District	Ashanti	District	98.90	6
Ashaiman Municipality	Greater Accra	Municipal	98.80	8
Tema West Municipality	Greater Accra	Municipal	98.60	9
La Nkwantanang-Madina Municipality	Greater Accra	Municipal	98.50	10

Table 15 presents the least-ranked MMDs in the governance sector. The least 10 MMDs include four districts, five municipalities and one metropolis. Keta Municipality had the lowest score (22.9%) in the implementation of their annual action plan. East Gonja Municipality remained in the least 10 as was in the 2020 ranking, with the index dropping from 65.0 percent in 2020 to 59.0 percent in 2021.

Table 15: Lowest Scoring 10 MMDs in the Governance Sector

Name	Region	Description	Score	Ranking
Assin South District	Central	District	60.00	252
Tamale Metropolis	Northern	Metropolitan	60.00	252
East Gonja Municipality	Savannah	Municipal	59.00	254
East Mamprusi Municipality	North East	Municipal	57.50	255
Kwahu Afram Plains South District	Eastern	District	54.40	256
Jirapa Municipality	Upper West	Municipal	51.70	257
Tatale-Sanguli District	Northern	District	47.70	258
Kintampo South District	Bono East	District	43.00	259
Yilo Krobo Municipality	Eastern	Municipal	29.10	260
Keta Municipality	Volta	Municipal	22.90	261

Map 13 also indicates that most MMDs implement their action plans, as most of the districts recorded more than 80 percent in the implementation of their annual action plans.

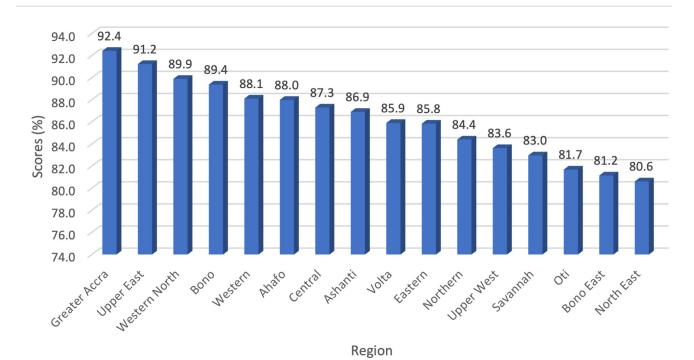


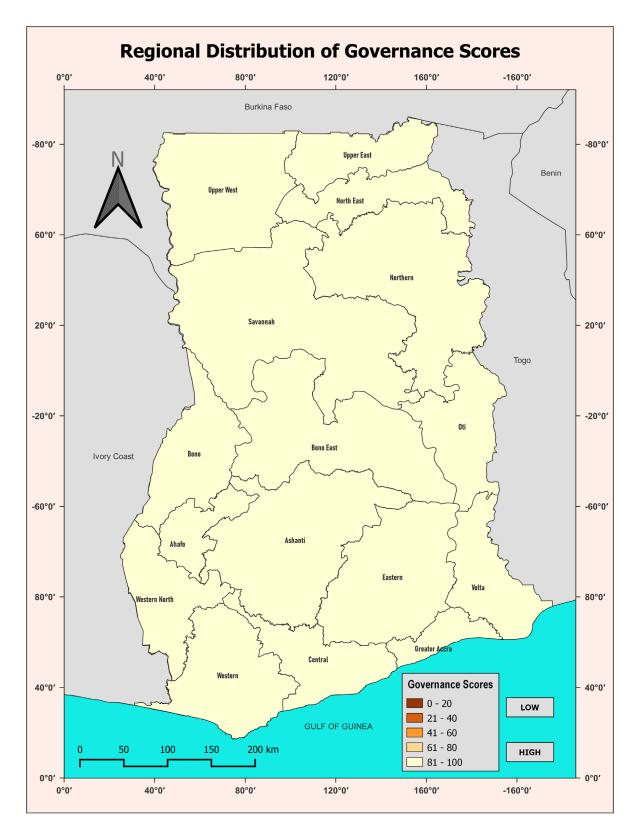
Map 13: Distribution of Governance Scores by District

3.7.2 Regional Analysis

Figure 7 and Map 14 present regional ranking in the performance of governance sector. Greater Accra, Upper East, Western North and Bono regions are among the top 20 percent, while North East, Bono East, Oti and Savannah regions are in the bottom 20 percent in terms of the implementation of the annual action plan. Figure 7 and Map 14 also reveal that all regions recorded more than 80 percent in the implementation of the annual action plan.

Figure 7: Governance Performance by Region





Map 14: Regional Distribution of Governance Scores

4. Total DLT Score and Ranking

The total DLT score measures the overall development of all districts by aggregating sectoral scores of each Metropolises, Municipalities and districts (MMDs). The results of the DLT scores and rankings are presented in figures, maps and tables. The analyses are undertaken at district and regional levels. The overall distributions of achievements of the index and disparities across districts and regions are presented in maps and charts. In the DLT map, the distribution of rankings determined by total scores of the index are indicated by the appropriate colour codes. Districts and regions with scores between 0-20 percent, 21-40 percent, 41-60 percent, 61-80 percent and 81-100 percent are coded with different colours. The scores and rankings of all MMDs based on total DLT scores are presented in Annex I.

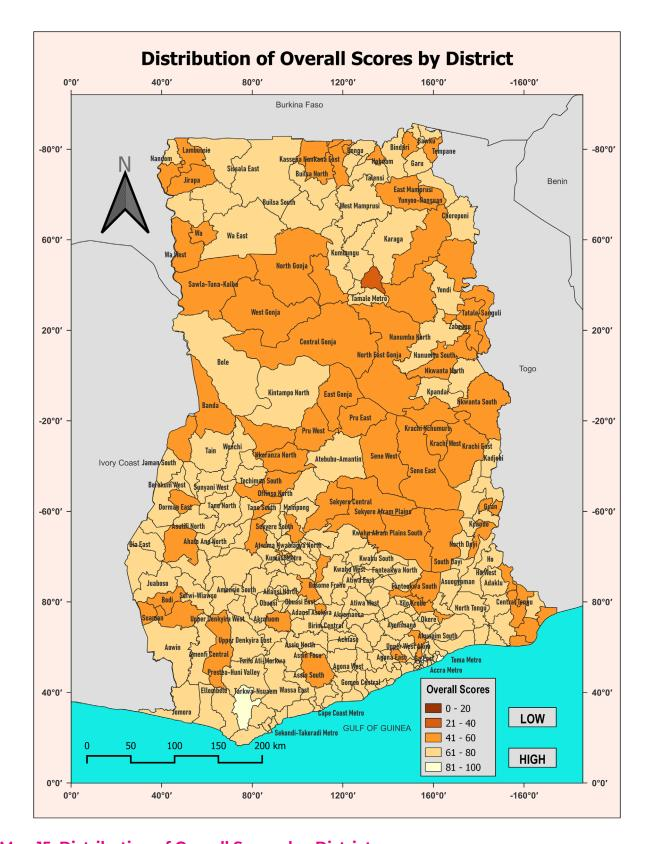
4.1 District Total DLT Analysis

Table 16 indicates that six out of the top 10 ranked MMDs are located in the Greater Accra Region. Two MDs from Western Region and one MDs each from Ashanti and Eastern make up the remaining top 10 ranked MMDs in Ghana. Tema Metropolis in the Greater Accra Region emerged as the top ranked MMDs in the 2021 DLT. Adentan Municipality, which ranked highest in the 2020 DLT ranked 8th in the 2021 DLT and therefore among the top 10 MMDs in Ghana. There are seven municipalities in the top 10 in 2021. Only two districts—Atwima Kwanwoma and Shama made it to the top 10 ranked MMDs in Ghana.

Table 16: Top 10 MMDs in DLT Scores

Name	Region	Description	Score	Ranking
Tema Metropolis	Greater Accra	Metropolitan	81.78	1
Ayawaso West Municipality	Greater Accra	Municipal	81.51	2
Tarkwa-Nsuaem Municipality	Western	Municipal	81.22	3
Atwima Kwanwoma District	Ashanti	District	80.31	4
Ayawaso North Municipality	Greater Accra	Municipal	80.09	5
Korle-Klottey Municipality	Greater Accra	Municipal	78.71	6
Kpone-Katamanso Municipality	Greater Accra	Municipal	78.65	7
Adentan Municipality	Greater Accra	Municipal	77.86	8
New Juaben South Municipality	Eastern	Municipal	77.77	9
Shama District	Western	District	77.52	10

Map 15 shows that only five MMDs recorded overall score of more than 80 percent. The majority (72.03%) of MMDs were within the range of 61-80 percent. No district obtained a score lower than 20 percent.



Map 15: Distribution of Overall Scores by District

Table 17 presents the least-ranked MMDs in Ghana. Eight out of the 10 least-ranked are districts. Lawra Municipality and Krachi East Municipality are the only Municipalities among the least-ranked MMDs. There is no metropolis among the least 10 performing MMDs. The bottom 10 ranked MMDs are in six regions—Savannah, Northern, Upper West, Eastern, Oti and Ashanti regions. Nanton District is the least ranked in the country, recording an average score of 38.7 percent from all the seven sectors of DLT.

Table 17: 10 MMDs with the Least Score in DLT

Name	Region	Description	Score	Ranking
Sawla-Tuna-Kalba District	Savannah	District	49.84	252
Akrofuom District	Ashanti	District	49.77	253
Kwahu Afram Plains North District	Eastern	District	48.71	254
Lawra Municipality	Upper West	Municipal	46.58	255
Kwahu Afram Plains South District	Eastern	District	45.96	256
Krachi East Municipality	Oti	Municipal	45.76	257
Nanumba South District	Northern	District	44.75	258
North-East Gonja District	Savannah	District	44.52	259
Tatale-Sanguli District	Northern	District	42.51	260
Nanton District	Northern	District	38.66	261

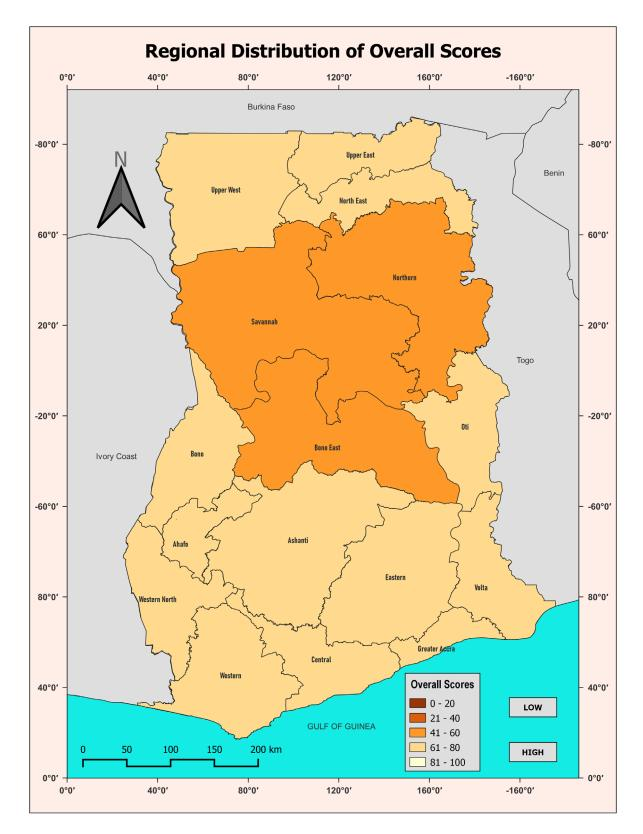
4.2 Regional total DLT Analysis

Table 18 and Map 16 presents the average total score and ranking by region. Greater Accra Region recorded the highest score, based on the seven sectors of DLT, maintaining its 2020 position, while Savannah Region attained the lowest score, making it the worst performing region. North East Region improved from 16th position in 2020 to 9th position in 2021, while Savannah Region dropped from 15th position in 2020 to 16th position in 2021. This calls for further analysis on the causative factors for the drop in Savannah Region as well as lessons for the rise in performance in North East Region, given that they are all in the Northern part of the country.

Table 18: Regional District League Table Scores and Ranking

Region	Score	Ranking
Greater Accra	72.37	1
Western	69.78	2
Central	67.21	3
Ahafo	66.62	4
Bono	66.56	5
Eastern	66.07	6
Western North	65.35	7
Ashanti	64.83	8
North East	63.50	9
Volta	62.82	10
Upper East	61.45	11
Upper West	61.14	12
Oti	61.04	13
Bono East	59.44	14
Northern	58.05	15
Savannah	52.61	16

Map 16 also indicates that no region obtained an average score greater than 80 percent. Most regions obtained scores ranging from 61-80 percent.



Map 16: Regional Distribution of Overall Scores

5. Conclusions and Recommendations

5.1 Conclusions

This report provides findings of an analysis of 22 indicators across seven sectors, measuring the wellbeing of citizens across Ghana's 261 MMDs. The analysis of each of the sectors indicates very wide disparities among the MMDs in Ghana. For example, while the top MMD scored 90.2 percent in the education index, the least ranked MMD scored 3.5 percent. In the health sector, the high-performing MMD scored 100.0 percent compared with 7.4 percent for the lowest-performing MMD. Also, in the nutrition sector index, the highest ranked MMD scored 100.0 percent while the lowest ranked MMD scored 7.8 percent. This trend is reflected in almost all the seven sectors, suggesting that by some inaction or inadequate action, segments of the population are left behind in terms of service delivery and quality of life. Without a deliberate and sustained effort through better planning, budgetary allocation, effective implementation, monitoring and evaluation by national and sub-national level agencies and authorities, service and quality of life across the country will remain unequal, which will cause many citizens to be left behind in the march towards achieving the SDGs.

5.2 Policy Recommendations

The concept of the District League Table is primarily to provide central Government and other development actors the evidence to enable a more equitable allocation of resources. The concept recognises that the national government, through the MDAs, Parliament and Office of the Common Fund Administrator still have the greatest responsibility for district level development and to address the imbalances in well-being across the country. The 2021 DLT report is again reechoing the messages of earlier

editions and messages from previous DLT, that:

- The Ministry of Finance and National Development Planning Commission should ensure that national resources are allocated using the appropriate targeting tools like the DLT, to support low-ranking MMDs;
- 2. The Office of Common Fund Administrator should review the frameworks for resource allocation to ensure that the criteria for the allocation favours the most deprived MMDs;
- The proportion of national revenue for the DACF must be increased and regularly released to facilitate the delivery of MMDAs mandate and development programmes;
- 4. The Government through the Ministry of Local Government, Decentralisation and Rural Development should accelerate the devolution process to allow for better coordination and monitoring of district service delivery;
- 5. The Office of the Head of Local Government Service should facilitate the supply of adequate skilled personnel to facilitate effective service delivery, especially in the area of health, social welfare, sanitation and education; and
- 6. The District Assemblies should ensure that information is adequately provided on local economic development (1D1F, IGF generation, etc.) to aid assessment of the economic well being of the citizens in their jurisdiction.
- 7. The District Assemblies should ensure the provision of timely, accurate and quality data in the Annual Progress Report to facilitate effective assessment of citizens well being.

Annex I: District DLT Total and Sectoral Scores

Table A1: MMDs DLT Scores and Ranking by Sectors

Tot	al DLT Scores and Rai	nkings		
Name	Region	Description	Score	Ranking
Tema Metropolis	Greater Accra	Metropolitan	81.775	1
Ayawaso West Municipality	Greater Accra	Municipal	81.508	2
Tarkwa-Nsuaem Municipality	Western	Municipal	81.218	3
Atwima Kwanwoma District	Ashanti	District	80.311	4
Ayawaso North Municipality	Greater Accra	Municipal	80.086	5
Korle-Klottey Municipality	Greater Accra	Municipal	78.714	6
Kpone-Katamanso Municipality	Greater Accra	Municipal	78.646	7
Adentan Municipality	Greater Accra	Municipal	77.858	8
New Juaben South Municipality	Eastern	Municipal	77.771	9
Shama District	Western	District	77.523	10
Accra Metropolis	Greater Accra	Metropolitan	77.462	11
Akuapim North Municipality	Eastern	Municipal	77.367	12
Berekum East Municipality	Bono	Municipal	77.145	13
Atiwa East District	Eastern	District	76.748	14
Tema West Municipality	Greater Accra	Municipal	76.540	15
Ashaiman Municipality	Greater Accra	Municipal	76.519	16
Ada East District	Greater Accra	District	76.298	17
Dormaa Central Municipality	Bono	Municipal	76.036	18
Ablekuma West Municipality	Greater Accra	Municipal	75.995	19
Upper Dekyira East Municipality	Central	Municipal	75.875	20
Abuakwa South Municipality	Eastern	Municipal	75.868	21
Ga North Municipality	Greater Accra	Municipal	75.857	22
Cape Coast Metropolis	Central	Metropolitan	75.667	23
Asutifi North District	Ahafo	District	75.503	24
Effia-Kwesimintsim Municipality	Western	Municipal	74.902	25
Juaboso District	Western North	District	74.895	26
Ledzekuku Municipality	Greater Accra	Municipal	74.781	27
Birim North District	Eastern	District	74.777	28
Ahanta West Municipality	Western	Municipal	74.666	29
Birim Central Municipality	Eastern	Municipal	74.345	30
Effutu Municipality	Central	Municipal	74.322	31
Krowor Municipality	Greater Accra	Municipal	74.226	32
Asutifi South District	Ahafo	District	73.849	33

Total I	OLT Scores and Rai	nkings		
Name	Region	Description	Score	Ranking
Nsawam Adoagyiri Municipality	Eastern	Municipal	73.656	34
Sekyere East District	Ashanti	District	73.593	35
La Dade-Kotopon Municipality	Greater Accra	Municipal	73.252	36
Assin Fosu Municipality	Central	Municipal	73.168	37
Sekondi-Takoradi Metropolis	Western	Metropolitan	73.130	38
Ayawaso East District	Greater Accra	District	72.994	39
Suhum Municipality	Eastern	Municipal	72.929	40
Jaman South Municipality	Bono	Municipal	72.871	41
Awutu Senya East Municipality	Central	Municipal	72.633	42
Obuasi Municipality	Ashanti	Municipal	72.474	43
Ga West Municipality	Greater Accra	Municipal	72.393	44
Sunyani Municipality	Bono	Municipal	72.206	45
Kwabre East Municipality	Ashanti	Municipal	72.202	46
Kwahu West Municipality	Eastern	Municipal	72.024	47
Obuasi East District	Ashanti	District	72.023	48
Ho West District	Volta	District	71.815	49
Okaikwei North Municipality	Greater Accra	Municipal	71.538	50
La Nkwantanang-Madina Municipality	Greater Accra	Municipal	71.296	51
Wa Municipality	Upper West	Municipal	71.134	52
Mamprugu-Moagduri District	North East	District	71.002	53
Aowin Municipality	Western North	Municipal	70.996	54
Kwahu South District	Eastern	District	70.983	55
Atwima Nwabiagya Municipality	Ashanti	Municipal	70.802	56
West Mamprusi Municipality	North East	Municipal	70.665	57
Asokwa Municipality	Ashanti	Municipal	70.600	58
Kumasi Metropolis	Ashanti	Metropolitan	70.585	59
Mampong Municipality	Ashanti	Municipal	70.523	60
Nadowli-Kaleo District	Upper West	District	70.459	61
Jasikan District	Oti	District	70.452	62
Ho Municipality	Volta	Municipal	70.420	63
Old Tafo Municipality	Ashanti	Municipal	70.395	64
Sefwi-Wiawso Municipality	Western North	Municipal	70.368	65
Bia East District	Western North	District	70.358	66
Biakoye Nkonya District	Oti	District	70.340	67
Denkyembour District	Eastern	District	70.171	68
Sissala East Municipality	Upper West	Municipal	70.163	69
Bawku Municipality	Upper East	Municipal	70.050	70
Tain District	Bono	District	69.991	71
Agona West Municipality	Central	Municipal	69.922	72
Wassa Amenfi West Municipality	Western	Municipal	69.880	73
Bolgatanga Municipality	Upper East	Municipal	69.856	74

Total	DLT Scores and Ra	nkings		
Name	Region	Description	Score	Ranking
North Tongu District	Volta	District	69.832	75
Nzema East Municipality	Western	Municipal	69.563	76
Oforikrom Municipality	Ashanti	Municipal	69.485	77
Lower Manya Krobo District	Eastern	District	69.420	78
Kwahu East District	Eastern	District	69.411	79
Dormaa West District	Bono	District	69.407	80
Ga Central Municipality	Greater Accra	Municipal	69.090	81
Ablekuma North Municipality	Greater Accra	Municipal	69.056	82
Nanumba North Municipality	Northern	Municipal	68.871	83
Kwadaso Municipality	Ashanti	Municipal	68.849	84
Techiman North District	Bono East	District	68.813	85
Amansie South District	Ashanti	District	68.779	86
South Dayi District	Volta	District	68.536	87
Bibiani-Ahwiaso-Bekwai Municipality	Western North	Municipal	68.405	88
Karaga District	Northern	District	68.273	89
Asante Akim North District	Ashanti	District	68.233	90
Ketu North Municipality	Volta	Municipal	68.197	91
Adansi North District	Ashanti	District	68.143	92
Chereponi District	North East	District	68.059	93
Gomoa West District	Central	District	68.040	94
Wassa Amenfi East Municipality	Western	Municipal	68.034	95
Asuogyaman District	Eastern	District	67.818	96
Jomoro Municipality	Western	Municipal	67.810	97
Hohoe Municipality	Volta	Municipal	67.753	98
Gomoa Central Municipality	Central	Municipal	67.713	99
Wassa East District	Western	District	67.675	100
Asunafo South District	Ahafo	District	67.599	101
Shai-Osudoku District	Greater Accra	District	67.580	102
Nandom Municipality	Upper West	Municipal	67.510	103
Mfantsiman Municipality	Central	Municipal	67.482	104
Ejisu Municipality	Ashanti	Municipal	67.329	105
Central Tongu District	Volta	District	67.278	106
Twifo Heman Lower Denkyira District	Central	District	67.208	107
Afigya Kwabre South District	Ashanti	District	67.181	108
Kadjebi District	Oti	District	67.069	109
Twifo Ati-Morkwa District	Central	District	67.012	110
Abuakwa North Municipality	Eastern	Municipal	66.840	111
Atiwa West District	Eastern	District	66.802	112
Kpando Municipality	Volta	Municipal	66.800	113
Adansi Asokwa District	Ashanti	District	66.668	114
Garu District	Upper East	District	66.650	115

Total DLT Scores and Rankings					
Name	Region	Description	Score	Ranking	
Bosomtwe District	Ashanti	District	66.539	116	
Fanteakwa North District	Eastern	District	66.506	117	
Kwaebibirem Municipality	Eastern	Municipal	66.448	118	
Asante Akim South Municipality	Ashanti	Municipal	66.345	119	
Ayawaso Central Municipality	Greater Accra	Municipal	66.344	120	
New Juaben North Municipality	Eastern	Municipal	66.269	121	
Ahafo Ano South-West District	Ashanti	District	66.249	122	
Bolgatanga East District	Upper East	District	66.231	123	
Ejura Sekyedumase District	Ashanti	District	66.121	124	
Weija-Gbawe Municipality	Greater Accra	Municipal	65.982	125	
Afigya-Kwabre North District	Ashanti	District	65.933	126	
Pusiga District	Upper East	District	65.915	127	
Nkwanta North District	Oti	District	65.889	128	
Asene-Manso-Akroso District	Eastern	District	65.883	129	
Ajumako-Enyan-Essiam District	Central	District	65.831	130	
Awutu Senya District	Central	District	65.681	131	
Upper Denkyira West District	Central	District	65.371	132	
Achiase District	Eastern	District	65.363	133	
Techiman South Municipality	Bono East	Municipal	65.261	134	
Amansie West District	Ashanti	District	65.223	135	
Talensi District	Upper East	District	65.202	136	
Prestea-Huni Valley Municipality	Western	Municipal	65.188	137	
Ablekuma Central Municipality	Greater Accra	Municipal	65.176	138	
Okere District	Eastern	District	65.142	139	
Gomoa East District	Central	District	65.016	140	
Bongo District	Upper East	District	64.798	141	
Kpandai District	Northern	District	64.741	142	
Ada West District	Greater Accra	District	64.697	143	
Bole District	Savannah	District	64.689	144	
Bekwai Asante Municipality	Ashanti	Municipal	64.569	145	
Sissala West District	Upper West	District	64.426	146	
Ellembele District	Western	District	64.399	147	
Wenchi Municipality	Bono	Municipal	64.396	148	
Sagnerigu Municipality	Northern	Municipal	64.396	149	
Kumbungu District	Northern	District	64.375	150	
Komenda-Edina-Eguafo-Abirem Municipality	Central	Municipal	64.359	151	
Savelugu Municipality	Northern	Municipal	64.147	152	
Ningo-Prampram District	Greater Accra	District	63.631	153	
Atwima Nwabiagya North District	Ashanti	District	63.535	154	
Ekumfi District	Central	District	63.423	155	
Assin North Municipality	Central	Municipal	63.357	156	

Name Region Description Score Ranking Bawku West District Upper Fast District 63.292 157 Offinso South Municipality Ashanti Municipal 63.273 158 Kintampo North Municipality Bono Fast Municipal 63.743 159 Sekyere Kumawu District Ashanti District 63.048 160 Tano South Municipality Ahafo Municipal 63.042 161 Tano South Municipality Ashanti Municipal 63.003 162 Juaben Municipality Ashanti Municipal 62.990 164 Mpohor District Western District 62.941 165 Mpohor District Western District 62.742 166 Mpohor District Western District 62.721 166 Alakuma-Odoben-Brakwa District Central District 62.522 168 Attebubu-Amantin Municipality Bono East Municipal 62.252 170 Attebubu-A		Total DL	T Scores and Ra	nkings		
Bawku West District Upper East District 63.292 157 Offinso South Municipality Ashanti Municipal 63.273 158 Kintampo North Municipality Bone East Municipal 63.078 160 Selvyere Kumawu District Ashanti District 63.048 160 Tano North Municipality Ahafo Municipal 63.042 161 Tano South Municipality Ahafo Municipal 63.003 162 North Dayi District Volta District 62.990 164 Mpohor District Western District 62.990 164 Mpohor District Western District 62.890 164 Mpohor District Western District 62.891 165 Affilama-Bussie-Issa District Upper West District 62.722 166 Tamale Metropolis Northern Municipal 62.521 168 Atexam-Oboben-Brakwa District Central District 62.522 169 Bulli	Name		Region	Description	Score	Ranking
Kintampo North Municipality Bono East Municipal 63.174 159 Selvere Kumawu District Ashanti District 63.048 160 Tano North Municipality Ahafo Municipal 63.042 161 Tano South Municipality Ahafo Municipal 63.003 162 North Dayi District Volta District 62.967 163 Juaben Municipality Ashanti Municipal 62.890 164 Mpohor District Western District 62.891 165 Daffiama-Bussie-Issa District Upper West District 62.891 165 Daffiama-Bussie-Issa District Upper West District 62.572 166 Asikuma-Odoben-Brakwa District Central District 62.552 168 Astebubu-Amantin Municipality Bono East Municipal 62.552 168 Astebubu-Amantin Municipality Bono Municipal 62.251 172 Atward Mayonua District Ashanti District 62.291 172	Bawku West District		Upper East	District	63.292	157
Sekyere Kumawu District Ashanti District 63.048 160 Tano North Municipality Ahafo Municipal 63.042 161 Tano South Municipality Ahafo Municipal 63.003 162 North Dayi District Volta District 62.997 163 Juaben Municipality Ashanti Municipal 62.890 164 Mpohor District Western District 62.891 165 Daffiama-Bussie-Issa District Upper West District 62.841 165 Tamale Metropolis Northern Metropolitan 62.521 166 Asikuma-Odoben-Brakwa District Central District 62.552 169 Builsa South District Upper East District 62.522 169 Builsa South District Upper East District 62.392 170 Surnyani West Municipality Bono Municipal 62.251 172 Attendam Mynicipality Bono Municipal 62.251 173	Offinso South Municipality		Ashanti	Municipal	63.273	158
Tano North Municipality Ahafo Municipal 63.042 161 Tano South Municipality Ahafo Municipal 63.003 162 North Dayl District Volta District 62.967 163 Juaben Municipality Ashanti Municipal 62.890 164 Mpohor District Western District 62.891 165 Daffiama-Bussie-Issa District Upper West District 62.742 166 Tamale Metropolis Northern Metropolitan 62.521 166 Asikuma-Odoben-Brakwa District Central District 62.522 168 Asibubu-Amantin Municipality Bono East Municipal 62.522 169 Builsa South District Upper East District 62.296 171 Atwins Mponua District Ashanti District 62.296 171 Atwins Myonua District Ashanti District 62.201 172 Yendi Municipality Ashanti District 62.001 175 <	Kintampo North Municipality		Bono East	Municipal	63.174	159
Tano South Municipality Ahafo Municipal 63.003 162 North Dayl District Volta District 62.967 163 Juaben Municipality Ashanti Municipal 62.890 164 Mpohor District Western District 62.841 165 Daffiama-Bussie-Issa District Upper West District 62.742 166 Tamale Metropolis Northern Metropolitan 62.552 168 Asikuma-Odoben-Brakwa District Central District 62.552 168 Atebubu-Amantin Municipality Bono East Municipal 62.592 170 Sunyani West Municipality Bono Municipal 62.296 171 Atwina Mponua District Ashanti District 62.296 171 Atwina Mponua District Ashanti District 62.201 172 Yendi Municipality Northern Municipal 62.121 173 Amansie Central District Ashanti District 62.002 177	Sekyere Kumawu District		Ashanti	District	63.048	160
North Dayl District Volta District 62,967 163 Juaben Municipality Ashanti Municipal 62,890 164 Mpohor District Western District 62,890 164 Mpohor District Western District 62,891 165 Daffiama-Bussie-Issa District Upper West District 62,742 166 Tamale Metropolis Northern Metropolitan 62,581 167 Asikuma-Odoben-Brakwa District Central District 62,552 168 Atebubu-Amantin Municipality Bono East Municipal 62,522 169 Bullsa South District Upper East District 62,392 170 Sunyani West Municipality Bono Municipal 62,296 171 Atwima Mponua District Ashanti District 62,291 172 Yendi Municipality Northern Municipal 62,221 173 Atwima Mponua District Ashanti District 62,007 174 A	Tano North Municipality		Ahafo	Municipal	63.042	161
Juaben Municipality Ashanti Municipal 62.890 164 Mpohor District Western District 62.841 165 Daffiama-Bussie-Issa District Upper West District 62.742 166 Tamale Metropolis Northern Metropolitan 62.581 167 Asikuma-Odoben-Brakwa District Central District 62.582 168 Astebubu-Amantin Municipality Bono East Municipal 62.582 169 Builsa South District Upper East District 62.392 170 Sunyani West Municipality Bono Municipal 62.296 171 Atwima Mponua District Ashanti District 62.296 171 Atwima Mponua District Ashanti District 62.291 172 Yendi Municipality Northern Municipal 62.121 173 Admans South District Ashanti District 62.007 174 Abura-Asebu-Kwamankese District Ashanti District 62.006 176	Tano South Municipality		Ahafo	Municipal	63.003	162
Mpohor District Western District 62.841 165 Daffiama-Bussie-Issa District Upper West District 62.742 166 Tamale Metropolis Northern Metropolitan 62.581 167 Asikuma-Odoben-Brakwa District Central District 62.552 168 Atebubu-Amantin Municipality Bono East Municipal 62.522 169 Builsa South District Obstract 62.392 170 Sunyani West Municipality Bono Municipal 62.296 171 Atwima Mponua District Ashanti District 62.251 172 Vendi Municipality Northern Municipal 62.121 173 Amansie Central District Ashanti District 62.007 174 Abura-Asebu-Kwamankese District Central District 62.006 176 Adansi South District Ashanti District 62.006 176 Bunkpurugu-Nakpanduri District Ashanti District 61.900 177 <	North Dayi District		Volta	District	62.967	163
Daffiama-Bussie-Issa District Upper West District 62.742 166 Tamale Metropolis Northern Metropolitan 62.581 167 Asikuma-Odoben-Brakwa District Central District 62.552 168 Atebubu-Amantin Municipality Bone East Municipal 62.522 169 Builsa South District Upper East District 62.392 170 Sunyani West Municipality Bone Municipal 62.291 171 Atwima Mponua District Ashanti District 62.251 172 Yendi Municipality Northern Municipal 62.121 173 Amansie Central District Ashanti District 62.077 174 Abura-Asebu-Kwamankese District Central District 62.006 176 Bunkpurugu-Nakpanduri District Ashanti District 62.006 176 Bunkpurugu-Nakpanduri District Bastern District 61.900 177 Upper West Akim District Bono District 61.805	Juaben Municipality		Ashanti	Municipal	62.890	164
Tamale Metropolis Northern Metropolitan 62.581 167 Asikuma-Odoben-Brakwa District Central District 62.552 168 Atebubu-Amantin Municipality Bono East Municipal 62.522 169 Builsa South District Upper East District 62.392 170 Sunyani West Municipality Bono Municipal 62.296 171 Atwirna Mponua District Ashanti District 62.251 172 Yendi Municipality Northern Municipal 62.207 174 Atwirna Mponua District Ashanti District 62.207 174 Atwirna Mponua District Ashanti District 62.007 174 Advanci South District Ashanti District 62.001 175 Adansi South District Ashanti District 62.002 176 Bunkpurugu-Nakpanduri District North East District 61.900 177 Upper West Akim District Eastern District 61.861 178 </td <td>Mpohor District</td> <td></td> <td>Western</td> <td>District</td> <td>62.841</td> <td>165</td>	Mpohor District		Western	District	62.841	165
Asikuma-Odoben-Brakwa District Central District 62.552 168 Atebubu-Amantin Municipality Bono East Municipal 62.522 169 Builsa South District Upper East District 62.392 170 Sunyani West Municipality Bono Municipal 62.296 171 Atwima Mponua District Ashanti District 62.251 172 Yendi Municipality Northern Municipal 62.121 173 Amansie Central District Ashanti District 62.007 174 Abura-Asebu-Kwamankese District Central District 62.001 175 Adansi South District Ashanti District 62.006 176 Bunkpurugu-Nakpanduri District Ashanti District 61.900 177 Upper West Akim District Eastern District 61.805 179 Birim South District Bono District 61.805 179 Birim South District Eastern District 61.544 183 <td>Daffiama-Bussie-Issa District</td> <td></td> <td>Upper West</td> <td>District</td> <td>62.742</td> <td>166</td>	Daffiama-Bussie-Issa District		Upper West	District	62.742	166
Atebubu-Amantin MunicipalityBono EastMunicipal62.522169Builsa South DistrictUpper EastDistrict62.392170Sunyani West MunicipalityBonoMunicipal62.296171Atwima Mponua DistrictAshantiDistrict62.251172Yendi MunicipalityNorthernMunicipal62.121173Amansie Central DistrictAshantiDistrict62.077174Abura-Asebu-Kwamankese DistrictCentralDistrict62.002175Adansi South DistrictAshantiDistrict62.006176Bunkpurugu-Nakpanduri DistrictNorth EastDistrict61.900177Upper West Akim DistrictEasternDistrict61.861178Berekum West DistrictBonoDistrict61.805179Birim South DistrictEasternDistrict61.799180Ayensuano DistrictEasternDistrict61.743181Akyemansa DistrictEasternDistrict61.569182South Tongu DistrictVoltaDistrict61.544183Agona East DistrictCentralDistrict61.436184West Akim MunicipalityEasternMunicipal61.059185Bia West DistrictWestern NorthDistrict60.887186Ahafo Ano North MunicipalityAshantiMunicipal60.728187Adaklu DistrictCentralDistrict60.298190Asson South Dist	Tamale Metropolis		Northern	Metropolitan	62.581	167
Builsa South District Upper East District 62.392 170 Sunyani West Municipality Bono Municipal 62.296 171 Atwima Mponua District Ashanti District 62.251 172 Yendi Municipality Northern Municipal 62.121 173 Amansie Central District Ashanti District 62.077 174 Abura-Asebu-Kwamankese District Central District 62.012 175 Adansi South District Ashanti District 62.012 175 Adansi South District Ashanti District 62.006 176 Bunkpurugu-Nakpanduri District North East District 61.900 177 Upper West Akim District Bastern District 61.861 178 Berekum West District Bono District 61.805 179 Birim South District Eastern District 61.799 180 Ayensuano District Eastern District 61.743 181 Akyemansa District Eastern District 61.569 182 South Tongu District Volta District 61.544 183 Agona East District Central District 61.856 184 West Akim Municipality Eastern Municipal 61.059 185 Bia West District Western North District 60.887 186 Ahafo Ano North Municipality Ashanti Municipal 60.728 187 Adaklu District Volta District 60.479 189 Akasin South District Central District 60.29 188 Assin South District Volta District 60.29 188 Assin South District Central District 60.29 189 Akasti North District Central District 60.29 189 Akasti North District Wolta District 60.29 189 Akasti North District Wolta District 60.29 189 Akasti North District Wolta District 60.29 199 Asokore Mampong Municipality Ashanti Municipal 60.728 197 Asokore Mampong Municipality Ashanti Municipal 60.183 191 Pru East District Western District 60.046 194 Bosome Freho District Northern District 60.046 194 Bosome Freho District Northern District 60.037 195	Asikuma-Odoben-Brakwa District		Central	District	62.552	168
Sunyani West Municipality Bono Municipal 62.296 171 Atwima Mponua District Ashanti District 62.251 172 Yendi Municipality Northern Municipal 62.121 173 Amansie Central District Ashanti District 62.077 174 Abura-Asebu-Kwamankese District Central District 62.012 175 Adansi South District Ashanti District 62.006 176 Bunkpurugu-Nakpanduri District North East District 61.900 177 Upper West Akim District Bono District 61.861 178 Berekum West District Bono District 61.805 179 Birim South District Eastern District 61.799 180 Ayensuano District Eastern District 61.743 181 Akyemansa District Eastern District 61.569 182 South Tongu District Volta District 61.544 183 Agona East District Central District 61.609 185 Bia West District Western North District 60.887 186 Ahafo Ano North Municipality Ashanti Municipal 60.728 187 Adaklu District Central District 60.629 188 Assin South District Central District 60.629 188 Assin South District Central District 60.288 190 Asokore Mampong Municipality Ashanti Municipal 60.711 193 Mion District Northern District 60.046 194 Bosome Freho District Ashanti District 60.037 195 Ga East Municipality Greater Accra Municipal 59.944 196	Atebubu-Amantin Municipality		Bono East	Municipal	62.522	169
Ashanti District 62.251 172 Yendi Municipality Northern Municipal 62.121 173 Amansie Central District Ashanti District 62.077 174 Abura-Asebu-Kwamankese District Central District 62.012 175 Adansi South District Ashanti District 62.012 175 Adansi South District Ashanti District 62.006 176 Bunkpurugu-Nakpanduri District North East District 61.900 177 Upper West Akim District Bastern District 61.861 178 Berekum West District Bono District 61.805 179 Birim South District Eastern District 61.799 180 Ayensuano District Eastern District 61.743 181 Akyemansa District Eastern District 61.569 182 South Tongu District Volta District 61.436 184 West Akim Municipality Eastern Municipal 61.059 185 Bia West District Western North District 60.887 186 Ahafo Ano North Municipality Ashanti Municipal 60.728 187 Adaklu District Volta District 60.479 189 Akatsi North District Volta District 60.288 190 Asokore Mampong Municipality Ashanti Municipal 60.183 191 Pru East District Western District 60.016 192 Amenfi Central District 60.046 194 Bosome Freho District Ashanti District 60.037 195 Ga East Municipality Creater Accra Municipal 59.944 196	Builsa South District		Upper East	District	62.392	170
Yendi MunicipalityNorthernMunicipal62.121173Amansie Central DistrictAshantiDistrict62.077174Abura-Asebu-Kwamankese DistrictCentralDistrict62.012175Adansi South DistrictAshantiDistrict62.006176Bunkpurugu-Nakpanduri DistrictNorth EastDistrict61.900177Upper West Akim DistrictEasternDistrict61.861178Berekum West DistrictBonoDistrict61.805179Birim South DistrictEasternDistrict61.799180Ayensuano DistrictEasternDistrict61.743181Akyemansa DistrictEasternDistrict61.569182South Tongu DistrictVoltaDistrict61.544183Agona East DistrictCentralDistrict61.436184West Akim MunicipalityEasternMunicipal61.059185Bia West DistrictWestern NorthDistrict60.887186Ahafo Ano North MunicipalityAshantiMunicipal60.728187Adaklu DistrictVoltaDistrict60.629188Assin South DistrictCentralDistrict60.0479189Akatsi North DistrictVoltaDistrict60.288190Asokore Mampong MunicipalityAshantiMunicipal60.183191Pru East DistrictBono EastDistrict60.071193Mion DistrictNorthern	Sunyani West Municipality		Bono	Municipal	62.296	171
Amansie Central District Ashanti District 62.077 174 Abura-Asebu-Kwamankese District Central District 62.012 175 Adansi South District Ashanti District 62.006 176 Bunkpurugu-Nakpanduri District North East District 61.900 177 Upper West Akim District Eastern District 61.861 178 Berekum West District Bono District 61.805 179 Birim South District Eastern District 61.799 180 Ayensuano District Eastern District 61.743 181 Akyemansa District Eastern District 61.569 182 South Tongu District Volta District 61.544 183 Agona East District Central District 61.436 184 West Akim Municipality Eastern Municipal 61.059 185 Bia West District Western North District 60.887 186 Ahafo Ano North Municipality Ashanti Municipal 60.728 187 Adaklu District Volta District 60.479 189 Akatsi North District Central District 60.288 190 Asokore Mampong Municipality Ashanti Municipal 60.183 191 Pru East District Western District 60.046 194 Bosome Freho District Northern District 60.037 195 Ga East Municipality Screet Accra Municipal 59.944 196	Atwima Mponua District		Ashanti	District	62.251	172
Abura-Asebu-Kwamankese District Central District 62.012 175 Adansi South District Ashanti District 62.006 176 Bunkpurugu-Nakpanduri District North East District 61.900 177 Upper West Akim District Eastern District 61.861 178 Berekum West District Bono District 61.805 179 Birim South District Eastern District 61.799 180 Ayensuano District Eastern District 61.799 180 Ayensuano District Eastern District 61.743 181 Akyemansa District Eastern District 61.569 182 South Tongu District Volta District 61.544 183 Agona East District Central District 61.436 184 West Akim Municipality Eastern Municipal 61.059 185 Bia West District Western North District 60.887 186 Ahafo Ano North Municipality Ashanti Municipal 60.728 187 Adaklu District Volta District 60.479 189 Akatsi North District Volta District 60.288 190 Asokore Mampong Municipality Ashanti Municipal 60.183 191 Pru East District Western District 60.046 194 Bosome Freho District Ashanti District 60.037 195 Ga East Municipality Greater Accra Municipal 59.944 196	Yendi Municipality		Northern	Municipal	62.121	173
Ashanti District 62.006 176 Bunkpurugu-Nakpanduri District North East District 61.900 177 Upper West Akim District Eastern District 61.861 178 Berekum West District Bono District 61.805 179 Birim South District Eastern District 61.799 180 Ayensuano District Eastern District 61.743 181 Akyemansa District Eastern District 61.569 182 South Tongu District Volta District 61.544 183 Agona East District Central District 61.436 184 West Akim Municipality Eastern Municipal 61.059 185 Bia West District Western North District 60.887 186 Ahafo Ano North Municipality Ashanti Municipal 60.728 187 Adaklu District Volta District 60.629 188 Assin South District Central District 60.479 189 Akatsi North District Volta District 60.288 190 Asokore Mampong Municipality Ashanti Municipal 60.183 191 Pru East District Western District 60.046 194 Bosome Freho District Ashanti District 60.037 195 Ga East Municipality Greater Accra Municipal 59.944 196	Amansie Central District		Ashanti	District	62.077	174
Bunkpurugu-Nakpanduri District North East District 61.900 177 Upper West Akim District Eastern District 61.861 178 Berekum West District Bono District 61.805 179 Birim South District Eastern District 61.799 180 Ayensuano District Eastern District 61.743 181 Akyemansa District Eastern District 61.569 182 South Tongu District Volta District 61.544 183 Agona East District Central District 61.436 184 West Akim Municipality Eastern Municipal 61.059 185 Bia West District Western North District 60.887 186 Ahafo Ano North Municipality Ashanti Municipal 60.728 187 Adaklu District Volta District 60.629 188 Assin South District Central District 60.479 189 Akatsi North District Volta District 60.288 190 Asokore Mampong Municipality Ashanti Municipal 60.183 191 Pru East District Bono East District 60.071 193 Mion District Northern District 60.046 194 Bosome Freho District Ashanti District 60.037 195 Greater Accra Municipality 59.944 196	Abura-Asebu-Kwamankese District		Central	District	62.012	175
Upper West Akim DistrictEasternDistrict61.861178Berekum West DistrictBonoDistrict61.805179Birim South DistrictEasternDistrict61.799180Ayensuano DistrictEasternDistrict61.743181Akyemansa DistrictEasternDistrict61.569182South Tongu DistrictVoltaDistrict61.569182South Tongu DistrictVoltaDistrict61.436184West Akim MunicipalityEasternMunicipal61.059185Bia West DistrictWestern NorthDistrict60.887186Ahafo Ano North MunicipalityAshantiMunicipal60.728187Adaklu DistrictVoltaDistrict60.629188Assin South DistrictCentralDistrict60.479189Akatsi North DistrictVoltaDistrict60.288190Asokore Mampong MunicipalityAshantiMunicipal60.183191Pru East DistrictBono EastDistrict60.016192Amenfi Central DistrictWesternDistrict60.071193Mion DistrictAshantiDistrict60.046194Bosome Freho DistrictAshantiDistrict60.037195Ga East MunicipalityGreater AccraMunicipal59.944196	Adansi South District		Ashanti	District	62.006	176
Berekum West District Bono District 61.805 179 Birim South District Eastern District 61.799 180 Ayensuano District Eastern District 61.743 181 Akyemansa District Eastern District 61.569 182 South Tongu District Volta District 61.544 183 Agona East District Central District 61.436 184 West Akim Municipality Eastern Municipal 61.059 185 Bia West District Western North District 60.887 186 Ahafo Ano North Municipality Ashanti Municipal 60.728 187 Adaklu District Volta District 60.629 188 Assin South District Central District 60.479 189 Akatsi North District Volta District 60.288 190 Asokore Mampong Municipality Ashanti Municipal 60.183 191 Pru East District Bono East District 60.0126 192 Amenfi Central District Western District 60.071 193 Mion District Ashanti District 60.037 195 Ga East Municipality Greater Accra Municipal 59.944 196	Bunkpurugu-Nakpanduri District		North East	District	61.900	177
Birim South District Eastern District 61.799 180 Ayensuano District Eastern District 61.743 181 Akyemansa District Eastern District 61.569 182 South Tongu District Volta District 61.544 183 Agona East District Central District 61.436 184 West Akim Municipality Eastern Municipal 61.059 185 Bia West District Western North District 60.887 186 Ahafo Ano North Municipality Ashanti Municipal 60.728 187 Adaklu District Volta District 60.629 188 Assin South District Central District 60.288 190 Akatsi North District Volta District 60.288 190 Asokore Mampong Municipality Ashanti Municipal 60.183 191 Pru East District Bono East District 60.016 192 Amenfi Central District Western District 60.0071 193 Mion District Northern District 60.046 194 Bosome Freho District Ashanti District 60.037 195 Ga East Municipality Greater Accra Municipal 59.944 196	Upper West Akim District		Eastern	District	61.861	178
Ayensuano District Eastern District 61.743 181 Akyemansa District Eastern District 61.569 182 South Tongu District Volta District 61.544 183 Agona East District Central District 61.436 184 West Akim Municipality Eastern Municipal 61.059 185 Bia West District Western North District 60.887 186 Ahafo Ano North Municipality Ashanti Municipal 60.728 187 Adaklu District Volta District 60.629 188 Assin South District Central District 60.479 189 Akatsi North District Volta District 60.288 190 Asokore Mampong Municipality Ashanti Municipal 60.183 191 Pru East District Bono East District 60.071 193 Mion District Northern District 60.046 194 Bosome Freho District Ashanti District 60.037 195 Ga East Municipality Greater Accra Municipal 59.944 196	Berekum West District		Bono	District	61.805	179
Akyemansa District Eastern District 61.569 182 South Tongu District Volta District 61.544 183 Agona East District Central District 61.436 184 West Akim Municipality Eastern Municipal 61.059 185 Bia West District Western North District 60.887 186 Ahafo Ano North Municipality Ashanti Municipal 60.728 187 Adaklu District Volta District 60.629 188 Assin South District Central District 60.479 189 Akatsi North District Volta District 60.288 190 Asokore Mampong Municipality Ashanti Municipal 60.183 191 Pru East District Bono East District 60.126 192 Amenfi Central District Western District 60.046 194 Bosome Freho District Ashanti District 60.037 195 Ga East Municipality Greater Accra Municipal 59.944 196	Birim South District		Eastern	District	61.799	180
South Tongu District Volta District 61.544 183 Agona East District Central District 61.436 184 West Akim Municipality Eastern Municipal 61.059 185 Bia West District Western North District 60.887 186 Ahafo Ano North Municipality Ashanti Municipal 60.728 187 Adaklu District Volta District 60.629 188 Assin South District Central District 60.479 189 Akatsi North District Volta District 60.288 190 Asokore Mampong Municipality Ashanti Municipal 60.183 191 Pru East District Bono East District 60.071 193 Mion District Northern District 60.046 194 Bosome Freho District Ashanti District 60.037 195 Ga East Municipality Greater Accra Municipal 59.944 196	Ayensuano District		Eastern	District	61.743	181
Agona East District Central District 61.436 184 West Akim Municipality Eastern Municipal 61.059 185 Bia West District Western North District 60.887 186 Ahafo Ano North Municipality Ashanti Municipal 60.728 187 Adaklu District Volta District 60.629 188 Assin South District Central District 60.479 189 Akatsi North District Volta District 60.288 190 Asokore Mampong Municipality Ashanti Municipal 60.183 191 Pru East District Bono East District 60.026 192 Amenfi Central District Western District 60.046 194 Bosome Freho District Ashanti District 60.037 195 Ga East Municipality Greater Accra Municipal 59.944 196	Akyemansa District		Eastern	District	61.569	182
West Akim MunicipalityEasternMunicipal61.059185Bia West DistrictWestern NorthDistrict60.887186Ahafo Ano North MunicipalityAshantiMunicipal60.728187Adaklu DistrictVoltaDistrict60.629188Assin South DistrictCentralDistrict60.479189Akatsi North DistrictVoltaDistrict60.288190Asokore Mampong MunicipalityAshantiMunicipal60.183191Pru East DistrictBono EastDistrict60.126192Amenfi Central DistrictWesternDistrict60.071193Mion DistrictNorthernDistrict60.046194Bosome Freho DistrictAshantiDistrict60.037195Ga East MunicipalityGreater AccraMunicipal59.944196	South Tongu District		Volta	District	61.544	183
Bia West District Western North District 60.887 186 Ahafo Ano North Municipality Ashanti Municipal 60.728 187 Adaklu District Volta District 60.629 188 Assin South District Central District 60.479 189 Akatsi North District Volta District 60.288 190 Asokore Mampong Municipality Ashanti Municipal 60.183 191 Pru East District Bono East District 60.126 192 Amenfi Central District Western District 60.071 193 Mion District Northern District 60.037 195 Ga East Municipality Greater Accra Municipal 59.944 196	Agona East District		Central	District	61.436	184
Ahafo Ano North Municipality Ashanti Municipal 60.728 187 Adaklu District Volta District 60.629 188 Assin South District Central District 60.479 189 Akatsi North District Volta District 60.288 190 Asokore Mampong Municipality Ashanti Municipal 60.183 191 Pru East District Bono East District 60.126 192 Amenfi Central District Western District 60.071 193 Mion District Northern District 60.046 194 Bosome Freho District Ashanti District 60.037 195 Ga East Municipality Greater Accra Municipal 59.944 196	West Akim Municipality		Eastern	Municipal	61.059	185
Adaklu District Volta District 60.629 188 Assin South District Central District 60.479 189 Akatsi North District Volta District 60.288 190 Asokore Mampong Municipality Ashanti Municipal 60.183 191 Pru East District Bono East District 60.126 192 Amenfi Central District Western District 60.071 193 Mion District Northern District 60.046 194 Bosome Freho District Ashanti District 60.037 195 Ga East Municipality Greater Accra Municipal 59.944 196	Bia West District		Western North	District	60.887	186
Assin South District Central District 60.479 189 Akatsi North District Volta District 60.288 190 Asokore Mampong Municipality Ashanti Municipal 60.183 191 Pru East District Bono East District 60.126 192 Amenfi Central District Western District 60.071 193 Mion District Northern District 60.046 194 Bosome Freho District Ashanti District 60.037 195 Ga East Municipality Greater Accra Municipal 59.944 196	Ahafo Ano North Municipality		Ashanti	Municipal	60.728	187
Akatsi North District Volta District 60.288 190 Asokore Mampong Municipality Ashanti Municipal 60.183 191 Pru East District Bono East District 60.126 192 Amenfi Central District Western District 60.071 193 Mion District Northern District 60.046 194 Bosome Freho District Ashanti District 60.037 195 Ga East Municipality Greater Accra Municipal 59.944 196	Adaklu District		Volta	District	60.629	188
Asokore Mampong Municipality Ashanti Municipal 60.183 191 Pru East District Bono East District 60.126 192 Amenfi Central District Western District 60.071 193 Mion District Northern District 60.046 194 Bosome Freho District Ashanti District 60.037 195 Ga East Municipality Greater Accra Municipal 59.944 196	Assin South District		Central	District	60.479	189
Pru East DistrictBono EastDistrict60.126192Amenfi Central DistrictWesternDistrict60.071193Mion DistrictNorthernDistrict60.046194Bosome Freho DistrictAshantiDistrict60.037195Ga East MunicipalityGreater AccraMunicipal59.944196	Akatsi North District		Volta	District	60.288	190
Amenfi Central DistrictWesternDistrict60.071193Mion DistrictNorthernDistrict60.046194Bosome Freho DistrictAshantiDistrict60.037195Ga East MunicipalityGreater AccraMunicipal59.944196	Asokore Mampong Municipality		Ashanti	Municipal	60.183	191
Mion DistrictNorthernDistrict60.046194Bosome Freho DistrictAshantiDistrict60.037195Ga East MunicipalityGreater AccraMunicipal59.944196	Pru East District		Bono East	District	60.126	192
Bosome Freho DistrictAshantiDistrict60.037195Ga East MunicipalityGreater AccraMunicipal59.944196	Amenfi Central District		Western	District	60.071	193
Ga East Municipality Greater Accra Municipal 59.944 196	Mion District		Northern	District	60.046	194
	Bosome Freho District		Ashanti	District	60.037	195
Gushiegu Municipality Northern Municipal 59.837 197	Ga East Municipality		Greater Accra	Municipal	59.944	196
	Gushiegu Municipality		Northern	Municipal	59.837	197

Tot	tal DLT Scores and Rar	nkings		
Name	Region	Description	Score	Ranking
Nkoranza South Municipality	Bono East	Municipal	59.800	198
Afadzato South District	Volta	District	59.731	199
Tolon District	Northern	District	59.666	200
Ga South Municipality	Greater Accra	Municipal	59.628	201
Pru West District	Bono East	District	59.571	202
Asante Akim Central Municipality	Ashanti	Municipal	59.526	203
Anloga District	Volta	District	59.354	204
Offinso North District	Ashanti	District	59.087	205
Krachi Nchumuru District	Oti	District	58.834	206
Banda District	Bono	District	58.601	207
Krachi West District	Oti	District	58.578	208
Suaman District	Western North	District	58.301	209
Tempane District	Upper East	District	57.891	210
Dormaa East District	Bono	District	57.875	211
Sefwi Akontombra District	Western North	District	57.785	212
Nkwanta South Municipality	Oti	Municipal	57.723	213
Nabdam District	Upper East	District	57.214	214
Suame Municipality	Ashanti	Municipal	57.000	215
Akuapim South Municipality	Eastern	Municipal	56.890	216
Jirapa Municipality	Upper West	Municipal	56.804	217
Yilo Krobo Municipality	Eastern	Municipal	56.768	218
Asunafo North Municipality	Ahafo	Municipal	56.710	219
Sekyere Afram Plains District	Ashanti	District	56.623	220
Bodi District	Western North	District	56.156	221
Jaman North District	Bono	District	56.089	222
Fanteakwa South District	Eastern	District	55.971	223
Kintampo South District	Bono East	District	55.926	224
Akatsi South District	Volta	District	55.766	225
Upper Manya Krobo District	Eastern	District	55.601	226
West Gonja Municipality	Savannah	Municipal	55.599	227
Agortime Ziope District	Volta	District	55.432	228
East Mamprusi Municipality	North East	Municipal	55.246	229
Wa East District	Upper West	District	54.909	230
Sene East District	Bono East	District	54.800	231
Guan District	Oti	District	54.705	232
Sekyere South District	Ashanti	District	54.381	233
Yunyoo-Nansuan District	North East	District	54.111	234
Builsa North District	Upper East	District	54.053	235
Wa West District	Upper West	District	53.938	236
Lambussie District	Upper West	District	53.842	237
Kassena Nankana Municipality	Upper East	Municipal	53.771	238

Total DLT Scores and Rankings					
Name	Region	Description	Score	Ranking	
Saboba District	Northern	District	53.738	239	
Sene West District	Bono East	District	53.081	240	
Ketu South Municipality	Volta	Municipal	52.722	241	
Kassena Nankana West District	Upper East	District	52.565	242	
Ahafo Ano South East District	Ashanti	District	52.028	243	
East Gonja Municipality	Savannah	Municipal	51.940	244	
Binduri District	Upper East	District	51.939	245	
Central Gonja District	Savannah	District	51.789	246	
Keta Municipality	Volta	Municipal	51.679	247	
Nkoranza North District	Bono East	District	50.716	248	
Zabzugu District	Northern	District	50.052	249	
Sekyere Central District	Ashanti	District	50.051	250	
North Gonja District	Savannah	District	49.877	251	
Sawla-Tuna-Kalba District	Savannah	District	49.836	252	
Akrofuom District	Ashanti	District	49.768	253	
Kwahu Afram Plains North District	Eastern	District	48.712	254	
Lawra Municipality	Upper West	Municipal	46.576	255	
Kwahu Afram Plains South District	Eastern	District	45.960	256	
Krachi East Municipality	Oti	Municipal	45.764	257	
Nanumba South District	Northern	District	44.754	258	
North-East Gonja District	Savannah	District	44.516	259	
Tatale-Sanguli District	Northern	District	42.513	260	
Nanton District	Northern	District	38.660	261	

	Education			
Name	Region	Description	Score	Ranking
Ga West Municipality	Greater Accra	Municipal	90.156	1
Awutu Senya East Municipality	Central	Municipal	86.530	2
Kpone-Katamanso Municipality	Greater Accra	Municipal	84.640	3
Ablekuma West Municipality	Greater Accra	Municipal	81.276	4
Adentan Municipality	Greater Accra	Municipal	78.977	5
Gomoa East District	Central	District	71.235	6
Atwima Kwanwoma District	Ashanti	District	63.015	7
Kwabre East Municipality	Ashanti	Municipal	59.162	8
Atwima Nwabiagya North District	Ashanti	District	59.000	9
Ga Central Municipality	Greater Accra	Municipal	53.739	10
Tarkwa-Nsuaem Municipality	Western	Municipal	53.429	11
Ningo-Prampram District	Greater Accra	District	49.366	12
Kumbungu District	Northern	District	48.428	13
Afigya Kwabre South District	Ashanti	District	48.422	14
Atwima Nwabiagya Municipality	Ashanti	Municipal	47.471	15
Wa Municipality	Upper West	Municipal	45.099	16

	Education			
Name	Region	Description	Score	Ranking
Ga North Municipality	Greater Accra	Municipal	44.675	17
Sagnerigu Municipality	Northern	Municipal	43.054	18
Ejisu Municipality	Ashanti	Municipal	42.820	19
Adansi South District	Ashanti	District	42.038	20
Sunyani Municipality	Bono	Municipal	42.011	21
Ga East Municipality	Greater Accra	Municipal	41.380	22
Twifo Ati-Morkwa District	Central	District	41.110	23
Nsawam Adoagyiri Municipality	Eastern	Municipal	39.913	24
Upper Dekyira East Municipality	Central	Municipal	38.120	25
Tamale Metropolis	Northern	Metropolitan	37.818	26
Ejura Sekyedumase District	Ashanti	District	37.816	27
Wassa Amenfi East Municipality	Western	Municipal	37.813	28
Tema West Municipality	Greater Accra	Municipal	37.704	29
Agortime Ziope District	Volta	District	37.324	30
Awutu Senya District	Central	District	36.296	31
Bosomtwe District	Ashanti	District	36.046	32
La Nkwantanang-Madina Municipality	Greater Accra	Municipal	35.997	33
Bia East District	Western North	District	35.499	34
Shai-Osudoku District	Greater Accra	District	35.356	35
Ayawaso West Municipality	Greater Accra	Municipal	34.266	36
Ledzekuku Municipality	Greater Accra	Municipal	34.075	37
Amansie South District	Ashanti	District	33.160	38
Afigya-Kwabre North District	Ashanti	District	32.360	39
Kwahu West Municipality	Eastern	Municipal	32.310	40
Techiman South Municipality	Bono East	Municipal	32.137	41
Juaboso District	Western North	District	31.686	42
Amenfi Central District	Western	District	31.663	43
Techiman North District	Bono East	District	31.215	44
Akuapim South Municipality	Eastern	Municipal	31.005	45
Yendi Municipality	Northern	Municipal	30.823	46
Upper Denkyira West District	Central	District	30.643	47
Offinso South Municipality	Ashanti	Municipal	30.470	48
Bolgatanga Municipality	Upper East	Municipal	30.215	49
Krowor Municipality	Greater Accra	Municipal	30.121	50
Effutu Municipality	Central	Municipal	29.859	51
Cape Coast Metropolis	Central	Metropolitan	29.512	52
Atiwa East District	Eastern	District	29.226	53
Suaman District	Western North	District	29.068	54
Twifo Heman Lower Denkyira District	Central	District	28.665	55
Asante Akim Central Municipality	Ashanti	Municipal	28.448	56
Sunyani West Municipality	Bono	Municipal	28.153	57

	Education			
Name	Region	Description	Score	Ranking
Prestea-Huni Valley Municipality	Western	Municipal	27.952	58
Sekyere East District	Ashanti	District	27.664	59
Tolon District	Northern	District	27.064	60
Ketu South Municipality	Volta	Municipal	26.900	61
Tano North Municipality	Ahafo	Municipal	26.730	62
Agona West Municipality	Central	Municipal	26.571	63
Ashaiman Municipality	Greater Accra	Municipal	26.310	64
Bibiani-Ahwiaso-Bekwai Municipality	Western North	Municipal	26.159	65
Assin South District	Central	District	26.061	66
Central Tongu District	Volta	District	25.871	67
Akuapim North Municipality	Eastern	Municipal	25.666	68
Juaben Municipality	Ashanti	Municipal	25.507	69
Berekum East Municipality	Bono	Municipal	25.485	70
Wenchi Municipality	Bono	Municipal	25.165	71
Jasikan District	Oti	District	24.706	72
Asutifi South District	Ahafo	District	24.693	73
Wassa East District	Western	District	24.663	74
Obuasi Municipality	Ashanti	Municipal	24.609	75
Bole District	Savannah	District	24.409	76
Asutifi North District	Ahafo	District	24.403	77
Offinso North District	Ashanti	District	24.269	78
Bolgatanga East District	Upper East	District	24.217	79
New Juaben North Municipality	Eastern	Municipal	24.175	80
Obuasi East District	Ashanti	District	24.113	81
Amansie West District	Ashanti	District	24.101	82
Banda District	Bono	District	24.082	83
Jaman South Municipality	Bono	Municipal	24.048	84
Lower Manya Krobo District	Eastern	District	23.837	85
Mampong Municipality	Ashanti	Municipal	23.683	86
Sekyere South District	Ashanti	District	23.682	87
Shama District	Western	District	23.586	88
Ellembele District	Western	District	23.433	89
Kassena Nankana West District	Upper East	District	23.394	90
Atwima Mponua District	Ashanti	District	23.297	91
Sefwi-Wiawso Municipality	Western North	Municipal	23.240	92
Kadjebi District	Oti	District	23.134	93
Pru East District	Bono East	District	23.040	94
Wassa Amenfi West Municipality	Western	Municipal	23.027	95
Keta Municipality	Volta	Municipal	22.924	96
Agona East District	Central	District	22.699	97
Dormaa East District	Bono	District	22.605	98

	Education			
Name	Region	Description	Score	Ranking
Suhum Municipality	Eastern	Municipal	22.559	99
Nkwanta North District	Oti	District	22.402	100
Nzema East Municipality	Western	Municipal	22.284	101
New Juaben South Municipality	Eastern	Municipal	22.284	102
Assin Fosu Municipality	Central	Municipal	22.233	103
Asunafo North Municipality	Ahafo	Municipal	22.135	104
Bodi District	Western North	District	22.079	105
West Gonja Municipality	Savannah	Municipal	22.054	106
Adansi North District	Ashanti	District	21.925	107
Savelugu Municipality	Northern	Municipal	21.769	108
Ahanta West Municipality	Western	Municipal	21.413	109
Mfantsiman Municipality	Central	Municipal	21.398	110
Jaman North District	Bono	District	21.388	111
Bia West District	Western North	District	21.210	112
Sissala East Municipality	Upper West	Municipal	21.192	113
South Tongu District	Volta	District	21.168	114
Bawku West District	Upper East	District	21.164	115
Atebubu-Amantin Municipality	Bono East	Municipal	20.980	116
Nkoranza South Municipality	Bono East	Municipal	20.974	117
Bekwai Asante Municipality	Ashanti	Municipal	20.942	118
Birim Central Municipality	Eastern	Municipal	20.841	119
Asante Akim North District	Ashanti	District	20.820	120
Weija-Gbawe Municipality	Greater Accra	Municipal	20.783	121
Bongo District	Upper East	District	20.758	122
Guan District	Oti	District	20.522	123
Asante Akim South Municipality	Ashanti	Municipal	20.510	124
West Mamprusi Municipality	North East	Municipal	20.462	125
Bawku Municipality	Upper East	Municipal	20.458	126
Nanumba North Municipality	Northern	Municipal	20.299	127
North Tongu District	Volta	District	20.234	128
Asokwa Municipality	Ashanti	Municipal	20.175	129
Chereponi District	North East	District	20.075	130
Sissala West District	Upper West	District	19.924	131
Yilo Krobo Municipality	Eastern	Municipal	19.923	132
Pusiga District	Upper East	District	19.841	133
Bosome Freho District	Ashanti	District	19.800	134
Bunkpurugu-Nakpanduri District	North East	District	19.727	135
Kwaebibirem Municipality	Eastern	Municipal	19.718	136
Krachi West District	Oti	District	19.662	137
Komenda-Edina-Eguafo-Abirem Municipality	Central	Municipal	19.362	138
Tano South Municipality	Ahafo	Municipal	19.306	139

Name Region Description Score Ranking Biskoye Nkonya District Oti District 19.267 140 Biskoye Nkonya District Oti District 19.204 141 Assin North Municipality Central Municipal 19.205 142 Kpando Municipality Volta Municipal 19.030 143 Tain District Bono District 18.981 144 Nanumba South District Bono District 18.982 145 Berekum West District Bono District 18.862 145 Berekum West District Bono District 18.495 147 Nanton District Northern District 18.395 147 Nanton District Northern District 18.395 147 Naton District Robertal Greater Accra Municipal 18.295 149 La Dade-Kotopon Municipality Greater Accra Municipal 18.249 150 La Dade-Kotopon Municipal		Education			
Kintampo North Municipality Bono East Municipal 19.204 141 Assin North Municipality Central Municipal 19.396 142 Kpando Municipality Volta Municipal 19.030 143 Tain District Bono District 18.918 144 Nanumba South District Northern District 18.652 145 Berekum West District Bono District 18.659 146 Tema Metropolis Greater Accra Metropolitan 18.495 147 Nanton District Northern District 18.392 148 Ada West District Greater Accra District 18.392 150 Zabzugu District Northern District 18.089 151 Pru West District Bono East District 18.089 152 Atiwa West District Eastern District 18.069 153 Ekumfi District Central District 17.945 154 Garu District Upper	Name	Region	Description	Score	Ranking
Assin North Municipality Central Municipal 19:196 142 Kpando Municipality Volta Municipal 19:030 143 Tain District Bono District 18:918 144 Nanumba South District Northern District 18:862 145 Berekum West District Bono District 18:659 146 Tema Metropolls Greater Accra Metropolitan 18:495 147 Nanton District Northern District 18:392 148 Ada West District Creater Accra District 18:336 149 La Dade-Kotopon Municipality Greater Accra District 18:389 150 Zabzugu District Northern District 18:089 151 Pru West District Bono East District 18:088 152 Attwa West District Eastern District 18:069 153 Ekumfi District Central District 17:945 155 Garu District U	Biakoye Nkonya District	Oti	District	19.287	140
Kpando Municipality Volta Municipal 19.030 143 Tain District Bono District 18.918 144 Nanumba South District Northern District 18.962 145 Berekum West District Bono District 18.659 146 Terma Metropolis Greater Accra Metropolitan 18.495 147 Nanton District Northern District 18.392 148 Ada West District Greater Accra District 18.336 149 La Dade-Kotopon Municipality Greater Accra District 18.336 149 La Dade-Kotopon Municipality Greater Accra District 18.089 150 Zabzugu District Northern District 18.088 152 Atiwa West District Bono East District 18.088 152 Atiwa West District Central District 17.954 154 Garu District Upper East District 17.954 155 Dormac Central Muni	Kintampo North Municipality	Bono East	Municipal	19.204	141
Tain District Bono District 18.918 144 Nanumba South District Northern District 18.862 145 Berekum West District Bono District 18.659 146 Fema Metropolis Greater Accra Metropolitan 18.495 147 Nanton District Northern District 18.395 149 Ada West District Greater Accra District 18.336 149 La Dade-Kotopon Municipality Greater Accra District 18.389 150 Zabzugu District Northern District 18.088 152 Athwa West District Bastern District 18.088 152 Athwa West District Eastern District 19.069 153 Ekumfi District Central District 17.954 154 Garu District Upper East District 17.945 155 Dormaa Central Municipality Bono Municipal 17.815 156 Wahu South District <	Assin North Municipality	Central	Municipal	19.196	142
Nanumba South District Northern District 18.862 145 Berekum West District Bono District 18.659 146 Tema Metropolis Greater Accra Metropolitan 18.495 147 Nanton District Northern District 18.392 148 Ada West District Greater Accra District 18.336 149 La Dade-Kotopon Municipality Greater Accra Municipal 18.249 150 Zabzugu District Northern District 18.189 151 Pru West District Bono East District 18.088 152 Atiwa West District Eastern District 110.089 153 Ekumfi District Central District 17.954 154 Activa West District Upper East District 17.954 154 Caru District Upper East District 17.974 155 Dormac Central Municipality Bono Municipal 17.815 156 Kwahu South Distric	Kpando Municipality	Volta	Municipal	19.030	143
Berekum West District Bono District 18,659 146 Terma Metropolis Greater Accra Metropolitan 18,495 147 Nanton District Northern District 18,392 148 Ada West District Greater Accra District 18,336 149 La Dade-Kotopon Municipality Greater Accra Municipal 18,249 150 Zabzugu District Northern District 18,189 151 Pru West District Bono East District 18,088 152 Atiwa West District Eastern District 18,069 153 Ekumfi District Central District 17,945 155 Garu District Upper East District 17,945 155 Dormac Central Municipality Bono Municipal 17,815 156 Kwahu South District Eastern District 17,774 157 Ahafo Ano South East District Ashanti District 17,457 159 Nandom Municipal	Tain District	Bono	District	18.918	144
Ternal Metropolis Greater Accra Metropolitan 18.495 147 Nanton District Northern District 18.392 148 Ada West District Greater Accra District 18.336 149 La Dade-Kotopon Municipality Greater Accra Municipal 18.249 150 Zabzugu District Northern District 18.089 152 Zatiwa West District Bono East District 18.069 153 Atiwa West District Central District 17.954 154 Garu District Upper East District 17.954 154 Garu District Upper East District 17.945 155 Dormaa Central Municipality Bono Municipal 17.815 156 Kwahu South District Eastern District 17.784 157 Ahafo Ano South East District Upper West District 17.457 159 Nandom Municipality Upper West Municipal 17.443 160 Nko	Nanumba South District	Northern	District	18.862	145
Nanton District Northern District 18.392 148 Ada West District Greater Accra District 18.336 149 La Dade-Kotopon Municipality Greater Accra Municipal 18.249 150 Zabzugu District Northern District 18.189 151 Pru West District Bono East District 18.088 152 Atiwa West District Eastern District 18.069 153 Ekumfi District Central District 17.945 154 Garu District Upper East District 17.945 155 Dormaa Central Municipality Bono Municipal 17.815 156 Ekwahu South District Eastern District 17.784 157 Ahafo Ano South East District Ashanti District 17.734 158 Daffiama-Bussie-Issa District Upper West District 17.457 159 Nandom Municipality Upper West Municipal 17.443 160 Nkoranza North District Bono East District 17.220 161 Ekyandai District Northern District 17.186 162 Ketu North Municipality Volta Municipal 17.180 163 Asikuma-Odoben-Brakwa District Central District 17.186 164 Aowin Municipality Western North Municipal 17.199 165 Abura-Asebu-Kwamankese District Central District 17.116 166 Saboba District Northern District 17.097 167 Nadowii-Kaleo District Upper West District 17.097 167 Abuakwa South Municipality Eastern Municipal 17.019 169 East Mamprusi Municipality Eastern Municipal 17.019 169 East Mamprusi Municipality Eastern Municipal 17.019 169 East Mamprusi Municipality North East Municipal 17.019 169 East Mamprusi Municipality North East District 16.886 171 Sefwi Akontombra District Northern District 16.886 171 Sefwi Akontombra District Northern District 16.804 174 Ada East District Northern District 16.664 176 Mpohor District Bono East District 16.664 176 Mpohor District Western District 16.571 177 Ho Municipality Volta Municipal 16.553 178 Nabdam District Upper East District 16.545 179	Berekum West District	Bono	District	18.659	146
Ada West District Greater Accra District 18.336 149 La Dade-Kotopon Municipality Greater Accra Municipal 18.249 150 Zabzugu District Northern District 18.189 151 Pru West District Bono East District 18.088 152 Atiwa West District Eastern District 17.954 153 Ekumfi District Upper East District 17.954 155 Garu District Upper East District 17.945 155 Dormaa Central Municipality Bono Municipal 17.815 156 Kwahu South District Eastern District 17.784 157 Ahafo Ano South East District Upper West District 17.734 158 Daffiama-Bussie-Issa District Upper West Municipal 17.443 160 Daffiama-Bussie-Issa District Upper West Municipal 17.443 160 Nkoranza North District Bono East District 17.220 161 Kpandai District Northern District 17.186 162 Ketu North Municipality Volta Municipal 17.180 163 Asikuma-Odoben-Brakwa District Central District 17.168 164 Aowin Municipality Western North Municipal 17.159 165 Abura-Asebu-Kwamankese District Opper West District 17.168 164 Abura-Asebu-Kwamankese District Northern District 17.168 164 Abura-Asebu-Kwamankese District Northern District 17.168 165 Saboba District Northern District 17.097 167 Nadowii-Kaleo District Abanati District 17.097 167 Adansi Asokwa District Ashanti District 17.099 168 East Mamprusi Municipality North East Municipal 17.099 169 East Mamprusi Municipality Restern Municipal 17.099 169 East Mamprusi Municipality Restern North District 16.886 171 Sefwi Akontombra District Mestern North District 16.886 171 Sefwi Akontombra District Rono East District 16.880 173 Karaga District Northern District 16.664 176 Mpohor District Bono East District 16.664 176 Mpohor District Western District 16.655 179 Ho Municipality Volta Municipal 16.553 178 Nabdam District Upper East District 16.545 179	Tema Metropolis	Greater Accra	Metropolitan	18.495	147
La Dade-Kotopon Municipality Greater Accra Municipal 18,249 150 Zabzugu District Northern District 18,189 151 Pru West District Bono East District 18,088 152 Atiwa West District Eastern District 18,069 153 Ekumfi District Central District 17,954 154 Garu District Upper East District 17,945 155 Dormaa Central Municipality Bono Municipal 17,815 156 Dormaa Central Municipality Bono Municipal 17,845 155 Dormaa Central Municipality Bono Municipal 17,734 158 Abaro Ano South East District Ashanti District 17,734 158 Daffiama-Bussie-Issa District Upper West District 17,457 159 Nandom Municipality Upper West Municipal 17,443 160 Nkoranza North District Northern District 17,186 162	Nanton District	Northern	District	18.392	148
Zabzugu District Northern District 18.189 151 Pru West District Bono East District 18.088 152 Atiwa West District Eastern District 18.069 153 Ekumfi District Central District 17.954 154 Garu District Upper East District 17.945 155 Dormaa Central Municipality Bono Municipal 17.815 156 Kwahu South District Eastern District 17.7784 157 Ahafo Ano South East District Ashanti District 17.734 158 Daffiama-Bussie-Issa District Upper West District 17.457 159 Nandom Municipality Upper West Municipal 17.443 160 Nkoranza North District Bono East District 17.220 161 Kpandai District Northern District 17.186 162 Ketu North Municipality Volta Municipal 17.180 163 Asikuma-Odoben	Ada West District	Greater Accra	District	18.336	149
Pru West District Bono East District 18.088 152 Atiwa West District Eastern District 18.069 153 Ekumfi District Central District 17.954 154 Garu District Upper East District 17.945 155 Dormaa Central Municipality Bono Municipal 17.815 156 Kwahu South District Eastern District 17.784 157 Ahafo Ano South East District Ashanti District 17.734 158 Daffiama-Bussie-Issa District Upper West District 17.457 159 Nandom Municipality Upper West Municipal 17.443 160 Nkoranza North District Bono East District 17.220 161 Kpandai District Northern District 17.186 162 Ketu North Municipality Volta Municipal 17.190 163 Asikuma-Odoben-Brakwa District Central District 17.168 164 Ab	La Dade-Kotopon Municipality	Greater Accra	Municipal	18.249	150
Atiwa West District Eastern District 18.069 153 Ekumfi District Central District 17.954 154 Garu District Upper East District 17.945 155 Dormaa Central Municipality Bono Municipal 17.815 156 Kwahu South District Eastern District 17.784 157 Ahafo Ano South East District Ashanti District 17.734 158 Daffiama-Bussie-Issa District Upper West District 17.457 159 Nandom Municipality Upper West Municipal 17.443 160 Nkoranza North District Bono East District 17.220 161 Kyandai District Northern District 17.186 162 Ketu North Municipality Volta Municipal 17.180 163 Asikuma-Odoben-Brakwa District Central District 17.196 164 Aowin Municipality Western North Municipal 17.199 165 Abura-Asebu-Kwamankese District Central District 17.116 166 Saboba District Northern District 17.097 167 Nadowli-Kaleo District Upper West District 17.029 168 Abuakwa South Municipality Eastern Municipal 17.019 169 East Mamprusi Municipality Reatern Municipal 16.895 170 Adansi Asokwa District Ashanti District 16.886 171 Sefwi Akontombra District 16.808 173 Karaga District Northern District 16.808 173 Karaga District Greater Accra District 16.640 176 Mpohor District Western District 16.553 178 Nabdam District Western District 16.553 178	Zabzugu District	Northern	District	18.189	151
Ekumfi District Central District 17.954 154 Garu District Upper East District 17.945 155 Dormaa Central Municipality Bono Municipal 17.815 156 Kwahu South District Eastern District 17.784 157 Ahafo Ano South East District Ashanti District 17.734 158 Daffiama-Bussie-Issa District Upper West District 17.457 159 Nandom Municipality Upper West Municipal 17.443 160 Nkoranza North District Bono East District 17.220 161 Kpandai District Northern District 17.186 162 Ketu North Municipality Volta Municipal 17.180 163 Asikuma-Odoben-Brakwa District Central District 17.168 164 Aowin Municipality Western North Municipal 17.159 165 Abura-Asebu-Kwamankese District Central District 17.097 167 Nadowli-Kaleo District Upper West District 17.029 168 Abuakwa South Municipality Eastern Municipal 17.019 169 East Mamprusi Municipality Eastern Municipal 17.019 169 East Mamprusi Municipality District Ashanti District 16.886 171 Sefwi Akontombra District Western North District 16.804 173 Karaga District Northern District 16.804 174 Ada East District Greater Accra District 16.640 176 Mpohor District Western District 16.553 178 Nabdam District Western District 16.555 175	Pru West District	Bono East	District	18.088	152
Garu District Upper East District 17.945 155 Dormaa Central Municipality Bono Municipal 17.815 156 Kwahu South District Eastern District 17.784 157 Ahafo Ano South East District Ashanti District 17.734 158 Daffiama-Bussie-Issa District Upper West District 17.457 159 Nandom Municipality Upper West Municipal 17.443 160 Nkoranza North District Bono East District 17.220 161 Kpandai District Northern District 17.186 162 Ketu North Municipality Volta Municipal 17.180 163 Asikuma-Odoben-Brakwa District Central District 17.168 164 Aowin Municipality Western North Municipal 17.159 165 Abura-Asebu-Kwamankese District Central District 17.097 167 Nadowli-Kaleo District Northern District 17.099 168 <td>Atiwa West District</td> <td>Eastern</td> <td>District</td> <td>18.069</td> <td>153</td>	Atiwa West District	Eastern	District	18.069	153
Dormaa Central Municipality Bono Municipal 17.815 156 Kwahu South District Eastern District 17.784 157 Ahafo Ano South East District Ashanti District 17.734 158 Daffiama-Bussie-Issa District Upper West District 17.457 159 Nandom Municipality Upper West Municipal 17.443 160 Nkoranza North District Bono East District 17.220 161 Kpandai District Northern District 17.186 162 Ketu North Municipality Volta Municipal 17.180 163 Asikuma-Odoben-Brakwa District Central District 17.168 164 Aowin Municipality Western North Municipal 17.159 165 Abura-Asebu-Kwamankese District Central District 17.016 166 Saboba District Northern District 17.097 167 Nadowli-Kaleo District Upper West District 17.019 169 <	Ekumfi District	Central	District	17.954	154
Kwahu South DistrictEasternDistrict17.784157Ahafo Ano South East DistrictAshantiDistrict17.734158Daffiama-Bussie-Issa DistrictUpper WestDistrict17.457159Nandom MunicipalityUpper WestMunicipal17.443160Nkoranza North DistrictBono EastDistrict17.220161Kpandai DistrictNorthernDistrict17.186162Ketu North MunicipalityVoltaMunicipal17.180163Asikuma-Odoben-Brakwa DistrictCentralDistrict17.168164Aowin MunicipalityWestern NorthMunicipal17.159165Abura-Asebu-Kwamankese DistrictCentralDistrict17.116166Saboba DistrictNorthernDistrict17.097167Nadowli-Kaleo DistrictUpper WestDistrict17.029168Abuakwa South MunicipalityEasternMunicipal17.019169East Mamprusi MunicipalityNorth EastMunicipal16.895170Adansi Asokwa DistrictAshantiDistrict16.886171Sefwi Akontombra DistrictWestern NorthDistrict16.808173Kintampo South DistrictBono EastDistrict16.604174Ada East DistrictGreater AccraDistrict16.640176Mpohor DistrictWesternDistrict16.553178Nabdam DistrictUpper EastDistrict16.545179 </td <td>Garu District</td> <td>Upper East</td> <td>District</td> <td>17.945</td> <td>155</td>	Garu District	Upper East	District	17.945	155
Ahafo Ano South East District Ashanti District 17.734 158 Daffiama-Bussie-Issa District Upper West District 17.457 159 Nandom Municipality Upper West Municipal 17.443 160 Nkoranza North District Bono East District 17.220 161 Kpandai District Northern District 17.186 162 Ketu North Municipality Volta Municipal 17.180 163 Asikuma-Odoben-Brakwa District Central District 17.168 164 Aowin Municipality Western North Municipal 17.159 165 Abura-Asebu-Kwamankese District Central District 17.116 166 Saboba District Northern District 17.097 167 Nadowli-Kaleo District Upper West District 17.029 168 Abuakwa South Municipality Eastern Municipal 17.019 169 East Mamprusi Municipality North East Municipal 16.895 170 Adansi Asokwa District Ashanti District 16.886 171 Sefwi Akontombra District Western North District 16.808 173 Karaga District Northern District 16.804 174 Ada East District Greater Accra District 16.655 175 Sene West District Western District 16.551 177 Ho Municipality Volta Municipal 16.553 178 Nabdam District Upper East District 16.545 179	Dormaa Central Municipality	Bono	Municipal	17.815	156
Daffiama-Bussie-Issa District Upper West District 17.457 159 Nandom Municipality Upper West Municipal 17.443 160 Nkoranza North District Bono East District 17.220 161 Kpandai District Northern District 17.186 162 Ketu North Municipality Volta Municipal 17.180 163 Asikuma-Odoben-Brakwa District Central District 17.168 164 Aowin Municipality Western North Municipal 17.159 165 Abura-Asebu-Kwamankese District Central District 17.116 166 Saboba District Northern District 17.097 167 Nadowli-Kaleo District Upper West District 17.029 168 Abuakwa South Municipality Eastern Municipal 17.019 169 East Mamprusi Municipality Eastern Municipal 16.895 170 Adansi Asokwa District Ashanti District 16.886 171 Sefwi Akontombra District Western North District 16.808 173 Karaga District Northern District 16.804 174 Ada East District Greater Accra District 16.655 175 Sene West District Western District 16.571 177 Ho Municipality Volta Municipal 16.553 178 Nabdam District Upper East District 16.545 179	Kwahu South District	Eastern	District	17.784	157
Nandom Municipality Upper West Municipal 17.443 160 Nkoranza North District Bono East District 17.220 161 Kpandai District Northern District 17.186 162 Ketu North Municipality Volta Municipal 17.180 163 Asikuma-Odoben-Brakwa District Central District 17.168 164 Aowin Municipality Western North Municipal 17.159 165 Abura-Asebu-Kwamankese District Central District 17.116 166 Saboba District Northern District 17.097 167 Nadowli-Kaleo District Upper West District 17.029 168 Abuakwa South Municipality Eastern Municipal 17.019 169 East Mamprusi Municipality North East Municipal 16.895 170 Adansi Asokwa District Ashanti District 16.886 171 Sefwi Akontombra District Western North District 16.808 173 Karaga District Northern District 16.804 174 Ada East District Greater Accra District 16.655 175 Sene West District Western District 16.571 177 Ho Municipality Volta Municipal District 16.545 179	Ahafo Ano South East District	Ashanti	District	17.734	158
Nkoranza North District Bono East District 17.220 161 Kpandai District Northern District 17.186 162 Ketu North Municipality Volta Municipal 17.180 163 Asikuma-Odoben-Brakwa District Central District 17.168 164 Aowin Municipality Western North Municipal 17.159 165 Abura-Asebu-Kwamankese District Central District 17.116 166 Saboba District Northern District 17.097 167 Nadowli-Kaleo District Upper West District 17.097 168 Abuakwa South Municipality Eastern Municipal 17.019 169 East Mamprusi Municipality North East Municipal 16.895 170 Adansi Asokwa District Ashanti District 16.886 171 Sefwi Akontombra District Western North District 16.808 173 Karaga District Northern District 16.804 174 Ada East District Greater Accra District 16.655 175 Sene West District Western District District 16.657 176 Mpohor District Western District District 16.571 177 Ho Municipality Volta Municipal 16.545 179	Daffiama-Bussie-Issa District	Upper West	District	17.457	159
Kpandai DistrictNorthernDistrict17.186162Ketu North MunicipalityVoltaMunicipal17.180163Asikuma-Odoben-Brakwa DistrictCentralDistrict17.168164Aowin MunicipalityWestern NorthMunicipal17.159165Abura-Asebu-Kwamankese DistrictCentralDistrict17.116166Saboba DistrictNorthernDistrict17.097167Nadowli-Kaleo DistrictUpper WestDistrict17.029168Abuakwa South MunicipalityEasternMunicipal17.019169East Mamprusi MunicipalityNorth EastMunicipal16.895170Adansi Asokwa DistrictAshantiDistrict16.886171Sefwi Akontombra DistrictWestern NorthDistrict16.839172Kintampo South DistrictBono EastDistrict16.808173Karaga DistrictNorthernDistrict16.804174Ada East DistrictGreater AccraDistrict16.655175Sene West DistrictBono EastDistrict16.640176Mpohor DistrictWesternDistrict16.553178Nabdam DistrictUpper EastDistrict16.545179	Nandom Municipality	Upper West	Municipal	17.443	160
Ketu North MunicipalityVoltaMunicipal17.180163Asikuma-Odoben-Brakwa DistrictCentralDistrict17.168164Aowin MunicipalityWestern NorthMunicipal17.159165Abura-Asebu-Kwamankese DistrictCentralDistrict17.116166Saboba DistrictNorthernDistrict17.097167Nadowli-Kaleo DistrictUpper WestDistrict17.029168Abuakwa South MunicipalityEasternMunicipal17.019169East Mamprusi MunicipalityNorth EastMunicipal16.895170Adansi Asokwa DistrictAshantiDistrict16.886171Sefwi Akontombra DistrictWestern NorthDistrict16.839172Kintampo South DistrictBono EastDistrict16.808173Karaga DistrictNorthernDistrict16.804174Ada East DistrictGreater AccraDistrict16.655175Sene West DistrictBono EastDistrict16.640176Mpohor DistrictWesternDistrict16.571177Ho MunicipalityVoltaMunicipal16.553178Nabdam DistrictUpper EastDistrict16.545179	Nkoranza North District	Bono East	District	17.220	161
Asikuma-Odoben-Brakwa District Central District 17.168 164 Aowin Municipality Western North Municipal 17.159 165 Abura-Asebu-Kwamankese District Central District 17.116 166 Saboba District Northern District 17.097 167 Nadowli-Kaleo District Upper West District 17.029 168 Abuakwa South Municipality Eastern Municipal 17.019 169 East Mamprusi Municipality North East Municipal 16.895 170 Adansi Asokwa District Ashanti District 16.886 171 Sefwi Akontombra District Western North District 16.839 172 Kintampo South District Bono East District 16.808 173 Karaga District Oreater Accra District 16.655 175 Sene West District Bono East District 16.640 176 Mpohor District Western District 16.571 177 Ho Municipality Volta Municipal 16.553 178 Nabdam District Upper East District 16.545 179	Kpandai District	Northern	District	17.186	162
Aowin Municipality Western North Municipal 17.159 165 Abura-Asebu-Kwamankese District Central District 17.116 166 Saboba District Northern District 17.097 167 Nadowli-Kaleo District Upper West District 17.029 168 Abuakwa South Municipality Eastern Municipal 17.019 169 East Mamprusi Municipality North East Municipal 16.895 170 Adansi Asokwa District Ashanti District 16.886 171 Sefwi Akontombra District Western North District 16.808 173 Karaga District Northern District 16.804 174 Ada East District Creater Accra District 16.655 175 Sene West District Western District 16.571 177 Ho Municipality Volta Municipal 16.553 178 Nabdam District Upper East District 16.545 179	Ketu North Municipality	Volta	Municipal	17.180	163
Abura-Asebu-Kwamankese District Central District 17.116 166 Saboba District Northern District 17.097 167 Nadowli-Kaleo District Upper West District 17.029 168 Abuakwa South Municipality Eastern Municipal 17.019 169 East Mamprusi Municipality North East Municipal 16.895 170 Adansi Asokwa District Ashanti District 16.886 171 Sefwi Akontombra District Western North District 16.839 172 Kintampo South District Bono East District 16.808 173 Karaga District Northern District 16.804 174 Ada East District Greater Accra District 16.640 176 Mpohor District Western District 16.571 177 Ho Municipality Volta Municipal 16.553 178 Nabdam District Upper East District 16.545 179	Asikuma-Odoben-Brakwa District	Central	District	17.168	164
Saboba DistrictNorthernDistrict17.097167Nadowli-Kaleo DistrictUpper WestDistrict17.029168Abuakwa South MunicipalityEasternMunicipal17.019169East Mamprusi MunicipalityNorth EastMunicipal16.895170Adansi Asokwa DistrictAshantiDistrict16.886171Sefwi Akontombra DistrictWestern NorthDistrict16.839172Kintampo South DistrictBono EastDistrict16.808173Karaga DistrictNorthernDistrict16.804174Ada East DistrictGreater AccraDistrict16.655175Sene West DistrictBono EastDistrict16.640176Mpohor DistrictWesternDistrict16.571177Ho MunicipalityVoltaMunicipal16.553178Nabdam DistrictUpper EastDistrict16.545179	Aowin Municipality	Western North	Municipal	17.159	165
Nadowli-Kaleo DistrictUpper WestDistrict17.029168Abuakwa South MunicipalityEasternMunicipal17.019169East Mamprusi MunicipalityNorth EastMunicipal16.895170Adansi Asokwa DistrictAshantiDistrict16.886171Sefwi Akontombra DistrictWestern NorthDistrict16.839172Kintampo South DistrictBono EastDistrict16.808173Karaga DistrictNorthernDistrict16.804174Ada East DistrictGreater AccraDistrict16.655175Sene West DistrictBono EastDistrict16.640176Mpohor DistrictWesternDistrict16.571177Ho MunicipalityVoltaMunicipal16.553178Nabdam DistrictUpper EastDistrict16.545179	Abura-Asebu-Kwamankese District	Central	District	17.116	166
Abuakwa South Municipality Eastern Municipal 17.019 169 East Mamprusi Municipality North East Municipal 16.895 170 Adansi Asokwa District Ashanti District 16.886 171 Sefwi Akontombra District Western North District 16.808 173 Karaga District Northern District 16.804 174 Ada East District Greater Accra District 16.655 175 Sene West District Bono East District District 16.640 176 Mpohor District Western District District 16.571 177 Ho Municipality Volta Municipal 16.553 178 Nabdam District Upper East District 16.545 179	Saboba District	Northern	District	17.097	167
East Mamprusi Municipality North East Municipal 16.895 170 Adansi Asokwa District Ashanti District 16.886 171 Sefwi Akontombra District Western North District 16.839 172 Kintampo South District Bono East District 16.808 173 Karaga District Northern District 16.804 174 Ada East District Greater Accra District 16.655 175 Sene West District Bono East District 16.640 176 Mpohor District Western District 16.571 177 Ho Municipality Volta Municipal 16.553 178 Nabdam District Upper East District 16.545 179	Nadowli-Kaleo District	Upper West	District	17.029	168
Adansi Asokwa District Ashanti District 16.886 171 Sefwi Akontombra District Western North District 16.839 172 Kintampo South District Bono East District 16.808 173 Karaga District Northern District 16.804 174 Ada East District Greater Accra District 16.655 175 Sene West District Bono East District 16.640 176 Mpohor District Western District 16.571 177 Ho Municipality Volta Municipal 16.553 178 Nabdam District Upper East District 16.545 179	Abuakwa South Municipality	Eastern	Municipal	17.019	169
Sefwi Akontombra DistrictWestern NorthDistrict16.839172Kintampo South DistrictBono EastDistrict16.808173Karaga DistrictNorthernDistrict16.804174Ada East DistrictGreater AccraDistrict16.655175Sene West DistrictBono EastDistrict16.640176Mpohor DistrictWesternDistrict16.571177Ho MunicipalityVoltaMunicipal16.553178Nabdam DistrictUpper EastDistrict16.545179	East Mamprusi Municipality	North East	Municipal	16.895	170
Kintampo South DistrictBono EastDistrict16.808173Karaga DistrictNorthernDistrict16.804174Ada East DistrictGreater AccraDistrict16.655175Sene West DistrictBono EastDistrict16.640176Mpohor DistrictWesternDistrict16.571177Ho MunicipalityVoltaMunicipal16.553178Nabdam DistrictUpper EastDistrict16.545179	Adansi Asokwa District	Ashanti	District	16.886	171
Karaga DistrictNorthernDistrict16.804174Ada East DistrictGreater AccraDistrict16.655175Sene West DistrictBono EastDistrict16.640176Mpohor DistrictWesternDistrict16.571177Ho MunicipalityVoltaMunicipal16.553178Nabdam DistrictUpper EastDistrict16.545179	Sefwi Akontombra District	Western North	District	16.839	172
Ada East District Greater Accra District 16.655 175 Sene West District Bono East District 16.640 176 Mpohor District Western District 16.571 177 Ho Municipality Volta Municipal 16.553 178 Nabdam District Upper East District 16.545 179	Kintampo South District	Bono East	District	16.808	173
Sene West DistrictBono EastDistrict16.640176Mpohor DistrictWesternDistrict16.571177Ho MunicipalityVoltaMunicipal16.553178Nabdam DistrictUpper EastDistrict16.545179	Karaga District	Northern	District	16.804	174
Mpohor DistrictWesternDistrict16.571177Ho MunicipalityVoltaMunicipal16.553178Nabdam DistrictUpper EastDistrict16.545179	Ada East District	Greater Accra	District	16.655	175
Ho MunicipalityVoltaMunicipal16.553178Nabdam DistrictUpper EastDistrict16.545179	Sene West District	Bono East	District	16.640	176
Nabdam District Upper East District 16.545 179	Mpohor District	Western	District	16.571	177
	Ho Municipality	Volta	Municipal	16.553	178
Akatsi North District Volta District 16.502 180	Nabdam District	Upper East	District	16.545	179
	Akatsi North District	Volta	District	16.502	180

	Education			
Name	Region	Description	Score	Ranking
Suame Municipality	Ashanti	Municipal	16.335	181
South Dayi District	Volta	District	16.319	182
Ayawaso Central Municipality	Greater Accra	Municipal	16.191	183
Asene-Manso-Akroso District	Eastern	District	15.984	184
Sekyere Central District	Ashanti	District	15.931	185
Builsa North District	Upper East	District	15.875	186
Ajumako-Enyan-Essiam District	Central	District	15.724	187
Dormaa West District	Bono	District	15.719	188
Sekyere Kumawu District	Ashanti	District	15.583	189
Fanteakwa South District	Eastern	District	15.536	190
Asunafo South District	Ahafo	District	15.438	191
Wa West District	Upper West	District	15.421	192
Amansie Central District	Ashanti	District	15.392	193
Asuogyaman District	Eastern	District	15.392	194
Binduri District	Upper East	District	15.357	195
Wa East District	Upper West	District	15.192	196
Birim North District	Eastern	District	15.175	197
Upper Manya Krobo District	Eastern	District	15.110	198
Abuakwa North Municipality	Eastern	Municipal	15.064	199
Gomoa West District	Central	District	14.985	200
Ayensuano District	Eastern	District	14.910	201
Ahafo Ano North Municipality	Ashanti	Municipal	14.811	202
Ahafo Ano South-West District	Ashanti	District	14.708	203
Talensi District	Upper East	District	14.697	204
Tempane District	Upper East	District	14.673	205
West Akim Municipality	Eastern	Municipal	14.603	206
Builsa South District	Upper East	District	14.437	207
Sekyere Afram Plains District	Ashanti	District	14.120	208
Ablekuma North Municipality	Greater Accra	Municipal	14.041	209
Krachi Nchumuru District	Oti	District	13.940	210
Kassena Nankana Municipality	Upper East	Municipal	13.935	211
Tatale-Sanguli District	Northern	District	13.894	212
Fanteakwa North District	Eastern	District	13.866	213
Anloga District	Volta	District	13.695	214
Upper West Akim District	Eastern	District	13.665	215
Denkyembour District	Eastern	District	13.632	216
North-East Gonja District	Savannah	District	13.573	217
Nkwanta South Municipality	Oti	Municipal	13.337	218
Central Gonja District	Savannah	District	13.253	219
Lawra Municipality	Upper West	Municipal	13.194	220
North Dayi District	Volta	District	13.102	221

	Education			
Name	Region	Description	Score	Ranking
Akyemansa District	Eastern	District	13.022	222
Lambussie District	Upper West	District	12.928	223
Ga South Municipality	Greater Accra	Municipal	12.918	224
Sekondi-Takoradi Metropolis	Western	Metropolitan	12.699	225
Old Tafo Municipality	Ashanti	Municipal	12.573	226
Mamprugu-Moagduri District	North East	District	12.557	227
Akatsi South District	Volta	District	12.192	228
Kumasi Metropolis	Ashanti	Metropolitan	11.960	229
Mion District	Northern	District	11.807	230
Krachi East Municipality	Oti	Municipal	11.719	231
Ho West District	Volta	District	11.640	232
Jomoro Municipality	Western	Municipal	11.234	233
Kwahu East District	Eastern	District	11.093	234
East Gonja Municipality	Savannah	Municipal	11.065	235
Accra Metropolis	Greater Accra	Metropolitan	10.977	236
Sene East District	Bono East	District	10.545	237
Okere District	Eastern	District	10.278	238
Effia-Kwesimintsim Municipality	Western	Municipal	10.175	239
Adaklu District	Volta	District	10.117	240
Oforikrom Municipality	Ashanti	Municipal	10.089	241
Yunyoo-Nansuan District	North East	District	9.814	242
Achiase District	Eastern	District	9.651	243
Birim South District	Eastern	District	9.426	244
North Gonja District	Savannah	District	9.411	245
Okaikwei North Municipality	Greater Accra	Municipal	8.938	246
Gushiegu Municipality	Northern	Municipal	8.773	247
Ayawaso East District	Greater Accra	District	8.512	248
Gomoa Central Municipality	Central	Municipal	8.147	249
Asokore Mampong Municipality	Ashanti	Municipal	7.837	250
Afadzato South District	Volta	District	7.745	251
Jirapa Municipality	Upper West	Municipal	7.686	252
Sawla-Tuna-Kalba District	Savannah	District	7.486	253
Hohoe Municipality	Volta	Municipal	7.291	254
Ablekuma Central Municipality	Greater Accra	Municipal	7.241	255
Korle-Klottey Municipality	Greater Accra	Municipal	7.094	256
Kwadaso Municipality	Ashanti	Municipal	6.725	257
Akrofuom District	Ashanti	District	5.466	258
Kwahu Afram Plains South District	Eastern	District	4.823	259
Kwahu Afram Plains North District	Eastern	District	3.996	260
Ayawaso North Municipality	Greater Accra	Municipal	3.521	261

	Health			
Name	Region	Description	Score	Ranking
Tema Metropolis	Greater Accra	Metropolitan	100.000	1
Ayawaso East District	Greater Accra	District	100.000	1
Asutifi South District	Ahafo	District	100.000	1
Ayawaso North Municipality	Greater Accra	Municipal	100.000	1
Birim Central Municipality	Eastern	Municipal	100.000	1
Chereponi District	North East	District	100.000	1
Korle-Klottey Municipality	Greater Accra	Municipal	100.000	1
Kumasi Metropolis	Ashanti	Metropolitan	99.726	8
Obuasi East District	Ashanti	District	98.779	9
Bawku Municipality	Upper East	Municipal	98.458	10
New Juaben South Municipality	Eastern	Municipal	98.046	11
Ashaiman Municipality	Greater Accra	Municipal	96.830	12
Agona West Municipality	Central	Municipal	96.813	13
Nsawam Adoagyiri Municipality	Eastern	Municipal	96.761	14
Accra Metropolis	Greater Accra	Metropolitan	96.693	15
Effutu Municipality	Central	Municipal	96.219	16
Ellembele District	Western	District	95.779	17
Sissala East Municipality	Upper West	Municipal	95.212	18
Yunyoo-Nansuan District	North East	District	93.991	19
Bunkpurugu-Nakpanduri District	North East	District	93.922	20
Pusiga District	Upper East	District	93.890	21
Kwahu South District	Eastern	District	92.849	22
Offinso South Municipality	Ashanti	Municipal	92.784	23
Bolgatanga Municipality	Upper East	Municipal	92.077	24
Denkyembour District	Eastern	District	91.968	25
Kpandai District	Northern	District	91.633	26
West Mamprusi Municipality	North East	Municipal	91.409	27
Shai-Osudoku District	Greater Accra	District	90.606	28
Keta Municipality	Volta	Municipal	90.497	29
Techiman South Municipality	Bono East	Municipal	90.375	30
Awutu Senya East Municipality	Central	Municipal	90.265	31
Ayawaso West Municipality	Greater Accra	Municipal	89.081	32
Sunyani Municipality	Bono	Municipal	88.714	33
Jaman South Municipality	Bono	Municipal	87.776	34
Old Tafo Municipality	Ashanti	Municipal	87.522	35
Upper Dekyira East Municipality	Central	Municipal	87.058	36
Nkoranza South Municipality	Bono East	Municipal	86.735	37
Assin Fosu Municipality	Central	Municipal	86.684	38
Wa Municipality	Upper West	Municipal	86.643	39
Saboba District	Northern	District	85.139	40
Cape Coast Metropolis	Central	Metropolitan	84.936	41

Health					
Name	Region	Description	Score	Ranking	
Berekum East Municipality	Bono	Municipal	84.782	42	
Asante Akim North District	Ashanti	District	84.521	43	
Nanumba North Municipality	Northern	Municipal	84.287	44	
Talensi District	Upper East	District	83.968	45	
Mamprugu-Moagduri District	North East	District	83.961	46	
Krachi West District	Oti	District	83.917	47	
Biakoye Nkonya District	Oti	District	83.882	48	
Atiwa East District	Eastern	District	83.719	49	
Nandom Municipality	Upper West	Municipal	82.871	50	
Bongo District	Upper East	District	82.812	51	
Juaboso District	Western North	District	82.518	52	
Bole District	Savannah	District	82.516	53	
Tatale-Sanguli District	Northern	District	82.502	54	
Pru East District	Bono East	District	82.498	55	
Lower Manya Krobo District	Eastern	District	82.424	56	
Ajumako-Enyan-Essiam District	Central	District	82.172	57	
Ejisu Municipality	Ashanti	Municipal	81.976	58	
Tempane District	Upper East	District	81.911	59	
Wassa Amenfi West Municipality	Western	Municipal	81.566	60	
Tarkwa-Nsuaem Municipality	Western	Municipal	81.378	61	
Sekyere East District	Ashanti	District	81.314	62	
Amansie South District	Ashanti	District	80.696	63	
North Tongu District	Volta	District	80.578	64	
Dormaa West District	Bono	District	80.164	65	
Wenchi Municipality	Bono	Municipal	80.118	66	
East Mamprusi Municipality	North East	Municipal	79.620	67	
Kintampo North Municipality	Bono East	Municipal	79.533	68	
Gushiegu Municipality	Northern	Municipal	79.517	69	
Atwima Nwabiagya Municipality	Ashanti	Municipal	79.483	70	
Adansi North District	Ashanti	District	79.367	71	
Builsa South District	Upper East	District	79.323	72	
Kpando Municipality	Volta	Municipal	79.006	73	
Sekondi-Takoradi Metropolis	Western	Metropolitan	78.954	74	
Garu District	Upper East	District	78.626	75	
Bawku West District	Upper East	District	78.261	76	
Bia West District	Western North	District	78.153	77	
Sene West District	Bono East	District	77.903	78	
Kwahu Afram Plains North District	Eastern	District	77.516	79	
Nanumba South District	Northern	District	77.293	80	
Nadowli-Kaleo District	Upper West	District	76.929	81	
Ada East District	Greater Accra	District	76.730	82	

Name Region Description Score Ranking Bibliani-Ahwiso-Bekwai Municipality Western North Municipal 76.576 83 Asikuma-Odoben-Brakwa District Central District 76.284 85 Ejura Sekyedumase District Ashanti District 75.936 86 Sefwi-Wiawso Municipality Western North Municipal 75.936 86 Sefwi-Wiawso Municipality Central Municipal 75.931 88 Mfantsiman Municipality Northern Municipal 75.693 88 Sagnerigu Municipality Ashanti Municipal 75.693 88 Mampong Municipality Ashanti Municipal 75.693 99 West Conja Municipality Savannah Municipal 75.588 90 West Conja Municipality Anharten District 75.095 93 Kumbung District Northern District 75.005 93 Jirapa Municipality Aharfo Municipal 74.288 95		Health			
Bibliani-Ahwiaso-Bekwai Municipality Western North Municipal 76.576 83 Asikuma-Odoben-Brakwa District Central District 76.350 84 Asunafo North Municipality Ahafo Municipal 76.284 85 Ejura Sekyedumase District Ashanti District 75.936 86 Sefwi-Wiawso Municipality Western North Municipal 75.936 86 Sefwi-Wiawso Municipality Central Municipal 75.699 88 Sagnerigu Municipality Northern Municipal 75.693 89 Mampong Municipality Savannah Municipal 75.563 91 West Conja Municipality Savannah Municipal 75.565 91 Kumbungu District Northern District 75.095 93 Jirapa Municipality Ahafo Municipal 74.288 95 Municipal Ostrict Ahafo Municipal 74.288 95 Abuakwa North Municipality Eastern Municipal 73.803 96 </th <th>Name</th> <th></th> <th>Description</th> <th>Score</th> <th>Ranking</th>	Name		Description	Score	Ranking
Asikuma-Odoben-Brakwa District Central District 76,350 84 Asunafo North Municipality Ahafo Municipal 76,284 85 Ejura Sekyedumase District Ashanti District 75,936 86 Sefwi-Wiawso Municipality Western North Municipal 75,639 88 Sagnerigu Municipality Central Municipal 75,639 89 Mampong Municipality Ashanti Municipal 75,588 90 West Gonja Municipality Ashanti Municipal 75,586 90 West Gonja Municipality Savannah Municipal 75,586 90 West Gonja Municipality Savannah Municipal 75,586 91 Kumbungu District Northern District 75,095 93 Jirapa Municipality Ashanti Municipal 74,691 94 Tano North Municipality Ashant Municipal 74,691 94 Tano South Municipality Greater Accra Municipal 73,380 96 <t< td=""><td></td><td></td><td></td><td>76.576</td><td></td></t<>				76.576	
Ejura Sekyedumase District Ashanti District 75,936 86 Sefwi-Wiawso Municipality Western North Municipal 75,841 87 Mfantsiman Municipality Central Municipal 75,693 88 Sagnerigu Municipality Ashanti Municipal 75,598 90 West Gonja Municipality Ashanti Municipal 75,598 90 West Gonja Municipality Savannah Municipal 75,598 91 Kumbungu District Northern District 75,203 92 Mion District Northern District 75,095 93 Jirapa Municipality Ahafo Municipal 74,699 94 Tano North Municipality Eastern Municipal 74,288 95 Abuakwa North Municipality Eastern Municipal 73,803 96 Obramae East District Bono District 73,480 97 Wa West District Upper West District 73,293 98 Okaidawi North		Central	District	76.350	84
Sefwi-Wiawso Municipality Western North Municipal 75.841 87 Mfantsiman Municipality Central Municipal 75.659 88 Sagnerigu Municipality Northern Municipal 75.659 89 Mampong Municipality Ashanti Municipal 75.588 90 West Gonja Municipality Savannah Municipal 75.588 91 Kumbungu District Northern District 75.203 92 Mion District Northern District 75.995 93 Jirapa Municipality Upper West Municipal 74.288 95 Abuakwa North Municipality Eastern Municipal 73.803 96 Dormaa East District Bono District 73.480 97 Wa West District Upper West District 73.293 98 Okaikwei North Municipality Ahafo Municipal 73.509 99 Jamoth Municipality Ahafo Municipal 73.550 100 Krachi Nchumuru Di	Asunafo North Municipality	Ahafo	Municipal	76.284	85
Mfantsiman Municipality Central Municipal 75.659 88 Sagnerigu Municipality Northern Municipal 75.623 89 Mampong Municipality Ashanti Municipal 75.623 89 West Gonja Municipality Savannah Municipal 75.356 91 Kumbungu District Northern District 75.095 93 Mion District Northern District 75.095 93 Jirapa Municipality Upper West Municipal 74.691 94 Tano North Municipality Eastern Municipal 74.691 94 Abuakwa North Municipality Eastern Municipal 73.803 96 Dormaa East District Upper West District 73.293 98 Okaikwei North Municipality Greater Accra Municipal 73.209 99 Tano South Municipality Ahafo Municipal 72.432 102 Juaben Municipality Ashanti Municipal 72.432 102 Yescal	Ejura Sekyedumase District	Ashanti	District	75.936	86
Sagnerigu Municipality Northern Municipal 75.623 89 Mampong Municipality Ashanti Municipal 75.588 90 West Gonja Municipality Savannah Municipal 75.586 91 Kumbungu District Northern District 75.203 92 Mion District Northern District 75.095 93 Mion District Northern District 75.095 93 Jirapa Municipality Upper West Municipal 74.698 95 Abuakwa North Municipality Eastern Municipal 73.803 96 Dormae East District Bono District 73.480 97 Wa West District Upper West District 73.293 98 Okaikwei North Municipality Ahafo Municipal 73.209 99 Tamale Metropolis Northern Metropolitan 72.432 100 Tamale Metropolis Northern Metropolitan 72.432 101 Juaben Municipality	Sefwi-Wiawso Municipality	Western North	Municipal	75.841	87
Mampong Municipality Ashanti Municipal 75.588 90 West Gonja Municipality Savannah Municipal 75.356 91 Kumbungu District Northern District 75.203 92 Mion District Northern District 75.095 93 Jirapa Municipality Upper West Municipal 74.691 93 Jirapa Municipality Ahafo Municipal 74.691 95 Abuakwa North Municipality Eastern Municipal 73.803 96 Dormaa East District Upper West District 73.480 97 Wa West District Upper West District 73.293 98 Okaikwei North Municipality Greater Accra Municipal 73.293 99 Tano South Municipality Ahafo Municipal 73.252 100 Tanale Metropolis Northern Metropolitan 72.432 101 Juaben Municipality Ashanti Municipal 72.432 102 Krachi Nchumuru Di	Mfantsiman Municipality	Central	Municipal	75.659	88
West Gonja Municipality Savannah Municipal 75.356 91 Kumbungu District Northern District 75.203 92 Mion District Northern District 75.203 92 Mion District Northern District 75.095 93 Jirapa Municipality Upper West Municipal 74.691 94 Tano North Municipality Eastern Municipal 74.288 95 Abuakwa North Municipality Bono District 73.803 96 Dormae East District Bono District 73.293 98 Okaikwei North Municipality Greater Accra Municipal 73.209 99 Tano South Municipality Ahafo Municipal 73.236 100 Tamale Metropolis Northern Metropolitan 72.432 101 Juaben Municipality Ashanti Municipal 72.432 102 Krachi Nchumuru District Oti District 72.380 103 Jomoro Municipality	Sagnerigu Municipality	Northern	Municipal	75.623	89
Kumbungu District Northern District 75.203 92 Mion District Northern District 75.095 93 Jirapa Municipality Upper West Municipal 74.691 94 Tano North Municipality Ahafo Municipal 74.288 95 Abuakwa North Municipality Eastern Municipal 73.803 96 Dormaa East District Upper West District 73.803 96 Okaikwei North Municipality Greater Accra Municipal 73.293 98 Okaikwei North Municipality Ahafo Municipal 73.209 99 Tano South Municipality Ahafo Municipal 73.356 100 Tamale Metropolis Northern Metropolitan 72.432 101 Juaben Municipality Ashanti Municipal 72.432 102 Krachi Nchumuru District Oti District 72.380 103 Jomoro Municipality Ashanti Municipal 70.093 106 Savelugu Mu	Mampong Municipality	Ashanti	Municipal	75.588	90
Mion District Northern District 75.095 93 Jirapa Municipality Upper West Municipal 74.691 94 Tano North Municipality Ahafo Municipal 74.288 95 Abuakwa North Municipality Eastern Municipal 73.803 96 Dormae East District Bono District 73.480 97 Wa West District Upper West District 73.293 98 Okaikwei North Municipality Greater Accra Municipal 73.293 98 Okaikwei North Municipality Ahafo Municipal 73.256 190 Tano South Municipality Ahafo Municipal 73.252 100 Tamale Metropolis Northern Metropolitan 72.432 101 Juaben Municipality Ashanti Municipal 72.432 102 Krachi Nchumuru District Oti District 72.380 103 Jomoro Municipality Western Municipal 71.643 105 Savelugu Munici	West Gonja Municipality	Savannah	Municipal	75.356	91
Jirapa Municipality Upper West Municipal 74.691 94 Tano North Municipality Ahafo Municipal 74.288 95 Abuakwa North Municipality Eastern Municipal 73.803 96 Dormaa East District Bono District 73.480 97 Wa West District Upper West District 73.293 98 Okaikwei North Municipality Greater Accra Municipal 73.293 98 Tano South Municipality Ahafo Municipal 73.506 100 Tamale Metropolis Northern Metropolitan 72.432 101 Juaben Municipality Ashanti Municipal 72.432 102 Krachi Nchumuru District Oti District 72.380 103 Jomoro Municipality Western Municipal 72.085 104 Asante Akim South Municipality Ashanti Municipal 70.899 106 Builsa North District Upper East District 70.884 107 <td< td=""><td>Kumbungu District</td><td>Northern</td><td>District</td><td>75.203</td><td>92</td></td<>	Kumbungu District	Northern	District	75.203	92
Tano North Municipality Ahafo Municipal 74.288 95 Abuakwa North Municipality Eastern Municipal 73.803 96 Dormaa East District Bono District 73.480 97 Wa West District Upper West District 73.293 98 Okaikwei North Municipality Creater Accra Municipal 73.209 99 Tano South Municipality Ahafo Municipal 73.209 99 Tano South Municipality Ahafo Municipal 73.56 100 Tamale Metropolis Northern Metropolitan 72.432 101 Juaben Municipality Ashanti Municipal 72.432 102 Krachi Nchumuru District Oti District 72.380 103 Jomoro Municipality Western Municipal 72.005 104 Asante Akim South Municipality Northern Municipal 70.899 106 Builsa North District Upper East District 70.828 108	Mion District	Northern	District	75.095	93
Abuakwa North Municipality Eastern Municipal 73.803 96 Dormaa East District Bono District 73.480 97 Wa West District Upper West District 73.293 98 Okaikwei North Municipality Greater Accra Municipal 73.209 99 Tano South Municipality Ahafo Municipal 73.156 100 Tamale Metropolis Northern Metropolitan 72.432 101 Juaben Municipality Ashanti Municipal 72.432 102 Krachi Nchumuru District Oti District 72.830 103 Jomoro Municipality Western Municipal 72.432 102 Asante Akim South Municipality Ashanti Municipal 70.63 105 Savelugu Municipality Northern Municipal 70.899 106 Builsa North District Upper East District 70.884 107 Shama District Western District 70.628 108 Nkwant	Jirapa Municipality	Upper West	Municipal	74.691	94
Dormaa East District Bono District 73,480 97 Wa West District Upper West District 73,293 98 Okaikwei North Municipality Greater Accra Municipal 73,209 99 Tano South Municipality Ahafo Municipal 73,156 100 Tamale Metropolis Northern Metropolitan 72,432 101 Juaben Municipality Ashanti Municipal 72,432 102 Krachi Nchumuru District Oti District 72,380 103 Jomoro Municipality Western Municipal 72,632 102 Asante Akim South Municipality Ashanti Municipal 70.005 104 Asante Akim South Municipality Northern Municipal 70.899 106 Builsa North District Upper East District 70.884 107 Shama District Western District 70.828 108 Nkwanta South Municipality Oti Municipal 70.707 109 <td< td=""><td>Tano North Municipality</td><td>Ahafo</td><td>Municipal</td><td>74.288</td><td>95</td></td<>	Tano North Municipality	Ahafo	Municipal	74.288	95
Wa West District Upper West District 73.293 98 Okaikwei North Municipality Greater Accra Municipal 73.209 99 Tano South Municipality Ahafo Municipal 73.156 100 Tamale Metropolis Northern Metropolitan 72.432 101 Juaben Municipality Ashanti Municipal 72.432 102 Krachi Nchumuru District Oti District 72.380 103 Jomoro Municipality Western Municipal 72.005 104 Asante Akim South Municipality Ashanti Municipal 71.643 105 Savelugu Municipality Northern Municipal 70.899 106 Builsa North District Upper East District 70.899 106 Builsa North District Western District 70.828 108 Nkwanta South Municipality Oti Municipal 70.707 109 Birim North District Eastern District 70.509 111 <	Abuakwa North Municipality	Eastern	Municipal	73.803	96
Okaikwei North MunicipalityGreater AccraMunicipal73.20999Tano South MunicipalityAhafoMunicipal73.156100Tamale MetropolisNorthernMetropolitan72.432101Juaben MunicipalityAshantiMunicipal72.432102Krachi Nchumuru DistrictOtiDistrict72.380103Jomoro MunicipalityWesternMunicipal72.005104Asante Akim South MunicipalityAshantiMunicipal71.643105Savelugu MunicipalityNorthernMunicipal70.899106Builsa North DistrictUpper EastDistrict70.884107Shama DistrictWesternDistrict70.828108Nkwanta South MunicipalityOtiMunicipal70.707109Birim North DistrictEasternDistrict70.663110Daffiama-Bussie-Issa DistrictUpper WestDistrict70.509111Offinso North DistrictAshantiDistrict70.303112East Gonja MunicipalitySavannahMunicipal70.112113Bekwai Asante MunicipalityAshantiMunicipal70.075115Ahanta West MunicipalityEasternMunicipal70.040116Kwahu West MunicipalityEasternMunicipal69.954117Sekyere South DistrictAshantiDistrict69.619118Tolon DistrictNorthernDistrict69.451119Twifo	Dormaa East District	Bono	District	73.480	97
Tano South Municipality Ahafo Municipal 73.156 100 Tamale Metropolis Northern Metropolitan 72.432 101 Juaben Municipality Ashanti Municipal 72.432 102 Krachi Nchumuru District Oti District 72.380 103 Jomoro Municipality Western Municipal 72.005 104 Asante Akim South Municipality Ashanti Municipal 71.643 105 Savelugu Municipality Northern Municipal 70.899 106 Builsa North District Upper East District 70.884 107 Shama District Western District 70.828 108 Nkwanta South Municipality Oti Municipal 70.707 109 Birim North District Eastern District 70.663 110 Daffiama-Bussie-Issa District Upper West District 70.509 111 Offinso North District Ashanti District 70.303 112 East Gonja Municipality Savannah Municipal 70.107 114 Abuakwa South Municipality Eastern Municipal 70.075 115 Ahanta West Municipality Eastern Municipal 70.040 116 Kwahu West Municipality Eastern Municipal 70.040 116 Kwahu West Municipality Eastern Municipal 70.040 116 Kwahu West Municipality Eastern Municipal 70.040 117 Sekyere South District Ashanti District 69.619 118 Tolon District Northern District 69.451 119 Twifo Ati-Morkwa District Central District 68.498 120 Dormaa Central Municipality Bono Municipal 68.454 121	Wa West District	Upper West	District	73.293	98
Tamale MetropolisNorthernMetropolitan72.432101Juaben MunicipalityAshantiMunicipal72.432102Krachi Nchumuru DistrictOtiDistrict72.380103Jomoro MunicipalityWesternMunicipal72.005104Asante Akim South MunicipalityAshantiMunicipal71.643105Savelugu MunicipalityNorthernMunicipal70.899106Builsa North DistrictUpper EastDistrict70.884107Shama DistrictWesternDistrict70.828108Nkwanta South MunicipalityOtiMunicipal70.707109Birim North DistrictEasternDistrict70.663110Daffiama-Bussie-Issa DistrictUpper WestDistrict70.509111Offinso North DistrictAshantiDistrict70.303112East Gonja MunicipalitySavannahMunicipal70.112113Bekwai Asante MunicipalityAshantiMunicipal70.075115Ahanta West MunicipalityEasternMunicipal70.040116Kwahu West MunicipalityEasternMunicipal69.954117Sekyere South DistrictAshantiDistrict69.619118Tolon DistrictNorthernDistrict69.451119Twifo Ati-Morkwa DistrictCentralDistrict68.498120Dormaa Central MunicipalityAshantiMunicipal68.458121	Okaikwei North Municipality	Greater Accra	Municipal	73.209	99
Number Municipality Ashanti Municipal 72.432 102 Krachi Nchumuru District Oti District 72.380 103 Jomoro Municipality Western Municipal 72.005 104 Asante Akim South Municipality Ashanti Municipal 71.643 105 Savelugu Municipality Northern Municipal 70.899 106 Builsa North District Upper East District 70.884 107 Shama District Western District 70.828 108 Nkwanta South Municipality Oti Municipal 70.707 109 Birim North District Eastern District 70.663 110 Daffiama-Bussie-Issa District Upper West District 70.509 111 Offinso North District Ashanti District 70.303 112 East Gonja Municipality Savannah Municipal 70.112 113 Bekwai Asante Municipality Ashanti Municipal 70.075 115 Ahanta West Municipality Eastern Municipal 70.040 116 Kwahu West Municipal 70.040 116 Kwahu W	Tano South Municipality	Ahafo	Municipal	73.156	100
Krachi Nchumuru District Oti District 72.380 103 Jomoro Municipality Western Municipal 72.005 104 Asante Akim South Municipality Ashanti Municipal 71.643 105 Savelugu Municipality Northern Municipal 70.899 106 Builsa North District Upper East District 70.884 107 Shama District Western District 70.828 108 Nkwanta South Municipality Oti Municipal 70.707 109 Birim North District Eastern District 70.663 110 Daffiama-Bussie-Issa District Upper West District 70.509 111 Offinso North District Ashanti District 70.303 112 East Gonja Municipality Savannah Municipal 70.112 113 Bekwai Asante Municipality Savannah Municipal 70.107 114 Abuakwa South Municipality Eastern Municipal 70.075 115 Ahanta West Municipality Eastern Municipal 70.040 116 Kwahu West Municipality Eastern Municipal 69.954 117 Sekyere South District Ashanti District 69.619 118 Tolon District Northern District 68.498 120 Dormaa Central Municipality Bono Municipal 68.424 122	Tamale Metropolis	Northern	Metropolitan	72.432	101
Asante Akim South Municipality Ashanti	Juaben Municipality	Ashanti	Municipal	72.432	102
Asante Akim South Municipality Ashanti Municipal 71.643 105 Savelugu Municipality Northern Municipal 70.899 106 Builsa North District Upper East District 70.884 107 Shama District Western District 70.828 108 Nkwanta South Municipality Oti Municipal 70.707 109 Birim North District Eastern District 70.663 110 Daffiama-Bussie-Issa District Upper West District 70.509 111 Offinso North District Ashanti District 70.303 112 East Gonja Municipality Savannah Municipal 70.112 113 Bekwai Asante Municipality Ashanti Municipal 70.107 114 Abuakwa South Municipality Eastern Municipal 70.075 115 Ahanta West Municipality Eastern Municipal 70.040 116 Kwahu West Municipality Eastern Municipal 70.040 116 Kwahu West Municipality Eastern Municipal 70.040 116 Kwahu West Municipality Eastern Municipal 70.040 117 Sekyere South District Ashanti District 69.619 118 Tolon District Northern District 69.451 119 Twifo Ati-Morkwa District Central District 68.498 120 Dormaa Central Municipality Ashanti Municipal 68.458 121	Krachi Nchumuru District	Oti	District	72.380	103
Savelugu MunicipalityNorthernMunicipal70.899106Builsa North DistrictUpper EastDistrict70.884107Shama DistrictWesternDistrict70.828108Nkwanta South MunicipalityOtiMunicipal70.707109Birim North DistrictEasternDistrict70.663110Daffiama-Bussie-Issa DistrictUpper WestDistrict70.509111Offinso North DistrictAshantiDistrict70.303112East Gonja MunicipalitySavannahMunicipal70.112113Bekwai Asante MunicipalityAshantiMunicipal70.107114Abuakwa South MunicipalityEasternMunicipal70.075115Ahanta West MunicipalityWesternMunicipal70.040116Kwahu West MunicipalityEasternMunicipal69.954117Sekyere South DistrictAshantiDistrict69.619118Tolon DistrictNorthernDistrict69.451119Twifo Ati-Morkwa DistrictCentralDistrict68.498120Dormaa Central MunicipalityBonoMunicipal68.458121Asante Akim Central MunicipalityAshantiMunicipal68.424122	Jomoro Municipality	Western	Municipal	72.005	104
Builsa North District Upper East District 70.884 107 Shama District Western District 70.828 108 Nkwanta South Municipality Oti Municipal 70.707 109 Birim North District Eastern District 70.663 110 Daffiama-Bussie-Issa District Upper West District 70.509 111 Offinso North District Ashanti District 70.303 112 East Gonja Municipality Savannah Municipal 70.112 113 Bekwai Asante Municipality Ashanti Municipal 70.107 114 Abuakwa South Municipality Eastern Municipal 70.075 115 Ahanta West Municipality Western Municipal 70.040 116 Kwahu West Municipality Eastern Municipal 69.954 117 Sekyere South District Ashanti District 69.619 118 Tolon District Northern District 69.451 119 Twifo Ati-Morkwa District Central District 68.498 120 Dormaa Central Municipality Bono Municipal 68.454 121 Asante Akim Central Municipality Municipal Municipal 68.424 122	Asante Akim South Municipality	Ashanti	Municipal	71.643	105
Shama District Western District 70.828 108 Nkwanta South Municipality Oti Municipal 70.707 109 Birim North District Eastern District 70.663 110 Daffiama-Bussie-Issa District Upper West District 70.509 111 Offinso North District Ashanti District 70.303 112 East Gonja Municipality Savannah Municipal 70.112 113 Bekwai Asante Municipality Ashanti Municipal 70.107 114 Abuakwa South Municipality Eastern Municipal 70.075 115 Ahanta West Municipality Western Municipal 70.040 116 Kwahu West Municipality Eastern Municipal 69.954 117 Sekyere South District Ashanti District 69.619 118 Tolon District Northern District 69.451 119 Twifo Ati-Morkwa District Central District 68.498 120 Dormaa Central Municipality Bono Municipal 68.454 121 Asante Akim Central Municipality Ashanti Municipal 68.424 122	Savelugu Municipality	Northern	Municipal	70.899	106
Nkwanta South Municipality Oti Municipal 70.707 109 Birim North District Eastern District 70.663 110 Daffiama-Bussie-Issa District Upper West District 70.509 111 Offinso North District Ashanti District 70.303 112 East Gonja Municipality Savannah Municipal 70.112 113 Bekwai Asante Municipality Ashanti Municipal 70.107 114 Abuakwa South Municipality Eastern Municipal 70.075 115 Ahanta West Municipality Western Municipal 70.040 116 Kwahu West Municipality Eastern Municipal 69.954 117 Sekyere South District Ashanti District 69.619 118 Tolon District Northern District 69.451 119 Twifo Ati-Morkwa District Central District 68.498 120 Dormaa Central Municipality Bono Municipal 68.458 121 Asante Akim Central Municipality Ashanti Municipal 68.454 122	Builsa North District	Upper East	District	70.884	107
Birim North District Eastern District 70.663 110 Daffiama-Bussie-Issa District Upper West District 70.509 111 Offinso North District Ashanti District 70.303 112 East Gonja Municipality Savannah Municipal 70.112 113 Bekwai Asante Municipality Ashanti Municipal 70.107 114 Abuakwa South Municipality Eastern Municipal 70.075 115 Ahanta West Municipality Western Municipal 70.040 116 Kwahu West Municipality Eastern Municipal 69.954 117 Sekyere South District Ashanti District 69.619 118 Tolon District Northern District 69.451 119 Twifo Ati-Morkwa District Central District 68.498 120 Dormaa Central Municipality Bono Municipal 68.458 121 Asante Akim Central Municipality Ashanti Municipal 68.424 122	Shama District	Western	District	70.828	108
Daffiama-Bussie-Issa DistrictUpper WestDistrict70.509111Offinso North DistrictAshantiDistrict70.303112East Gonja MunicipalitySavannahMunicipal70.112113Bekwai Asante MunicipalityAshantiMunicipal70.107114Abuakwa South MunicipalityEasternMunicipal70.075115Ahanta West MunicipalityWesternMunicipal70.040116Kwahu West MunicipalityEasternMunicipal69.954117Sekyere South DistrictAshantiDistrict69.619118Tolon DistrictNorthernDistrict69.451119Twifo Ati-Morkwa DistrictCentralDistrict68.498120Dormaa Central MunicipalityBonoMunicipal68.458121Asante Akim Central MunicipalityAshantiMunicipal68.424122	Nkwanta South Municipality	Oti	Municipal	70.707	109
Offinso North District Ashanti District 70.303 112 East Gonja Municipality Savannah Municipal 70.112 113 Bekwai Asante Municipality Ashanti Municipal 70.107 114 Abuakwa South Municipality Eastern Municipal 70.075 115 Ahanta West Municipality Western Municipal 70.040 116 Kwahu West Municipality Eastern Municipal 69.954 117 Sekyere South District Ashanti District 69.619 118 Tolon District Northern District 69.451 119 Twifo Ati-Morkwa District Central District 68.498 120 Dormaa Central Municipality Bono Municipal 68.458 121 Asante Akim Central Municipality Ashanti Municipal 68.424 122	Birim North District	Eastern	District	70.663	110
East Gonja Municipality Savannah Municipal 70.112 113 Bekwai Asante Municipality Ashanti Municipal 70.107 114 Abuakwa South Municipality Eastern Municipal 70.075 115 Ahanta West Municipality Western Municipal 70.040 116 Kwahu West Municipality Eastern Municipal 69.954 117 Sekyere South District Ashanti District 69.619 118 Tolon District Northern District 69.451 119 Twifo Ati-Morkwa District Central District 68.498 120 Dormaa Central Municipality Bono Municipal 68.458 121 Asante Akim Central Municipality Ashanti Municipal 68.424 122	Daffiama-Bussie-Issa District	Upper West	District	70.509	111
Bekwai Asante Municipality Ashanti Municipal 70.107 114 Abuakwa South Municipality Eastern Municipal 70.075 115 Ahanta West Municipality Western Municipal 70.040 116 Kwahu West Municipality Eastern Municipal 69.954 117 Sekyere South District Ashanti District 69.619 118 Tolon District Northern District 69.451 119 Twifo Ati-Morkwa District Central District 68.498 120 Dormaa Central Municipality Bono Municipal 68.458 121 Asante Akim Central Municipality Ashanti Municipal 68.424 122	Offinso North District	Ashanti	District	70.303	112
Abuakwa South Municipality Eastern Municipal 70.075 115 Ahanta West Municipality Western Municipal 70.040 116 Kwahu West Municipality Eastern Municipal 69.954 117 Sekyere South District Ashanti District 69.619 118 Tolon District Northern District 69.451 119 Twifo Ati-Morkwa District Central District 68.498 120 Dormaa Central Municipality Bono Municipal 68.458 121 Asante Akim Central Municipality Ashanti Municipal 68.424 122	East Gonja Municipality	Savannah	Municipal	70.112	113
Ahanta West Municipality Western Municipal 70.040 116 Kwahu West Municipality Eastern Municipal 69.954 117 Sekyere South District Ashanti District 69.619 118 Tolon District Northern District 69.451 119 Twifo Ati-Morkwa District Central District 68.498 120 Dormaa Central Municipality Bono Municipal 68.458 121 Asante Akim Central Municipality Ashanti Municipal 68.424 122	Bekwai Asante Municipality	Ashanti	Municipal	70.107	114
Kwahu West MunicipalityEasternMunicipal69.954117Sekyere South DistrictAshantiDistrict69.619118Tolon DistrictNorthernDistrict69.451119Twifo Ati-Morkwa DistrictCentralDistrict68.498120Dormaa Central MunicipalityBonoMunicipal68.458121Asante Akim Central MunicipalityAshantiMunicipal68.424122	Abuakwa South Municipality	Eastern	Municipal	70.075	115
Sekyere South DistrictAshantiDistrict69.619118Tolon DistrictNorthernDistrict69.451119Twifo Ati-Morkwa DistrictCentralDistrict68.498120Dormaa Central MunicipalityBonoMunicipal68.458121Asante Akim Central MunicipalityAshantiMunicipal68.424122	Ahanta West Municipality	Western	Municipal	70.040	116
Tolon District Northern District 69.451 119 Twifo Ati-Morkwa District Central District 68.498 120 Dormaa Central Municipality Bono Municipal 68.458 121 Asante Akim Central Municipality Ashanti Municipal 68.424 122	Kwahu West Municipality	Eastern	Municipal	69.954	117
Twifo Ati-Morkwa DistrictCentralDistrict68.498120Dormaa Central MunicipalityBonoMunicipal68.458121Asante Akim Central MunicipalityAshantiMunicipal68.424122	Sekyere South District	Ashanti	District	69.619	118
Dormaa Central MunicipalityBonoMunicipal68.458121Asante Akim Central MunicipalityAshantiMunicipal68.424122	Tolon District	Northern	District	69.451	119
Asante Akim Central Municipality Ashanti Municipal 68.424 122	Twifo Ati-Morkwa District	Central	District	68.498	120
	Dormaa Central Municipality	Bono	Municipal	68.458	121
Wassa East District Western District 68.419 123	Asante Akim Central Municipality	Ashanti	Municipal	68.424	122
	Wassa East District	Western	District	68.419	123

	Health			
Name	Region	Description	Score	Ranking
Asokwa Municipality	Ashanti	Municipal	68.152	124
South Dayi District	Volta	District	68.076	125
Central Gonja District	Savannah	District	67.789	126
Obuasi Municipality	Ashanti	Municipal	67.742	127
Ketu North Municipality	Volta	Municipal	67.681	128
South Tongu District	Volta	District	67.593	129
Ledzekuku Municipality	Greater Accra	Municipal	67.484	130
Mpohor District	Western	District	67.471	131
Hohoe Municipality	Volta	Municipal	67.347	132
Effia-Kwesimintsim Municipality	Western	Municipal	67.271	133
Asunafo South District	Ahafo	District	67.232	134
Jasikan District	Oti	District	67.181	135
Akatsi South District	Volta	District	67.017	136
Ahafo Ano North Municipality	Ashanti	Municipal	66.945	137
Atebubu-Amantin Municipality	Bono East	Municipal	66.791	138
Ahafo Ano South-West District	Ashanti	District	66.723	139
Ahafo Ano South East District	Ashanti	District	66.357	140
Abura-Asebu-Kwamankese District	Central	District	66.051	141
Ekumfi District	Central	District	66.005	142
Yendi Municipality	Northern	Municipal	65.595	143
Kwahu Afram Plains South District	Eastern	District	65.471	144
Pru West District	Bono East	District	65.469	145
Kadjebi District	Oti	District	65.467	146
Aowin Municipality	Western North	Municipal	65.466	147
Tain District	Bono	District	64.788	148
Suhum Municipality	Eastern	Municipal	64.545	149
Kassena Nankana Municipality	Upper East	Municipal	64.422	150
Weija-Gbawe Municipality	Greater Accra	Municipal	64.372	151
Wa East District	Upper West	District	64.227	152
Sissala West District	Upper West	District	63.882	153
Akuapim North Municipality	Eastern	Municipal	63.606	154
Kassena Nankana West District	Upper East	District	62.919	155
Sekyere Kumawu District	Ashanti	District	62.285	156
North Dayi District	Volta	District	62.005	157
Adansi South District	Ashanti	District	61.977	158
Sawla-Tuna-Kalba District	Savannah	District	61.935	159
Ga West Municipality	Greater Accra	Municipal	61.914	160
Agona East District	Central	District	61.437	161
Gomoa West District	Central	District	61.274	162
Jaman North District	Bono	District	60.850	163
Komenda-Edina-Eguafo-Abirem Municipality	Central	Municipal	60.737	164

	Health			
Name	Region	Description	Score	Ranking
North-East Gonja District	Savannah	District	60.420	165
Bosomtwe District	Ashanti	District	60.410	166
Banda District	Bono	District	60.010	167
Ho Municipality	Volta	Municipal	59.941	168
North Gonja District	Savannah	District	59.899	169
Amansie Central District	Ashanti	District	59.818	170
Nzema East Municipality	Western	Municipal	59.774	171
Fanteakwa North District	Eastern	District	59.479	172
Bolgatanga East District	Upper East	District	59.293	173
Amenfi Central District	Western	District	59.216	174
Upper Manya Krobo District	Eastern	District	58.980	175
Karaga District	Northern	District	58.901	176
La Nkwantanang-Madina Municipality	Greater Accra	Municipal	58.764	177
Atwima Nwabiagya North District	Ashanti	District	58.606	178
West Akim Municipality	Eastern	Municipal	58.387	179
Upper Denkyira West District	Central	District	58.320	180
Oforikrom Municipality	Ashanti	Municipal	58.009	181
Nkoranza North District	Bono East	District	57.376	182
Prestea-Huni Valley Municipality	Western	Municipal	57.235	183
Nabdam District	Upper East	District	57.152	184
Lawra Municipality	Upper West	Municipal	56.836	185
Achiase District	Eastern	District	56.374	186
Bia East District	Western North	District	55.938	187
Kwaebibirem Municipality	Eastern	Municipal	55.872	188
Kwadaso Municipality	Ashanti	Municipal	55.536	189
Awutu Senya District	Central	District	55.323	190
Kwahu East District	Eastern	District	55.286	191
Nkwanta North District	Oti	District	54.759	192
Assin North Municipality	Central	Municipal	54.645	193
Asutifi North District	Ahafo	District	54.641	194
Krachi East Municipality	Oti	Municipal	54.164	195
Twifo Heman Lower Denkyira District	Central	District	52.624	196
Bosome Freho District	Ashanti	District	52.397	197
Afigya-Kwabre North District	Ashanti	District	52.377	198
Afigya Kwabre South District	Ashanti	District	51.999	199
Kintampo South District	Bono East	District	51.737	200
Afadzato South District	Volta	District	51.198	201
Atwima Mponua District	Ashanti	District	51.190	202
Asuogyaman District	Eastern	District	50.900	203
Suaman District	Western North	District	50.483	204
Wassa Amenfi East Municipality	Western	Municipal	50.439	205

Health					
Name	Region	Description	Score	Ranking	
Nanton District	Northern	District	50.381	206	
Ayensuano District	Eastern	District	50.275	207	
Adansi Asokwa District	Ashanti	District	50.051	208	
Central Tongu District	Volta	District	49.868	209	
Yilo Krobo Municipality	Eastern	Municipal	49.737	210	
Techiman North District	Bono East	District	49.640	211	
Upper West Akim District	Eastern	District	49.246	212	
Binduri District	Upper East	District	48.500	213	
Assin South District	Central	District	47.457	214	
Sekyere Afram Plains District	Ashanti	District	47.255	215	
Ho West District	Volta	District	46.805	216	
Birim South District	Eastern	District	46.799	217	
Zabzugu District	Northern	District	46.610	218	
Sefwi Akontombra District	Western North	District	46.467	219	
La Dade-Kotopon Municipality	Greater Accra	Municipal	46.063	220	
Amansie West District	Ashanti	District	46.025	221	
Atiwa West District	Eastern	District	45.812	222	
Bodi District	Western North	District	45.641	223	
Lambussie District	Upper West	District	45.384	224	
Okere District	Eastern	District	45.377	225	
Ada West District	Greater Accra	District	45.276	226	
Asene-Manso-Akroso District	Eastern	District	43.980	227	
Suame Municipality	Ashanti	Municipal	42.277	228	
Sekyere Central District	Ashanti	District	42.239	229	
Adaklu District	Volta	District	42.093	230	
Asokore Mampong Municipality	Ashanti	Municipal	41.757	231	
Ga South Municipality	Greater Accra	Municipal	41.684	232	
Sene East District	Bono East	District	41.013	233	
Kwabre East Municipality	Ashanti	Municipal	40.966	234	
Fanteakwa South District	Eastern	District	39.867	235	
Agortime Ziope District	Volta	District	39.472	236	
Atwima Kwanwoma District	Ashanti	District	39.033	237	
Ketu South Municipality	Volta	Municipal	38.811	238	
Sunyani West Municipality	Bono	Municipal	37.413	239	
Ayawaso Central Municipality	Greater Accra	Municipal	36.225	240	
Gomoa East District	Central	District	35.579	241	
New Juaben North Municipality	Eastern	Municipal	34.800	242	
Akatsi North District	Volta	District	33.994	243	
Akyemansa District	Eastern	District	33.287	244	
Anloga District	Volta	District	32.417	245	
Ga North Municipality	Greater Accra	Municipal	32.282	246	

	Health			
Name	Region	Description	Score	Ranking
Ga East Municipality	Greater Accra	Municipal	31.794	247
Tema West Municipality	Greater Accra	Municipal	31.559	248
Gomoa Central Municipality	Central	Municipal	31.026	249
Krowor Municipality	Greater Accra	Municipal	30.280	250
Berekum West District	Bono	District	29.780	251
Ningo-Prampram District	Greater Accra	District	28.523	252
Adentan Municipality	Greater Accra	Municipal	27.385	253
Akuapim South Municipality	Eastern	Municipal	27.004	254
Ablekuma Central Municipality	Greater Accra	Municipal	24.599	255
Akrofuom District	Ashanti	District	22.710	256
Ablekuma West Municipality	Greater Accra	Municipal	22.025	257
Guan District	Oti	District	20.681	258
Ablekuma North Municipality	Greater Accra	Municipal	20.457	259
Kpone-Katamanso Municipality	Greater Accra	Municipal	19.232	260
Ga Central Municipality	Greater Accra	Municipal	7.471	261

	Nutrition			
Name	Region	Description	Score	Ranking
Okere District	Eastern	District	100.000	1
Techiman North District	Bono East	District	98.940	2
Effia-Kwesimintsim Municipality	Western	Municipal	98.907	3
Sissala East Municipality	Upper West	Municipal	98.768	4
Ekumfi District	Central	District	98.097	5
Atiwa West District	Eastern	District	98.089	6
Wassa Amenfi West Municipality	Western	Municipal	97.953	7
Biakoye Nkonya District	Oti	District	97.887	8
Nanumba North Municipality	Northern	Municipal	97.831	9
Jaman South Municipality	Bono	Municipal	97.806	10
Upper West Akim District	Eastern	District	97.603	11
Ho West District	Volta	District	97.328	12
New Juaben North Municipality	Eastern	Municipal	97.222	13
Assin South District	Central	District	97.079	14
Akuapim South Municipality	Eastern	Municipal	96.896	15
Komenda-Edina-Eguafo-Abirem Municipality	Central	Municipal	96.406	16
Yendi Municipality	Northern	Municipal	96.170	17
Asutifi North District	Ahafo	District	96.087	18
Akuapim North Municipality	Eastern	Municipal	95.556	19
Upper Manya Krobo District	Eastern	District	94.669	20
Talensi District	Upper East	District	94.641	21
Zabzugu District	Northern	District	94.219	22
Bolgatanga East District	Upper East	District	94.202	23

Nutrition				
Name	Region	Description	Score	Ranking
Yilo Krobo Municipality	Eastern	Municipal	93.969	24
Birim Central Municipality	Eastern	Municipal	93.762	25
Twifo Ati-Morkwa District	Central	District	93.690	26
New Juaben South Municipality	Eastern	Municipal	93.664	27
Lower Manya Krobo District	Eastern	District	93.530	28
Akatsi South District	Volta	District	93.261	29
North Dayi District	Volta	District	93.000	30
Mion District	Northern	District	92.873	31
Karaga District	Northern	District	92.661	32
East Gonja Municipality	Savannah	Municipal	92.660	33
Awutu Senya District	Central	District	92.524	34
Sissala West District	Upper West	District	92.481	35
Krachi West District	Oti	District	92.319	36
Fanteakwa North District	Eastern	District	92.159	37
Abuakwa South Municipality	Eastern	Municipal	92.153	38
Sunyani Municipality	Bono	Municipal	91.795	39
Suhum Municipality	Eastern	Municipal	91.431	40
Kintampo North Municipality	Bono East	Municipal	91.376	41
Ajumako-Enyan-Essiam District	Central	District	91.371	42
Sagnerigu Municipality	Northern	Municipal	91.307	43
Afadzato South District	Volta	District	91.168	44
Bia East District	Western North	District	91.104	45
Twifo Heman Lower Denkyira District	Central	District	90.978	46
Birim North District	Eastern	District	90.826	47
Fanteakwa South District	Eastern	District	90.818	48
Adansi Asokwa District	Ashanti	District	90.678	49
Sawla-Tuna-Kalba District	Savannah	District	90.623	50
Cape Coast Metropolis	Central	Metropolitan	90.608	51
Sekyere East District	Ashanti	District	90.448	52
Tano South Municipality	Ahafo	Municipal	90.416	53
Agona West Municipality	Central	Municipal	90.354	54
Ashaiman Municipality	Greater Accra	Municipal	90.242	55
Denkyembour District	Eastern	District	90.132	56
Adaklu District	Volta	District	90.047	57
Daffiama-Bussie-Issa District	Upper West	District	89.983	58
Suaman District	Western North	District	89.871	59
Ahanta West Municipality	Western	Municipal	89.853	60
Ablekuma North Municipality	Greater Accra	Municipal	89.525	61
Kwahu East District	Eastern	District	89.415	62
Shama District	Western	District	89.379	63
Nkwanta North District	Oti	District	89.206	64

Nutrition					
Name	Region	Description	Score	Ranking	
Abuakwa North Municipality	Eastern	Municipal	89.057	65	
Ayensuano District	Eastern	District	89.027	66	
Tempane District	Upper East	District	88.863	67	
Asene-Manso-Akroso District	Eastern	District	88.861	68	
Birim South District	Eastern	District	88.833	69	
Jasikan District	Oti	District	88.446	70	
Nsawam Adoagyiri Municipality	Eastern	Municipal	87.830	71	
Gomoa Central Municipality	Central	Municipal	87.680	72	
Nadowli-Kaleo District	Upper West	District	87.556	73	
Agortime Ziope District	Volta	District	87.502	74	
Jomoro Municipality	Western	Municipal	87.442	75	
Asunafo North Municipality	Ahafo	Municipal	87.361	76	
Kwahu Afram Plains South District	Eastern	District	87.073	77	
Saboba District	Northern	District	87.065	78	
Yunyoo-Nansuan District	North East	District	87.025	79	
Kwahu West Municipality	Eastern	Municipal	86.994	80	
Bunkpurugu-Nakpanduri District	North East	District	86.962	81	
Effutu Municipality	Central	Municipal	86.901	82	
Atiwa East District	Eastern	District	86.889	83	
Bodi District	Western North	District	86.805	84	
Asikuma-Odoben-Brakwa District	Central	District	86.763	85	
Central Tongu District	Volta	District	86.743	86	
Atwima Kwanwoma District	Ashanti	District	86.586	87	
Kintampo South District	Bono East	District	86.548	88	
Techiman South Municipality	Bono East	Municipal	86.482	89	
Kpando Municipality	Volta	Municipal	86.454	90	
Sefwi-Wiawso Municipality	Western North	Municipal	86.431	91	
Wa Municipality	Upper West	Municipal	86.336	92	
Dormaa East District	Bono	District	86.255	93	
Juaben Municipality	Ashanti	Municipal	86.247	94	
Asunafo South District	Ahafo	District	86.172	95	
Asuogyaman District	Eastern	District	86.153	96	
Ayawaso North Municipality	Greater Accra	Municipal	86.147	97	
Tema West Municipality	Greater Accra	Municipal	85.957	98	
Okaikwei North Municipality	Greater Accra	Municipal	85.629	99	
Ketu North Municipality	Volta	Municipal	85.529	100	
Wassa East District	Western	District	85.448	101	
Bibiani-Ahwiaso-Bekwai Municipality	Western North	Municipal	85.422	102	
Kwahu Afram Plains North District	Eastern	District	85.406	103	
Aowin Municipality	Western North	Municipal	85.303	104	
Kadjebi District	Oti	District	85.278	105	

	Nutrition					
Name	Region	Description	Score	Ranking		
Bia West District	Western North	District	85.203	106		
Old Tafo Municipality	Ashanti	Municipal	85.079	107		
Ahafo Ano South-West District	Ashanti	District	85.048	108		
West Akim Municipality	Eastern	Municipal	84.734	109		
Bawku Municipality	Upper East	Municipal	84.671	110		
Bongo District	Upper East	District	84.611	111		
Nzema East Municipality	Western	Municipal	84.466	112		
Kwaebibirem Municipality	Eastern	Municipal	84.303	113		
Nanton District	Northern	District	84.280	114		
Kwadaso Municipality	Ashanti	Municipal	84.185	115		
Tatale-Sanguli District	Northern	District	84.127	116		
Jirapa Municipality	Upper West	Municipal	83.757	117		
Dormaa West District	Bono	District	83.501	118		
South Tongu District	Volta	District	83.218	119		
Sene East District	Bono East	District	83.128	120		
Achiase District	Eastern	District	83.074	121		
Ahafo Ano South East District	Ashanti	District	83.040	122		
Akatsi North District	Volta	District	82.912	123		
Mpohor District	Western	District	82.682	124		
Tano North Municipality	Ahafo	Municipal	82.509	125		
Kwabre East Municipality	Ashanti	Municipal	82.351	126		
Ga South Municipality	Greater Accra	Municipal	82.164	127		
Wassa Amenfi East Municipality	Western	Municipal	82.083	128		
Gomoa West District	Central	District	81.953	129		
Suame Municipality	Ashanti	Municipal	81.755	130		
Tolon District	Northern	District	81.601	131		
Kwahu South District	Eastern	District	81.252	132		
Sekyere Central District	Ashanti	District	81.228	133		
Adansi South District	Ashanti	District	81.169	134		
Tarkwa-Nsuaem Municipality	Western	Municipal	81.119	135		
Assin Fosu Municipality	Central	Municipal	81.036	136		
Wa East District	Upper West	District	80.733	137		
Guan District	Oti	District	80.601	138		
Nanumba South District	Northern	District	80.455	139		
Asante Akim North District	Ashanti	District	80.377	140		
Keta Municipality	Volta	Municipal	80.348	141		
Kpandai District	Northern	District	80.334	142		
Sunyani West Municipality	Bono	Municipal	80.078	143		
Ningo-Prampram District	Greater Accra	District	79.842	144		
Amansie South District	Ashanti	District	79.730	145		
Ayawaso West Municipality	Greater Accra	Municipal	79.718	146		

	Nutrition				
Name	Region	Description	Score	Ranking	
Nkoranza North District	Bono East	District	79.602	147	
Sekyere Afram Plains District	Ashanti	District	79.499	148	
Assin North Municipality	Central	Municipal	79.336	149	
Ho Municipality	Volta	Municipal	79.176	150	
Sekondi-Takoradi Metropolis	Western	Metropolitan	78.908	151	
Upper Dekyira East Municipality	Central	Municipal	78.881	152	
Ga West Municipality	Greater Accra	Municipal	78.745	153	
West Mamprusi Municipality	North East	Municipal	78.721	154	
Bole District	Savannah	District	78.675	155	
Garu District	Upper East	District	78.582	156	
Korle-Klottey Municipality	Greater Accra	Municipal	78.527	157	
Gushiegu Municipality	Northern	Municipal	78.365	158	
North Gonja District	Savannah	District	78.290	159	
Ejura Sekyedumase District	Ashanti	District	78.075	160	
Tamale Metropolis	Northern	Metropolitan	77.967	161	
Atebubu-Amantin Municipality	Bono East	Municipal	77.781	162	
Amenfi Central District	Western	District	77.424	163	
Nkwanta South Municipality	Oti	Municipal	77.417	164	
Kumbungu District	Northern	District	77.329	165	
Sekyere Kumawu District	Ashanti	District	77.192	166	
Nandom Municipality	Upper West	Municipal	77.165	167	
Atwima Nwabiagya North District	Ashanti	District	77.154	168	
Mfantsiman Municipality	Central	Municipal	76.921	169	
East Mamprusi Municipality	North East	Municipal	76.895	170	
Amansie West District	Ashanti	District	76.599	171	
Anloga District	Volta	District	76.569	172	
Agona East District	Central	District	76.375	173	
Ayawaso Central Municipality	Greater Accra	Municipal	76.264	174	
Chereponi District	North East	District	76.233	175	
Adansi North District	Ashanti	District	76.132	176	
Krachi East Municipality	Oti	Municipal	75.835	177	
Oforikrom Municipality	Ashanti	Municipal	75.779	178	
Kpone-Katamanso Municipality	Greater Accra	Municipal	75.577	179	
Savelugu Municipality	Northern	Municipal	75.449	180	
Dormaa Central Municipality	Bono	Municipal	75.419	181	
Abura-Asebu-Kwamankese District	Central	District	75.394	182	
Amansie Central District	Ashanti	District	75.273	183	
Ga Central Municipality	Greater Accra	Municipal	75.213	184	
Ledzekuku Municipality	Greater Accra	Municipal	75.200	185	
Hohoe Municipality	Volta	Municipal	75.143	186	
Sefwi Akontombra District	Western North	District	74.962	187	

	Nutrition				
Name	Region	Description	Score	Ranking	
Berekum East Municipality	Bono	Municipal	74.961	188	
Atwima Mponua District	Ashanti	District	74.900	189	
Prestea-Huni Valley Municipality	Western	Municipal	74.830	190	
Asante Akim South Municipality	Ashanti	Municipal	74.731	191	
Akyemansa District	Eastern	District	74.604	192	
Ayawaso East District	Greater Accra	District	74.565	193	
Ga North Municipality	Greater Accra	Municipal	74.517	194	
Ada West District	Greater Accra	District	74.246	195	
Tain District	Bono	District	74.178	196	
Ahafo Ano North Municipality	Ashanti	Municipal	74.025	197	
Krachi Nchumuru District	Oti	District	73.979	198	
Ketu South Municipality	Volta	Municipal	73.891	199	
Bosomtwe District	Ashanti	District	73.708	200	
Obuasi East District	Ashanti	District	73.673	201	
Asutifi South District	Ahafo	District	73.553	202	
Ablekuma Central Municipality	Greater Accra	Municipal	73.183	203	
Builsa South District	Upper East	District	72.979	204	
Awutu Senya East Municipality	Central	Municipal	72.387	205	
Ga East Municipality	Greater Accra	Municipal	72.288	206	
Offinso North District	Ashanti	District	71.778	207	
Bolgatanga Municipality	Upper East	Municipal	71.303	208	
Tema Metropolis	Greater Accra	Metropolitan	71.086	209	
South Dayi District	Volta	District	70.886	210	
Krowor Municipality	Greater Accra	Municipal	70.853	211	
Nabdam District	Upper East	District	70.072	212	
West Gonja Municipality	Savannah	Municipal	69.877	213	
Kumasi Metropolis	Ashanti	Metropolitan	69.514	214	
Pusiga District	Upper East	District	69.089	215	
Bawku West District	Upper East	District	68.830	216	
Upper Denkyira West District	Central	District	68.623	217	
North Tongu District	Volta	District	68.349	218	
Offinso South Municipality	Ashanti	Municipal	68.274	219	
Jaman North District	Bono	District	67.637	220	
Ada East District	Greater Accra	District	67.576	221	
Asokwa Municipality	Ashanti	Municipal	67.564	222	
Berekum West District	Bono	District	67.355	223	
Obuasi Municipality	Ashanti	Municipal	67.252	224	
Nkoranza South Municipality	Bono East	Municipal	66.990	225	
Ablekuma West Municipality	Greater Accra	Municipal	66.895	226	
Wa West District	Upper West	District	66.727	227	
Central Gonja District	Savannah	District	66.660	228	

	Nutrition			
Name	Region	Description	Score	Ranking
La Dade-Kotopon Municipality	Greater Accra	Municipal	66.250	229
Asokore Mampong Municipality	Ashanti	Municipal	65.941	230
Afigya Kwabre South District	Ashanti	District	65.414	231
Binduri District	Upper East	District	65.373	232
Pru West District	Bono East	District	65.281	233
Juaboso District	Western North	District	65.236	234
Afigya-Kwabre North District	Ashanti	District	64.475	235
North-East Gonja District	Savannah	District	64.434	236
Atwima Nwabiagya Municipality	Ashanti	Municipal	63.999	237
Lambussie District	Upper West	District	63.775	238
Mamprugu-Moagduri District	North East	District	63.520	239
Gomoa East District	Central	District	62.164	240
Ejisu Municipality	Ashanti	Municipal	61.537	241
Shai-Osudoku District	Greater Accra	District	61.525	242
Bosome Freho District	Ashanti	District	60.442	243
Bekwai Asante Municipality	Ashanti	Municipal	59.949	244
Adentan Municipality	Greater Accra	Municipal	58.423	245
Ellembele District	Western	District	57.848	246
Sekyere South District	Ashanti	District	57.070	247
Pru East District	Bono East	District	56.956	248
Weija-Gbawe Municipality	Greater Accra	Municipal	56.328	249
Builsa North District	Upper East	District	56.299	250
Wenchi Municipality	Bono	Municipal	55.759	251
Lawra Municipality	Upper West	Municipal	53.925	252
La Nkwantanang-Madina Municipality	Greater Accra	Municipal	53.074	253
Kassena Nankana West District	Upper East	District	52.897	254
Accra Metropolis	Greater Accra	Metropolitan	51.979	255
Sene West District	Bono East	District	51.712	256
Banda District	Bono	District	47.944	257
Asante Akim Central Municipality	Ashanti	Municipal	44.066	258
Akrofuom District	Ashanti	District	29.549	259
Mampong Municipality	Ashanti	Municipal	22.358	260
Kassena Nankana Municipality	Upper East	Municipal	7.822	261

	Sanitation			
Name	Region	Description	Score	Ranking
Adentan Municipal	Greater Accra	Municipal	100.000	1
Krowor Municipal	Greater Accra	Municipal	100.000	1
Akuapim North Municipal District	Eastern	Municipal	98.000	3
Berekum East Municipal	Bono	Municipal	97.500	4
Atwima Kwanwoma District	Ashanti	District	95.000	5
Asutifi North District	Ahafo	District	94.350	6

	Sanitation				
Name	Region	Description	Score	Ranking	
Oforikrom Municipal	Ashanti	Municipal	94.000	7	
Tema Metropolitan	Greater Accra	Metropolitan	94.000	7	
Tema West Municipal	Greater Accra	Municipal	92.000	9	
La Dade-Kotopon Municipal	Greater Accra	Municipal	90.000	10	
Ada East District	Greater Accra	District	90.000	10	
Accra Metropolitan	Greater Accra	Metropolitan	90.000	10	
Shama District	Western	District	89.000	13	
Dormaa Central Municipal	Bono	Municipal	89.000	13	
Ayawaso North Municipal	Greater Accra	Municipal	89.000	13	
Nadowli-Kaleo District	Upper West	District	87.000	16	
Mampong Municipal	Ashanti	Municipal	87.000	16	
Ahanta West Municipal	Western	Municipal	85.500	18	
Ga North Municipal	Greater Accra	Municipal	85.000	19	
Gushiegu Municipal	Northern	Municipal	85.000	19	
Mion District	Northern	District	84.000	21	
Ayawaso West Municipal	Greater Accra	Municipal	83.000	22	
Kpone-Katamanso Municipal	Greater Accra	Municipal	82.000	23	
Abuakwa South Municipal	Eastern	Municipal	81.000	24	
New Juaben South Municipal	Eastern	Municipal	80.500	25	
Garu District	Upper East	District	80.000	26	
Ho West District	Volta	District	80.000	26	
Effia-Kwesimintsim Municipal	Western	Municipal	79.000	28	
Korle-Klottey Municipal	Greater Accra	Municipal	78.000	29	
Jasikan District	Oti	District	77.800	30	
Ketu North Municipal	Volta	Municipal	77.500	31	
Obuasi Municipal	Ashanti	Municipal	76.000	32	
Daffiama-Bussie-Issa District	Upper West	District	75.000	33	
New Juaben North Municipal District	Eastern	Municipal	75.000	33	
Afigya Kwabre South District	Ashanti	District	75.000	33	
Tarkwa-Nsuaem Municipal	Western	Municipal	74.950	36	
Kwaebibirem Municipal	Eastern	Municipal	73.500	37	
Gomoa Central Municipal	Central	Municipal	73.500	37	
Atiwa East District	Eastern	District	73.250	39	
Juaboso District	Western North	District	73.100	40	
Asokwa Municipal	Ashanti	Municipal	72.000	41	
Ablekuma North Municipal	Greater Accra	Municipal	72.000	41	
Kpandai District	Northern	District	72.000	43	
Kwahu East District	Eastern	District	71.500	44	
Birim North District	Eastern	District	70.000	45	
Assin South District	Central	District	70.000	45	
Bekwai Asante Municipal	Ashanti	Municipal	69.000	47	

	Sanitation			
Name	Region	Description	Score	Ranking
Fanteakwa North District	Eastern	District	68.000	48
Bia East District	Western North	District	68.000	48
Ablekuma Central Municipal	Greater Accra	Municipal	68.000	48
	Greater Accra	Municipal	67.021	51
Okaikwei North Municipal	Greater Accra	Municipal	67.021	51
Ablekuma West Municipal	Greater Accra	Municipal	67.021	51
Kintampo South District	Bono East	District	66.500	54
Ga Central Municipal	Greater Accra	Municipal	66.000	55
Akyemansa District	Eastern	District	66.000	55
Kwadaso Municipal	Ashanti	Municipal	65.000	57
Akrofuom District	Ashanti	District	65.000	57
Asokore Mampong Municipal	Ashanti	Municipal	65.000	57
Mamprugu-Moagduri District	North East	District	65.000	57
Twifo Heman Lower Denkyira District	Central	District	65.000	57
Assin Fosu Municipal	Central	Municipal	65.000	57
Ga East Municipal	Greater Accra	Municipal	64.999	63
South Dayi District	Volta	District	64.000	64
Sekyere East District	Ashanti	District	63.550	65
Jpper Dekyira East Municipal	Central	Municipal	63.500	66
Chereponi District	North East	District	63.000	67
Aowin Municipal	Western North	Municipal	62.800	68
Bosome Freho District	Ashanti	District	62.000	69
Kwahu West Municipal	Eastern	Municipal	62.000	69
_a Nkwantanang-Madina Municipal	Greater Accra	Municipal	61.500	71
Wenchi Municipal	Bono	Municipal	61.110	72
Yilo Krobo Municipal	Eastern	Municipal	60.350	73
Kwabre East Municipal	Ashanti	Municipal	60.000	74
Karaga District	Northern	District	60.000	74
West Mamprusi Municipal	North East	Municipal	60.000	74
Suhum Municipal	Eastern	Municipal	60.000	74
Keta Municipal	Volta	Municipal	60.000	74
Asuogyaman District	Eastern	District	59.000	79
Birim Central Municipal	Eastern	Municipal	59.000	79
Sekondi-Takoradi Metropolitan	Western	Metropolitan	58.500	81
Ayensuano District	Eastern	District	58.500	81
Kadjebi District	Oti	District	57.760	83
Bodi District	Western North	District	57.500	84
Twifo Ati-Morkwa District	Central	District	56.500	85
Akatsi North District	Volta	District	56.000	86
Asante Akim Central Municipal	Ashanti	Municipal	55.000	87

Sanitation				
Name	Region	Description	Score	Ranking
Nzema East Municipal	Western	Municipal	54.836	89
Tain District	Bono	District	54.000	90
Ahafo Ano North Municipal	Ashanti	Municipal	53.500	91
Bia West District	Western North	District	53.450	92
Ga West Municipal	Greater Accra	Municipal	53.000	93
Suame Municipal	Ashanti	Municipal	53.000	93
Ho Municipal	Volta	Municipal	53.000	93
Sefwi-Wiawso Municipal	Western North	Municipal	53.000	93
Sissala West District	Upper West	District	52.600	97
West Akim Municipal	Eastern	Municipal	52.000	98
Atwima Nwabiagya Municipal	Ashanti	Municipal	52.000	98
Guan District	Oti	District	51.907	100
Nkwanta North District	Oti	District	51.907	100
Ada West District	Greater Accra	District	51.833	102
Ayawaso East District	Greater Accra	District	51.833	102
Yendi Municipal	Northern	Municipal	51.705	104
Kwahu South District	Eastern	District	51.500	105
Jomoro Municipal	Western	Municipal	51.500	105
Sefwi Akontombra District	Western North	District	50.500	107
Ellembele District	Western	District	50.450	108
Awutu Senya East Municipal	Central	Municipal	50.000	109
Achiase District	Eastern	District	50.000	109
Cape Coast Metropolitan	Central	Metropolitan	50.000	109
Asunafo South District	Ahafo	District	50.000	109
North Tongu District	Volta	District	49.500	113
Prestea-Huni Valley Municipal	Western	Municipal	49.040	114
Adansi North District	Ashanti	District	49.000	115
Wa East District	Upper West	District	49.000	115
Wassa East District	Western	District	49.000	115
Okere District	Eastern	District	48.584	118
Denkyembour District	Eastern	District	48.584	118
Ahafo Ano South-West District	Ashanti	District	48.000	120
Asutifi South District	Ahafo	District	47.550	121
Amansie South District	Ashanti	District	47.500	122
Obuasi East District	Ashanti	District	47.500	122
Ayawaso Central Municipal	Greater Accra	Municipal	47.500	122
Techiman South Municipal	Bono East	Municipal	47.400	125
Upper West Akim District	Eastern	District	47.000	126
Ejisu Municipal	Ashanti	Municipal	46.300	127
Old Tafo Municipal	Ashanti	Municipal	46.000	128
Kwahu Afram Plains South District	Eastern	District	46.000	128

	Sanitation			
Name	Region	Description	Score	Ranking
Jaman South Municipal	Bono	Municipal	45.000	130
Berekum West District	Bono	District	45.000	130
Juaben Municipal	Ashanti	Municipal	45.000	130
Savelugu Municipal	Northern	Municipal	45.000	130
Dormaa West District	Bono	District	44.200	134
Sekyere Afram Plains District	Ashanti	District	44.000	135
Techiman North District	Bono East	District	44.000	135
Mpohor District	Western	District	44.000	135
Asante Akim North District	Ashanti	District	43.075	138
Sekyere Central District	Ashanti	District	43.075	138
Amansie West District	Ashanti	District	43.075	138
Sekyere Kumawu District	Ashanti	District	43.075	138
Krachi West District	Oti	District	43.000	142
Afadzato South District	Volta	District	43.000	142
Adansi Asokwa District	Ashanti	District	43.000	142
Adaklu District	Volta	District	43.000	142
Kumasi Metropolitan	Ashanti	Metropolitan	42.650	146
Nandom Municipal	Upper West	Municipal	42.500	147
Biakoye Nkonya District	Oti	District	42.475	148
Tamale Metropolitan	Northern	Metropolitan	41.800	149
Hohoe Municipal	Volta	Municipal	41.500	150
Bosomtwe District	Ashanti	District	41.500	150
Upper Manya Krobo District	Eastern	District	41.500	150
Anloga District	Volta	District	41.250	153
Weija-Gbawe Municipal	Greater Accra	Municipal	41.200	154
Atwima Nwabiagya North District	Ashanti	District	40.850	155
Pru West District	Bono East	District	40.000	156
Sunyani West Municipal	Bono	Municipal	40.000	156
Jirapa Municipal	Upper West	Municipal	39.500	158
Kpando Municipal	Volta	Municipal	38.500	159
Krachi Nchumuru District	Oti	District	38.500	159
Ga South Municipal	Greater Accra	Municipal	38.500	159
Tano South Municipal	Ahafo	Municipal	38.050	162
Sene West District	Bono East	District	38.000	163
Sawla-Tuna-Kalba District	Savannah	District	37.700	164
Shai-Osudoku District	Greater Accra	District	37.500	165
Zabzugu District	Northern	District	37.407	166
Kumbungu District	Northern	District	37.407	166
Atiwa West District	Eastern	District	36.925	168
Asene-Manso-Akroso District	Eastern	District	36.750	169
Nkoranza South Municipal	Bono East	Municipal	36.500	170

	Sanitation			
Name	Region	Description	Score	Ranking
Krachi East Municipal	Oti	Municipal	36.500	170
Fanteakwa South District	Eastern	District	36.000	172
Ajumako-Enyan-Essiam District	Central	District	35.555	173
Asante Akim South Municipal	Ashanti	Municipal	35.250	174
Offinso South Municipal	Ashanti	Municipal	35.000	175
Tano North Municipal	Ahafo	Municipal	35.000	175
Bole District	Savannah	District	35.000	175
Tatale-Sanguli District	Northern	District	34.960	178
Afigya-Kwabre North District	Ashanti	District	34.350	179
Sunyani Municipal	Bono	Municipal	34.050	180
Birim South District	Eastern	District	34.000	181
Atebubu-Amantin Municipal	Bono East	Municipal	33.700	182
Bibiani-Ahwiaso-Bekwai Municipal	Western North	Municipal	33.500	183
Nkwanta South Municipal	Oti	Municipal	33.150	184
Ashaiman Municipal	Greater Accra	Municipal	33.000	185
Amansie Central District	Ashanti	District	33.000	185
Banda District	Bono	District	32.750	187
Abuakwa North Municipal	Eastern	Municipal	31.500	188
Abura-Asebu-Kwamankese District	Central	District	30.213	189
Gomoa West District	Central	District	30.213	189
Gomoa East District	Central	District	30.213	189
Assin North Municipal	Central	Municipal	30.000	192
Pusiga District	Upper East	District	29.700	193
Wa Municipal	Upper West	Municipal	29.125	194
Wa West District	Upper West	District	29.000	195
Nanumba North Municipal	Northern	Municipal	29.000	195
Asunafo North Municipal	Ahafo	Municipal	28.600	197
South Tongu District	Volta	District	28.600	197
Bolgatanga Municipal	Upper East	Municipal	28.500	199
Bunkpurugu-Nakpanduri District	North East	District	28.500	199
Akuapim South Municipal	Eastern	Municipal	28.200	201
Central Tongu District	Volta	District	28.000	202
Ningo-Prampram District	Greater Accra	District	28.000	202
Talensi District	Upper East	District	27.988	204
Sagnerigu Municipal	Northern	Municipal	27.700	205
Kintampo North Municipal	Bono East	Municipal	27.500	206
Dormaa East District	Bono	District	27.500	206
Binduri District	Upper East	District	27.000	206
Ahafo Ano South East District	Ashanti	District	27.000	206
Nkoranza North District	Bono East	District	26.500	210
Kassena Nankana Municipal	Upper East	Municipal	26.067	211

	Sanitation	Sanitation			
Name	Region	Description	Score	Ranking	
Kwahu Afram Plains North District	Eastern	District	26.000	212	
Saboba District	Northern	District	26.000	212	
Offinso North District	Ashanti	District	25.250	214	
Wassa Amenfi East Municipal	Western	Municipal	25.030	215	
Tempane District	Upper East	District	25.000	216	
Bawku West District	Upper East	District	25.000	216	
Nanton District	Northern	District	25.000	216	
Central Gonja District	Savannah	District	24.550	219	
Pru East District	Bono East	District	24.500	220	
Agona East District	Central	District	24.480	221	
Kassena Nankana West District	Upper East	District	24.000	222	
Nsawam Adoagyiri Municipal	Eastern	Municipal	23.500	223	
Builsa South District	Upper East	District	23.500	223	
Lambussie District	Upper West	District	23.000	225	
East Gonja Municipal	Savannah	Municipal	23.000	225	
Ejura Sekyedumase District	Ashanti	District	23.000	225	
West Gonja Municipal	Savannah	Municipal	23.000	225	
Nanumba South District	Northern	District	23.000	225	
Bawku Municipal	Upper East	Municipal	22.500	230	
Effutu Municipal	Central	Municipal	21.950	231	
Bolgatanga East District	Upper East	District	21.570	232	
Nabdam District	Upper East	District	21.000	233	
Lawra Municipal	Upper West	Municipal	20.500	234	
Yunyoo-Nansuan District	North East	District	20.000	235	
Upper Denkyira West District	Central	District	20.000	235	
Ekumfi District	Central	District	20.000	235	
Wassa Amenfi West Municipal	Western	Municipal	19.000	238	
Bongo District	Upper East	District	19.000	238	
Sene East District	Bono East	District	18.250	240	
Ketu South Municipal	Volta	Municipal	18.016	241	
Suaman District	Western North	District	16.980	242	
Agona West Municipal	Central	Municipal	16.665	243	
North-East Gonja District	Savannah	District	16.000	244	
Jaman North District	Bono	District	15.500	245	
Komenda-Edina-Eguafo- Abirem Municipal	Central	Municipal	15.500	245	
Awutu Senya District	Central	District	14.500	247	
Agortime Ziope District	Volta	District	14.500	247	
Sissala East Municipal	Upper West	Municipal	14.000	249	
Tolon District	Northern	District	13.650	250	
Akatsi South District	Volta	District	13.055	251	
Lower Manya Krobo District	Eastern	District	12.500	252	

	Sanitation			
Name	Region	Description	Score	Ranking
East Mamprusi Municipal	North East	Municipal	12.500	252
Mfantsiman Municipal	Central	Municipal	12.000	254
North Dayi District	Volta	District	11.900	255
Adansi South District	Ashanti	District	11.495	256
Asikuma-Odoben-Brakwa District	Central	District	11.000	257
North Gonja District	Savannah	District	10.940	258
Amenfi Central District	Western	District	9.700	259
Builsa North District	Upper East	District	8.500	260
Sekyere South District	Ashanti	District	6.646	261

	Governance			
Name	Region	Description	Score	Ranking
Berekum East Municipality	Bono	Municipal	100.000	1
Suaman District	Western North	District	100.000	1
Afigya-Kwabre North District	Ashanti	District	100.000	1
Karaga District	Northern	District	100.000	1
Nkwanta North District	Oti	District	99.500	5
Akrofuom District	Ashanti	District	98.900	6
Sunyani Municipality	Bono	Municipal	98.900	6
Ashaiman Municipality	Greater Accra	Municipal	98.800	8
Tema West Municipality	Greater Accra	Municipal	98.600	9
La Nkwantanang-Madina Municipality	Greater Accra	Municipal	98.500	10
Ahafo Ano South-West District	Ashanti	District	98.400	11
Bia East District	Western North	District	98.200	12
Lower Manya Krobo District	Eastern	District	98.000	13
Bolgatanga Municipality	Upper East	Municipal	97.800	14
Amansie South District	Ashanti	District	97.300	15
Asikuma-Odoben-Brakwa District	Central	District	97.200	16
Atwima Nwabiagya North District	Ashanti	District	97.100	17
Ayawaso North Municipality	Greater Accra	Municipal	97.000	18
Ho West District	Volta	District	97.000	18
Kumasi Metropolis	Ashanti	Metropolitan	97.000	18
Wa Municipality	Upper West	Municipal	97.000	18
Dormaa Central Municipality	Bono	Municipal	97.000	18
Mpohor District	Western	District	96.700	23
Builsa North District	Upper East	District	96.600	24
Atiwa West District	Eastern	District	96.500	25
Akuapim North Municipality	Eastern	Municipal	96.400	26
Denkyembour District	Eastern	District	96.300	27
Amansie West District	Ashanti	District	96.300	27
Wassa Amenfi West Municipality	Western	Municipal	96.200	29
Ablekuma West Municipality	Greater Accra	Municipal	96.000	30

	Governance			
Name	Region	Description	Score	Ranking
Adansi Asokwa District	Ashanti	District	96.000	30
Asante Akim North District	Ashanti	District	96.000	30
Okere District	Eastern	District	96.000	30
Pusiga District	Upper East	District	96.000	30
Ga North Municipality	Greater Accra	Municipal	95.800	35
Adentan Municipality	Greater Accra	Municipal	95.800	35
Wassa Amenfi East Municipality	Western	Municipal	95.500	37
Jasikan District	Oti	District	95.500	37
Ejura Sekyedumase District	Ashanti	District	95.400	39
Kassena Nankana Municipality	Upper East	Municipal	95.300	40
Amansie Central District	Ashanti	District	95.000	41
Nanumba North Municipality	Northern	Municipal	95.000	41
Bawku Municipality	Upper East	Municipal	95.000	41
Upper Denkyira West District	Central	District	95.000	41
Ayensuano District	Eastern	District	95.000	41
Shai-Osudoku District	Greater Accra	District	95.000	41
Tain District	Bono	District	95.000	41
Ga Central Municipality	Greater Accra	Municipal	95.000	41
Berekum West District	Bono	District	95.000	41
Kpando Municipality	Volta	Municipal	94.600	50
Tarkwa-Nsuaem Municipality	Western	Municipal	94.500	51
Oforikrom Municipality	Ashanti	Municipal	94.500	51
Atebubu-Amantin Municipality	Bono East	Municipal	94.500	51
Yendi Municipality	Northern	Municipal	94.500	51
Kumbungu District	Northern	District	94.500	51
Accra Metropolis	Greater Accra	Metropolitan	94.300	56
Suhum Municipality	Eastern	Municipal	94.200	57
Mfantsiman Municipality	Central	Municipal	94.100	58
Afigya Kwabre South District	Ashanti	District	94.000	59
Kwahu East District	Eastern	District	94.000	59
La Dade-Kotopon Municipality	Greater Accra	Municipal	94.000	59
Birim Central Municipality	Eastern	Municipal	94.000	59
Sekyere East District	Ashanti	District	94.000	59
Komenda-Edina-Eguafo-Abirem Municipality	Central	Municipal	94.000	59
Ajumako-Enyan-Essiam District	Central	District	94.000	59
Kwahu South District	Eastern	District	93.700	66
West Akim Municipality	Eastern	Municipal	93.700	66
Techiman North District	Bono East	District	93.700	66
Abura-Asebu-Kwamankese District	Central	District	93.500	69
Ho Municipality	Volta	Municipal	93.400	70
Ga West Municipality	Greater Accra	Municipal	93.100	71

	Governance			
Name	Region	Description	Score	Ranking
North-East Gonja District	Savannah	District	93.000	72
Central Tongu District	Volta	District	93.000	72
Bibiani-Ahwiaso-Bekwai Municipality	Western North	Municipal	93.000	72
Tema Metropolis	Greater Accra	Metropolitan	93.000	72
Nabdam District	Upper East	District	93.000	72
North Dayi District	Volta	District	93.000	72
Ledzekuku Municipality	Greater Accra	Municipal	93.000	72
Sefwi-Wiawso Municipality	Western North	Municipal	92.700	79
Suame Municipality	Ashanti	Municipal	92.600	80
Gomoa East District	Central	District	92.300	81
Banda District	Bono	District	92.200	82
Gomoa West District	Central	District	92.100	83
Ayawaso East District	Greater Accra	District	92.000	84
Ayawaso West Municipality	Greater Accra	Municipal	92.000	84
Lambussie District	Upper West	District	92.000	84
Kpandai District	Northern	District	92.000	84
Talensi District	Upper East	District	92.000	84
Builsa South District	Upper East	District	92.000	84
Central Gonja District	Savannah	District	92.000	84
Weija-Gbawe Municipality	Greater Accra	Municipal	92.000	84
Asokwa Municipality	Ashanti	Municipal	92.000	84
Sagnerigu Municipality	Northern	Municipal	91.800	93
Tolon District	Northern	District	91.700	94
Asunafo South District	Ahafo	District	91.600	95
Kpone-Katamanso Municipality	Greater Accra	Municipal	91.600	95
Bawku West District	Upper East	District	91.600	95
Achiase District	Eastern	District	91.500	98
Dormaa West District	Bono	District	91.400	99
Ejisu Municipality	Ashanti	Municipal	91.400	99
Awutu Senya District	Central	District	91.300	101
North Tongu District	Volta	District	91.200	102
Assin Fosu Municipality	Central	Municipal	91.100	103
South Tongu District	Volta	District	91.100	103
Nsawam Adoagyiri Municipality	Eastern	Municipal	91.100	103
Fanteakwa South District	Eastern	District	91.000	106
Agortime Ziope District	Volta	District	91.000	106
Birim South District	Eastern	District	91.000	106
Sunyani West Municipality	Bono	Municipal	91.000	106
Ayawaso Central Municipality	Greater Accra	Municipal	91.000	106
Ablekuma Central Municipality	Greater Accra	Municipal	91.000	106
Obuasi East District	Ashanti	District	91.000	106

	Governance			
Name	Region	Description	Score	Ranking
North Gonja District	Savannah	District	91.000	106
Krowor Municipality	Greater Accra	Municipal	91.000	106
Ada East District	Greater Accra	District	91.000	106
Hohoe Municipality	Volta	Municipal	90.900	116
Asutifi North District	Ahafo	District	90.800	117
Sekondi-Takoradi Metropolis	Western	Metropolitan	90.800	117
Atiwa East District	Eastern	District	90.500	119
Juaboso District	Western North	District	90.500	119
Tano South Municipality	Ahafo	Municipal	90.500	119
Adansi South District	Ashanti	District	90.400	122
Kwahu West Municipality	Eastern	Municipal	90.400	122
Upper Dekyira East Municipality	Central	Municipal	90.300	124
Korle-Klottey Municipality	Greater Accra	Municipal	90.300	124
Mamprugu-Moagduri District	North East	District	90.300	124
Wassa East District	Western	District	90.300	124
Asutifi South District	Ahafo	District	90.300	124
Ablekuma North Municipality	Greater Accra	Municipal	90.300	124
Gomoa Central Municipality	Central	Municipal	90.200	130
Ada West District	Greater Accra	District	90.200	130
Ga East Municipality	Greater Accra	Municipal	90.200	130
Mampong Municipality	Ashanti	Municipal	90.100	133
Adaklu District	Volta	District	90.000	134
Savelugu Municipality	Northern	Municipal	90.000	134
Ketu South Municipality	Volta	Municipal	90.000	134
Birim North District	Eastern	District	90.000	134
Bodi District	Western North	District	90.000	134
Afadzato South District	Volta	District	90.000	134
Kintampo North Municipality	Bono East	Municipal	90.000	134
Tempane District	Upper East	District	90.000	134
Bongo District	Upper East	District	90.000	134
Ketu North Municipality	Volta	Municipal	90.000	134
Akatsi North District	Volta	District	90.000	134
Asuogyaman District	Eastern	District	90.000	134
Pru East District	Bono East	District	90.000	134
Offinso North District	Ashanti	District	90.000	134
Abuakwa North Municipality	Eastern	Municipal	89.900	148
Atwima Kwanwoma District	Ashanti	District	89.800	149
Nadowli-Kaleo District	Upper West	District	89.300	150
Abuakwa South Municipality	Eastern	Municipal	89.100	151
Bosomtwe District	Ashanti	District	89.000	152
Kwadaso Municipality	Ashanti	Municipal	89.000	152

	Governance			
Name	Region	Description	Score	Ranking
Krachi Nchumuru District	Oti	District	89.000	152
Atwima Nwabiagya Municipality	Ashanti	Municipal	89.000	152
Daffiama-Bussie-Issa District	Upper West	District	88.900	156
Nandom Municipality	Upper West	Municipal	88.800	157
Offinso South Municipality	Ashanti	Municipal	88.800	157
Effutu Municipality	Central	Municipal	88.800	157
Agona West Municipality	Central	Municipal	88.200	160
Fanteakwa North District	Eastern	District	88.000	161
Mion District	Northern	District	88.000	161
Twifo Heman Lower Denkyira District	Central	District	88.000	161
Awutu Senya East Municipality	Central	Municipal	88.000	161
Ga South Municipality	Greater Accra	Municipal	87.900	165
Nzema East Municipality	Western	Municipal	87.900	165
Wa West District	Upper West	District	87.300	167
Sene East District	Bono East	District	87.100	168
Bole District	Savannah	District	87.000	169
Adansi North District	Ashanti	District	87.000	169
Asene-Manso-Akroso District	Eastern	District	87.000	169
Amenfi Central District	Western	District	86.600	172
Ellembele District	Western	District	86.600	172
Aowin Municipality	Western North	Municipal	86.100	174
Bolgatanga East District	Upper East	District	86.000	175
Assin North Municipality	Central	Municipal	85.800	176
Shama District	Western	District	85.700	177
Nkwanta South Municipality	Oti	Municipal	85.600	178
Chereponi District	North East	District	85.500	179
Agona East District	Central	District	85.400	180
Sissala West District	Upper West	District	85.400	180
Gushiegu Municipality	Northern	Municipal	85.400	180
Garu District	Upper East	District	85.400	180
Bunkpurugu-Nakpanduri District	North East	District	85.000	184
Binduri District	Upper East	District	85.000	184
Sissala East Municipality	Upper West	Municipal	85.000	184
Nanumba South District	Northern	District	85.000	184
Kwabre East Municipality	Ashanti	Municipal	84.800	188
Jaman North District	Bono	District	84.700	189
Jaman South Municipality	Bono	Municipal	84.600	190
Sekyere South District	Ashanti	District	84.200	191
Techiman South Municipality	Bono East	Municipal	84.100	192
Pru West District	Bono East	District	84.000	193
West Gonja Municipality	Savannah	Municipal	83.800	194

	Governance			
Name	Region	Description	Score	Ranking
Sefwi Akontombra District	Western North	District	83.700	195
Tano North Municipality	Ahafo	Municipal	83.400	196
Yunyoo-Nansuan District	North East	District	83.200	197
Upper West Akim District	Eastern	District	83.000	198
Kassena Nankana West District	Upper East	District	83.000	198
Kwahu Afram Plains North District	Eastern	District	82.500	200
West Mamprusi Municipality	North East	Municipal	82.200	201
Dormaa East District	Bono	District	82.000	202
Upper Manya Krobo District	Eastern	District	82.000	202
Zabzugu District	Northern	District	82.000	202
Ahanta West Municipality	Western	Municipal	81.900	205
Kadjebi District	Oti	District	81.600	206
Anloga District	Volta	District	81.600	206
Asunafo North Municipality	Ahafo	Municipal	81.400	208
Nkoranza North District	Bono East	District	81.400	208
Ningo-Prampram District	Greater Accra	District	81.400	208
Jomoro Municipality	Western	Municipal	81.000	211
Asokore Mampong Municipality	Ashanti	Municipal	81.000	211
Okaikwei North Municipality	Greater Accra	Municipal	80.800	213
Kwaebibirem Municipality	Eastern	Municipal	80.700	214
Wa East District	Upper West	District	80.600	215
Old Tafo Municipality	Ashanti	Municipal	80.600	215
Obuasi Municipality	Ashanti	Municipal	80.600	215
Cape Coast Metropolis	Central	Metropolitan	80.500	218
Sekyere Kumawu District	Ashanti	District	80.000	219
Effia-Kwesimintsim Municipality	Western	Municipal	80.000	219
South Dayi District	Volta	District	80.000	219
Prestea-Huni Valley Municipality	Western	Municipal	79.900	222
New Juaben South Municipality	Eastern	Municipal	79.400	223
Ahafo Ano North Municipality	Ashanti	Municipal	79.000	224
Asante Akim South Municipality	Ashanti	Municipal	79.000	224
Atwima Mponua District	Ashanti	District	78.200	226
Saboba District	Northern	District	78.000	227
Sekyere Afram Plains District	Ashanti	District	76.800	228
Akatsi South District	Volta	District	76.700	229
Twifo Ati-Morkwa District	Central	District	76.300	230
Nkoranza South Municipality	Bono East	Municipal	76.000	231
Akyemansa District	Eastern	District	75.200	232
Sawla-Tuna-Kalba District	Savannah	District	75.000	233
Asante Akim Central Municipality	Ashanti	Municipal	75.000	233
Nanton District	Northern	District	75.000	233

	Governance			
Name	Region	Description	Score	Ranking
New Juaben North Municipality	Eastern	Municipal	75.000	233
Krachi West District	Oti	District	75.000	233
Bia West District	Western North	District	74.900	238
Bekwai Asante Municipality	Ashanti	Municipal	74.400	239
Lawra Municipality	Upper West	Municipal	74.000	240
Guan District	Oti	District	73.500	241
Biakoye Nkonya District	Oti	District	72.500	242
Bosome Freho District	Ashanti	District	72.100	243
Juaben Municipality	Ashanti	Municipal	68.900	244
Sene West District	Bono East	District	68.900	244
Ekumfi District	Central	District	64.700	246
Akuapim South Municipality	Eastern	Municipal	64.300	247
Krachi East Municipality	Oti	Municipal	63.000	248
Sekyere Central District	Ashanti	District	61.300	249
Ahafo Ano South East District	Ashanti	District	61.300	249
Wenchi Municipality	Bono	Municipal	60.800	251
Assin South District	Central	District	60.000	252
Tamale Metropolis	Northern	Metropolitan	60.000	252
East Gonja Municipality	Savannah	Municipal	59.000	254
East Mamprusi Municipality	North East	Municipal	57.500	255
Kwahu Afram Plains South District	Eastern	District	54.400	256
Jirapa Municipality	Upper West	Municipal	51.700	257
Tatale-Sanguli District	Northern	District	47.700	258
Kintampo South District	Bono East	District	43.000	259
Yilo Krobo Municipality	Eastern	Municipal	29.100	260
Keta Municipality	Volta	Municipal	22.900	261

	Water			
Name	Region	Description	Score	Ranking
La Dade-Kotopon Municipality	Greater Accra	Municipal	100.000	1
Kpone-Katamanso Municipality	Greater Accra	Municipal	100.000	1
Mampong Municipality	Ashanti	Municipal	100.000	1
Ga North Municipality	Greater Accra	Municipal	100.000	1
Ablekuma West Municipality	Greater Accra	Municipal	100.000	1
Ablekuma North Municipality	Greater Accra	Municipal	100.000	1
Ayawaso Central Municipality	Greater Accra	Municipal	100.000	1
Korle-Klottey Municipality	Greater Accra	Municipal	100.000	1
Accra Metropolis	Greater Accra	Metropolitan	100.000	1
Effutu Municipality	Central	Municipal	100.000	1
Cape Coast Metropolis	Central	Metropolitan	100.000	1
Krowor Municipality	Greater Accra	Municipal	100.000	1
Gomoa West District	Central	District	99.590	13

	Water			
Name	Region	Description	Score	Ranking
Tema Metropolis	Greater Accra	Metropolitan	99.000	14
Mfantsiman Municipality	Central	Municipal	99.000	14
Ada East District	Greater Accra	District	98.000	16
Ekumfi District	Central	District	98.000	16
Gomoa Central Municipality	Central	Municipal	98.000	16
Obuasi Municipality	Ashanti	Municipal	98.000	16
Sekondi-Takoradi Metropolis	Western	Metropolitan	97.000	20
Nandom Municipality	Upper West	Municipal	97.000	20
Bolgatanga East District	Upper East	District	96.000	22
Ayawaso West Municipality	Greater Accra	Municipal	96.000	22
South Dayi District	Volta	District	96.000	22
Adansi North District	Ashanti	District	96.000	22
Asante Akim South Municipality	Ashanti	Municipal	96.000	22
Hohoe Municipality	Volta	Municipal	96.000	22
Atwima Kwanwoma District	Ashanti	District	95.000	28
Ablekuma Central Municipality	Greater Accra	Municipal	95.000	28
Dormaa Central Municipality	Bono	Municipal	95.000	28
Central Tongu District	Volta	District	95.000	28
Effia-Kwesimintsim Municipality	Western	Municipal	95.000	28
Sekyere South District	Ashanti	District	95.000	28
Weija-Gbawe Municipality	Greater Accra	Municipal	95.000	28
Wenchi Municipality	Bono	Municipal	94.000	35
Asene-Manso-Akroso District	Eastern	District	93.400	36
La Nkwantanang-Madina Municipality	Greater Accra	Municipal	93.000	37
Ho Municipality	Volta	Municipal	93.000	37
Atiwa East District	Eastern	District	92.400	39
Birim North District	Eastern	District	92.000	40
Nsawam Adoagyiri Municipality	Eastern	Municipal	92.000	40
Upper Denkyira West District	Central	District	92.000	40
Builsa South District	Upper East	District	92.000	40
Shama District	Western	District	92.000	40
Okaikwei North Municipality	Greater Accra	Municipal	91.033	45
Ashaiman Municipality	Greater Accra	Municipal	91.033	45
Ledzekuku Municipality	Greater Accra	Municipal	91.033	45
Adentan Municipality	Greater Accra	Municipal	91.033	45
Mpohor District	Western	District	90.500	49
Tema West Municipality	Greater Accra	Municipal	90.500	49
Wassa East District	Western	District	90.400	51
Savelugu Municipality	Northern	Municipal	90.100	52
Mamprugu-Moagduri District	North East	District	90.000	53
Tain District	Bono	District	90.000	53

	Water			
Name	Region	Description	Score	Ranking
Ahanta West Municipality	Western	Municipal	90.000	53
Biakoye Nkonya District	Oti	District	90.000	53
Assin Fosu Municipality	Central	Municipal	90.000	53
Yunyoo-Nansuan District	North East	District	90.000	53
Tano North Municipality	Ahafo	Municipal	89.800	59
Nanumba North Municipality	Northern	Municipal	89.000	60
Asutifi North District	Ahafo	District	89.000	60
Agona East District	Central	District	88.750	62
Assin South District	Central	District	88.000	63
Assin North Municipality	Central	Municipal	88.000	63
Jaman South Municipality	Bono	Municipal	88.000	63
Agona West Municipality	Central	Municipal	88.000	63
Ga Central Municipality	Greater Accra	Municipal	88.000	63
Juaboso District	Western North	District	87.400	68
Tano South Municipality	Ahafo	Municipal	87.200	69
Ga East Municipality	Greater Accra	Municipal	87.000	70
Berekum West District	Bono	District	87.000	70
Wassa Amenfi East Municipality	Western	Municipal	87.000	70
Sissala East Municipality	Upper West	Municipal	87.000	70
North Dayi District	Volta	District	87.000	70
Asuogyaman District	Eastern	District	87.000	70
Old Tafo Municipality	Ashanti	Municipal	87.000	70
Ada West District	Greater Accra	District	86.667	77
Ayawaso East District	Greater Accra	District	86.667	77
Aowin Municipality	Western North	Municipal	86.600	79
Anloga District	Volta	District	86.520	80
Sefwi Akontombra District	Western North	District	86.200	81
Asutifi South District	Ahafo	District	86.200	81
Dormaa West District	Bono	District	86.000	83
Ningo-Prampram District	Greater Accra	District	86.000	83
Bawku Municipality	Upper East	Municipal	86.000	83
Ayawaso North Municipality	Greater Accra	Municipal	86.000	83
Abuakwa South Municipality	Eastern	Municipal	86.000	83
Bongo District	Upper East	District	86.000	83
Asunafo South District	Ahafo	District	85.500	89
Kassena Nankana Municipality	Upper East	Municipal	85.500	89
Upper Dekyira East Municipality	Central	Municipal	85.375	91
Banda District	Bono	District	85.100	92
Bunkpurugu-Nakpanduri District	North East	District	85.000	93
Tarkwa-Nsuaem Municipality	Western	Municipal	85.000	93
North Tongu District	Volta	District	85.000	93

rth Gonja District Sava hum Municipality Easte ssena Nankana West District Uppe wer Manya Krobo District Easte radaso Municipality Asha rabre East Municipality Asha Igatanga Municipality Uppe ansi South District Asha	nti Ner East [nnah [nti Ner East [nti Ner East Ner East Ner East Ner East Ner East Ner West Ner West Ner West Ner East Ner Ner East Ner	Description Municipal District Municipal District Municipal Municipal	Score 85.000 85.000 85.000 85.000 85.000 85.000 85.000 85.000 85.000 84.667	93 93 93 93 93 93 93 93 93 93 105 106
ante Akim Central Municipality Asha anduri District Price of Conja District Asha Adduri District Conja Dis	nti Ner East [nnah [nti Ner East [nti Ner East Ner East Ner East Ner East Ner East Ner West Ner West Ner West Ner East Ner Ner East Ner	Municipal District Municipal District District Municipal Municipal Municipal Municipal Municipal District Municipal Municipal District Municipal	85.000 85.000 85.000 85.000 85.000 85.000 85.000 85.000 84.890	93 93 93 93 93 93 93 93 93 105
rth Gonja District Sava hum Municipality Easte ssena Nankana West District Uppe wer Manya Krobo District Easte radaso Municipality Asha rabre East Municipality Asha Igatanga Municipality Uppe ansi South District Asha	nnah [ern N er East E ern E nti N er East N er East N er East N er West N er West N er West N er Mer Mer Mer Mer Mer Mer Mer Mer Mer M	District Municipal District Municipal Municipal Municipal District Municipal Municipal Municipal	85.000 85.000 85.000 85.000 85.000 85.000 84.890	93 93 93 93 93 93 93 105
hum Municipality ssena Nankana West District Wer Manya Krobo District Yadaso Municipality Asha Yabre East Municipality Asha Igatanga Municipality Asha Igatanga Municipality Asha	ern Ner East Carn Carn Carn Carn Carn Carn Carn Carn	Municipal District Municipal Municipal Municipal District Municipal District Municipal	85.000 85.000 85.000 85.000 85.000 84.890 84.667	93 93 93 93 93 93 105
ssena Nankana West District Upperwer Manya Krobo District Easter Adaso Municipality Asha Pabre East Municipality Asha Igatanga Municipality Upperansi South District Asha	er East	District District Municipal Municipal Municipal District Municipal Municipal	85.000 85.000 85.000 85.000 85.000 84.890 84.667	93 93 93 93 93 93 105
wer Manya Krobo District Easte radaso Municipality Asha rabre East Municipality Asha Igatanga Municipality Uppe ansi South District Asha	ern [nti N nti N er East N nti [er West N er West N er West N er M	District Municipal Municipal Municipal District Municipal Municipal	85.000 85.000 85.000 85.000 84.890 84.667	93 93 93 93 93 105
radaso Municipality Asha rabre East Municipality Asha Igatanga Municipality Uppe ansi South District Asha	nti N nti N er East N nti E er West N er West N ern N	Municipal Municipal Municipal District Municipal Municipal	85.000 85.000 85.000 84.890 84.667	93 93 93 105 106
rabre East Municipality Asha Igatanga Municipality Uppe ansi South District Asha	nti Ner East Ner East Ner West Ner West Ner Mest Ner	Municipal Municipal District Municipal Municipal	85.000 85.000 84.890 84.667	93 93 105 106
lgatanga Municipality Uppe ansi South District Asha	er East N nti E er West N er West N ern N	Municipal District Municipal Municipal	85.000 84.890 84.667	93 105 106
ansi South District Asha	nti [er West N er West N ern N	District Municipal Municipal	84.890 84.667	105 106
	er West Ner West Ner West Nern N	Municipal Municipal	84.667	106
a Municipality Uppe	er West Nern N	Municipal		
	ern N	•	84.667	106
apa Municipality Uppe	Γ	Municipal		-
ema East Municipality West			84.614	108
West District Volta		District	84.300	109
estea-Huni Valley Municipality West	ern N	Municipal	84.300	109
dowli-Kaleo District Uppe	er West [District	83.000	111
vima Nwabiagya Municipality Asha	nti N	Municipal	83.000	111
rahu South District Easte	ern [District	83.000	111
moa East District Cent	ral [District	82.667	114
gya-Kwabre North District Asha	nti [District	82.500	115
bdam District Uppe	er East [District	82.000	116
ımako-Enyan-Essiam District Cent	ral [District	82.000	116
wa West District Easte	ern [District	82.000	116
male Metropolis Nortl	nern N	Metropolitan	81.300	119
mpane District Uppe	er East 📁	District	81.209	120
le District Sava	nnah [District	81.000	121
vima Mponua District Asha	nti [District	81.000	121
kyere Kumawu District Asha	nti [District	80.000	123
wku West District Uppe	er East 📁	District	80.000	123
nansie Central District Asha	nti [District	80.000	123
gya Kwabre South District Asha	nti [District	80.000	123
rofuom District Asha	nti [District	80.000	123
nansie West District Asha	nti [District	80.000	123
ansi Asokwa District Asha	nti [District	80.000	123
ntampo North Municipality Bond	East N	Municipal	79.000	130
oranza North District Bond	East [District	79.000	130
w Juaben South Municipality Easte	ern N	Municipal	79.000	130
ilsa North District Uppe	er East [District	79.000	130
moro Municipality West	ern N	Municipal	78.000	134
afo Ano South-West District Asha	nti [District	78.000	134
chiman North District Bond	East [District	78.000	134

	Water			
Name	Region	Description	Score	Ranking
West Mamprusi Municipality	North East	Municipal	78.000	134
Jasikan District	Oti	District	78.000	134
Asikuma-Odoben-Brakwa District	Central	District	78.000	134
Sissala West District	Upper West	District	78.000	134
Akyemansa District	Eastern	District	77.500	141
Kpando Municipality	Volta	Municipal	77.250	142
Keta Municipality	Volta	Municipal	77.250	142
Sagnerigu Municipality	Northern	Municipal	77.033	144
Gushiegu Municipality	Northern	Municipal	77.033	144
Asokwa Municipality	Ashanti	Municipal	77.000	146
Sunyani Municipality	Bono	Municipal	77.000	146
Wa West District	Upper West	District	76.000	148
Amenfi Central District	Western	District	76.000	148
Sefwi-Wiawso Municipality	Western North	Municipal	76.000	148
Nkwanta South Municipality	Oti	Municipal	76.000	148
Awutu Senya District	Central	District	76.000	148
Shai-Osudoku District	Greater Accra	District	76.000	148
Wa East District	Upper West	District	76.000	148
Akatsi South District	Volta	District	75.500	155
Ejura Sekyedumase District	Ashanti	District	75.307	156
Obuasi East District	Ashanti	District	75.307	156
Sekyere Central District	Ashanti	District	75.307	156
Asante Akim North District	Ashanti	District	75.307	156
Yilo Krobo Municipality	Eastern	Municipal	75.270	160
Kwahu West Municipality	Eastern	Municipal	75.270	160
Akuapim North Municipality	Eastern	Municipal	75.270	160
Upper Manya Krobo District	Eastern	District	75.000	163
Kintampo South District	Bono East	District	75.000	163
New Juaben North Municipality	Eastern	Municipal	75.000	163
Bekwai Asante Municipality	Ashanti	Municipal	75.000	163
Chereponi District	North East	District	75.000	163
Offinso South Municipality	Ashanti	Municipal	75.000	163
Komenda-Edina-Eguafo-Abirem Municipality	Central	Municipal	75.000	163
Tolon District	Northern	District	75.000	163
Ahafo Ano North Municipality	Ashanti	Municipal	75.000	163
Kwaebibirem Municipality	Eastern	Municipal	75.000	163
Kumasi Metropolis	Ashanti	Metropolitan	74.530	173
Lambussie District	Upper West	District	74.200	174
				100
Talensi District	Upper East	District	73.300	175
Talensi District Asunafo North Municipality	Upper East Ahafo	District Municipal	73.300 73.200	175

	Water			
Name	Region	Description	Score	Ranking
Okere District	Eastern	District	73.130	177
Denkyembour District	Eastern	District	73.130	177
Bibiani-Ahwiaso-Bekwai Municipality	Western North	Municipal	73.000	180
Wassa Amenfi West Municipality	Western	Municipal	73.000	180
Bosomtwe District	Ashanti	District	73.000	180
Guan District	Oti	District	72.625	183
Kadjebi District	Oti	District	72.625	183
Nkwanta North District	Oti	District	72.625	183
Achiase District	Eastern	District	72.500	186
Akuapim South Municipality	Eastern	Municipal	72.400	187
Bodi District	Western North	District	72.320	188
Berekum East Municipality	Bono	Municipal	72.000	189
Twifo Ati-Morkwa District	Central	District	72.000	189
Abuakwa North Municipality	Eastern	Municipal	72.000	189
Sunyani West Municipality	Bono	Municipal	72.000	189
Kwahu East District	Eastern	District	72.000	189
Ejisu Municipality	Ashanti	Municipal	71.300	194
Karaga District	Northern	District	71.000	195
Bia East District	Western North	District	71.000	195
Bosome Freho District	Ashanti	District	70.400	197
Sekyere East District	Ashanti	District	70.150	198
Abura-Asebu-Kwamankese District	Central	District	70.000	199
Asokore Mampong Municipality	Ashanti	Municipal	70.000	199
Afadzato South District	Volta	District	70.000	199
Oforikrom Municipality	Ashanti	Municipal	70.000	199
Lawra Municipality	Upper West	Municipal	70.000	199
Upper West Akim District	Eastern	District	69.000	204
Fanteakwa North District	Eastern	District	69.000	204
Nkoranza South Municipality	Bono East	Municipal	69.000	204
Garu District	Upper East	District	68.000	207
Dormaa East District	Bono	District	68.000	207
Birim South District	Eastern	District	67.800	209
Pusiga District	Upper East	District	67.000	210
East Mamprusi Municipality	North East	Municipal	67.000	210
Ellembele District	Western	District	66.400	212
Central Gonja District	Savannah	District	66.050	213
Ga South Municipality	Greater Accra	Municipal	66.000	214
Ahafo Ano South East District	Ashanti	District	65.000	215
Ketu North Municipality	Volta	Municipal	65.000	215
Twifo Heman Lower Denkyira District	Central	District	65.000	215
Sene West District	Bono East	District	65.000	215

	Water			
Name	Region	Description	Score	Ranking
Akatsi North District	Volta	District	65.000	215
Sene East District	Bono East	District	65.000	215
Atebubu-Amantin Municipality	Bono East	Municipal	65.000	215
South Tongu District	Volta	District	64.100	222
Sekyere Afram Plains District	Ashanti	District	63.000	223
Bia West District	Western North	District	62.000	224
Krachi West District	Oti	District	62.000	224
Krachi Nchumuru District	Oti	District	60.500	226
Pru West District	Bono East	District	60.000	227
Juaben Municipality	Ashanti	Municipal	59.000	228
Adaklu District	Volta	District	59.000	228
Birim Central Municipality	Eastern	Municipal	58.300	230
Pru East District	Bono East	District	58.000	231
West Akim Municipality	Eastern	Municipal	58.000	231
Daffiama-Bussie-Issa District	Upper West	District	58.000	231
Krachi East Municipality	Oti	Municipal	56.000	234
Suaman District	Western North	District	55.000	235
Amansie South District	Ashanti	District	55.000	235
Ketu South Municipality	Volta	Municipal	55.000	235
Kpandai District	Northern	District	54.000	238
Offinso North District	Ashanti	District	52.500	239
West Gonja Municipality	Savannah	Municipal	52.180	240
East Gonja Municipality	Savannah	Municipal	52.180	240
Jaman North District	Bono	District	52.000	242
Yendi Municipality	Northern	Municipal	52.000	242
Techiman South Municipality	Bono East	Municipal	51.700	244
North-East Gonja District	Savannah	District	49.100	245
Sawla-Tuna-Kalba District	Savannah	District	49.100	245
Agortime Ziope District	Volta	District	49.000	247
Awutu Senya East Municipality	Central	Municipal	45.000	248
Fanteakwa South District	Eastern	District	43.000	249
Kwahu Afram Plains South District	Eastern	District	42.610	250
Ga West Municipality	Greater Accra	Municipal	42.100	251
Mion District	Northern	District	41.222	252
Tatale-Sanguli District	Northern	District	41.222	252
Zabzugu District	Northern	District	41.222	252
Saboba District	Northern	District	41.222	252
Kumbungu District	Northern	District	41.222	252
Atwima Nwabiagya North District	Ashanti	District	40.000	257
Kwahu Afram Plains North District	Eastern	District	40.000	257
Suame Municipality	Ashanti	Municipal	28.000	259

	Water			
Name	Region	Description	Score	Ranking
Nanumba South District	Northern	District	5.000	260
Nanton District	Northern	District	1.110	261

	Energy			
Name	Region	Description	Score	Ranking
Effutu Municipality	Central	Municipal	100.000	1
Okaikwei North Municipality	Greater Accra	Municipal	100.000	1
Ablekuma West Municipality	Greater Accra	Municipal	100.000	1
Ekumfi District	Central	District	100.000	1
Old Tafo Municipality	Ashanti	Municipal	100.000	1
Wassa Amenfi East Municipality	Western	Municipal	100.000	1
Tarkwa-Nsuaem Municipality	Western	Municipal	100.000	1
Ayawaso Central Municipality	Greater Accra	Municipal	100.000	1
Ga East Municipality	Greater Accra	Municipal	100.000	1
Asokwa Municipality	Ashanti	Municipal	100.000	1
Accra Metropolis	Greater Accra	Metropolitan	100.000	1
Ablekuma North Municipality	Greater Accra	Municipal	100.000	1
Krowor Municipality	Greater Accra	Municipal	100.000	1
Cape Coast Metropolis	Central	Metropolitan	100.000	1
Wassa Amenfi West Municipality	Western	Municipal	100.000	1
Ayawaso East District	Greater Accra	District	100.000	1
Kwadaso Municipality	Ashanti	Municipal	100.000	1
Komenda-Edina-Eguafo-Abirem Municipality	Central	Municipal	100.000	1
Ayawaso North Municipality	Greater Accra	Municipal	100.000	1
Ga North Municipality	Greater Accra	Municipal	100.000	1
Tema West Municipality	Greater Accra	Municipal	100.000	1
Korle-Klottey Municipality	Greater Accra	Municipal	100.000	1
Ashaiman Municipality	Greater Accra	Municipal	100.000	1
Abuakwa North Municipality	Eastern	Municipal	100.000	1
Kpone-Katamanso Municipality	Greater Accra	Municipal	100.000	1
Ho Municipality	Volta	Municipal	100.000	1
La Dade-Kotopon Municipality	Greater Accra	Municipal	100.000	1
Kumasi Metropolis	Ashanti	Metropolitan	100.000	1
Ablekuma Central Municipality	Greater Accra	Municipal	100.000	1
Effia-Kwesimintsim Municipality	Western	Municipal	100.000	1
Ga Central Municipality	Greater Accra	Municipal	99.900	31
Mfantsiman Municipality	Central	Municipal	99.700	32
Jomoro Municipality	Western	Municipal	99.500	33
Asene-Manso-Akroso District	Eastern	District	99.300	34
Abuakwa South Municipality	Eastern	Municipal	99.200	35
Akyemansa District	Eastern	District	99.100	36
Hohoe Municipality	Volta	Municipal	99.000	37

Energy					
Name	Region	Description	Score	Ranking	
Obuasi Municipality	Ashanti	Municipal	99.000	37	
Ayawaso West Municipality	Greater Accra	Municipal	99.000	37	
Tema Metropolis	Greater Accra	Metropolitan	99.000	37	
La Nkwantanang-Madina Municipality	Greater Accra	Municipal	98.895	41	
Ga South Municipality	Greater Accra	Municipal	98.895	41	
Gomoa West District	Central	District	98.720	43	
Ningo-Prampram District	Greater Accra	District	98.200	44	
Mampong Municipality	Ashanti	Municipal	98.000	45	
Kwabre East Municipality	Ashanti	Municipal	98.000	45	
Birim North District	Eastern	District	98.000	45	
New Juaben South Municipality	Eastern	Municipal	98.000	45	
Birim South District	Eastern	District	98.000	45	
Ledzekuku Municipality	Greater Accra	Municipal	98.000	45	
Aowin Municipality	Western North	Municipal	98.000	45	
Sekondi-Takoradi Metropolis	Western	Metropolitan	98.000	45	
Asutifi South District	Ahafo	District	97.890	53	
Achiase District	Eastern	District	97.500	54	
Nzema East Municipality	Western	Municipal	97.071	55	
North Tongu District	Volta	District	97.000	56	
Atwima Kwanwoma District	Ashanti	District	97.000	56	
Obuasi East District	Ashanti	District	97.000	56	
Birim Central Municipality	Eastern	Municipal	97.000	56	
Ada East District	Greater Accra	District	97.000	56	
Juaboso District	Western North	District	97.000	56	
Awutu Senya District	Central	District	97.000	56	
Shama District	Western	District	96.700	63	
Asokore Mampong Municipality	Ashanti	Municipal	96.000	64	
Bosomtwe District	Ashanti	District	96.000	64	
Afigya-Kwabre North District	Ashanti	District	96.000	64	
Jaman North District	Bono	District	96.000	64	
Central Tongu District	Volta	District	95.000	68	
Mamprugu-Moagduri District	North East	District	95.000	68	
Sissala East Municipality	Upper West	Municipal	95.000	68	
Upper Denkyira West District	Central	District	95.000	68	
Kwahu East District	Eastern	District	95.000	68	
Biakoye Nkonya District	Oti	District	95.000	68	
Adentan Municipality	Greater Accra	Municipal	95.000	68	
Weija-Gbawe Municipality	Greater Accra	Municipal	95.000	68	
Suhum Municipality	Eastern	Municipal	95.000	68	
Tain District	Bono	District	95.000	68	
Bibiani-Ahwiaso-Bekwai Municipality	Western North	Municipal	94.000	78	

	Energy			
Name	Region	Description	Score	Ranking
Adaklu District	Volta	District	94.000	78
Asante Akim South Municipality	Ashanti	Municipal	94.000	78
Juaben Municipality	Ashanti	Municipal	93.300	81
Amansie West District	Ashanti	District	92.300	82
Bosome Freho District	Ashanti	District	92.220	83
Adansi Asokwa District	Ashanti	District	92.000	84
Lower Manya Krobo District	Eastern	District	92.000	84
Atiwa West District	Eastern	District	92.000	84
Berekum West District	Bono	District	92.000	84
Upper Dekyira East Municipality	Central	Municipal	91.457	88
Assin North Municipality	Central	Municipal	91.457	88
South Dayi District	Volta	District	91.000	90
Ga West Municipality	Greater Accra	Municipal	91.000	90
Sunyani West Municipality	Bono	Municipal	91.000	90
Bekwai Asante Municipality	Ashanti	Municipal	91.000	90
Dormaa Central Municipality	Bono	Municipal	91.000	90
Yilo Krobo Municipality	Eastern	Municipal	90.920	95
New Juaben North Municipality	Eastern	Municipal	90.920	95
Kwahu West Municipality	Eastern	Municipal	90.920	95
Sekyere East District	Ashanti	District	90.700	98
East Mamprusi Municipality	North East	Municipal	90.000	99
Afigya Kwabre South District	Ashanti	District	90.000	99
Ahanta West Municipality	Western	Municipal	90.000	99
Sekyere Kumawu District	Ashanti	District	90.000	99
Akuapim South Municipality	Eastern	Municipal	90.000	99
Asuogyaman District	Eastern	District	90.000	99
Agona West Municipality	Central	Municipal	90.000	99
Pru East District	Bono East	District	90.000	99
West Mamprusi Municipality	North East	Municipal	90.000	99
Kadjebi District	Oti	District	90.000	99
Prestea-Huni Valley Municipality	Western	Municipal	90.000	99
Amansie South District	Ashanti	District	90.000	99
Pru West District	Bono East	District	90.000	99
Ada West District	Greater Accra	District	90.000	99
Anloga District	Volta	District	89.700	113
Techiman North District	Bono East	District	89.000	114
Gomoa Central Municipality	Central	Municipal	89.000	114
Akuapim North Municipality	Eastern	Municipal	89.000	114
Suame Municipality	Ashanti	Municipal	88.719	117
Keta Municipality	Volta	Municipal	88.500	118
Sefwi-Wiawso Municipality	Western North	Municipal	88.500	118

	Energy			
Name	Region	Description	Score	Ranking
Ketu South Municipality	Volta	Municipal	88.500	118
Sefwi Akontombra District	Western North	District	88.500	118
Dormaa West District	Bono	District	88.300	122
Jaman South Municipality	Bono	Municipal	88.300	122
Pusiga District	Upper East	District	88.200	124
Nsawam Adoagyiri Municipality	Eastern	Municipal	88.000	125
Ho West District	Volta	District	87.400	126
Bolgatanga East District	Upper East	District	87.350	127
Oforikrom Municipality	Ashanti	Municipal	86.700	128
Wenchi Municipality	Bono	Municipal	86.325	129
Berekum East Municipality	Bono	Municipal	86.325	129
Bawku Municipality	Upper East	Municipal	85.800	131
Bolgatanga Municipality	Upper East	Municipal	85.800	131
Kassena Nankana Municipality	Upper East	Municipal	85.800	131
Amenfi Central District	Western	District	85.100	134
Abura-Asebu-Kwamankese District	Central	District	85.000	135
Wassa East District	Western	District	85.000	135
Okere District	Eastern	District	85.000	135
Atiwa East District	Eastern	District	85.000	135
Atwima Nwabiagya Municipality	Ashanti	Municipal	85.000	135
Twifo Heman Lower Denkyira District	Central	District	85.000	135
Gomoa East District	Central	District	84.387	141
North Dayi District	Volta	District	84.000	142
Offinso North District	Ashanti	District	84.000	142
Kwaebibirem Municipality	Eastern	Municipal	83.000	144
Asutifi North District	Ahafo	District	83.000	144
Assin South District	Central	District	82.800	146
Atebubu-Amantin Municipality	Bono East	Municipal	82.000	147
Akatsi North District	Volta	District	82.000	147
Bawku West District	Upper East	District	82.000	147
Awutu Senya East Municipality	Central	Municipal	81.500	150
Banda District	Bono	District	81.000	151
Asunafo South District	Ahafo	District	81.000	151
Ejura Sekyedumase District	Ashanti	District	80.146	153
Asante Akim North District	Ashanti	District	80.146	153
Sekyere Afram Plains District	Ashanti	District	80.146	153
Fanteakwa South District	Eastern	District	80.062	156
Fanteakwa North District	Eastern	District	80.062	156
Upper West Akim District	Eastern	District	80.062	156
Assin Fosu Municipality	Central	Municipal	80.000	159
Ejisu Municipality	Ashanti	Municipal	80.000	159

	Energy			
Name	Region	Description	Score	Ranking
Tamale Metropolis	Northern	Metropolitan	80.000	159
Kumbungu District	Northern	District	80.000	159
Kwahu South District	Eastern	District	80.000	159
Denkyembour District	Eastern	District	80.000	159
Shai-Osudoku District	Greater Accra	District	80.000	159
Karaga District	Northern	District	80.000	159
Atwima Mponua District	Ashanti	District	80.000	159
South Tongu District	Volta	District	79.300	168
Ketu North Municipality	Volta	Municipal	79.000	169
Amansie Central District	Ashanti	District	79.000	169
Bodi District	Western North	District	78.160	171
Agona East District	Central	District	76.740	172
Ellembele District	Western	District	76.000	173
Kpando Municipality	Volta	Municipal	76.000	173
Atwima Nwabiagya North District	Ashanti	District	75.000	175
Nabdam District	Upper East	District	75.000	175
Sunyani Municipality	Bono	Municipal	75.000	175
Bongo District	Upper East	District	75.000	175
Bia East District	Western North	District	75.000	175
Ahafo Ano South-West District	Ashanti	District	75.000	175
Builsa South District	Upper East	District	74.000	181
Asikuma-Odoben-Brakwa District	Central	District	74.000	181
Talensi District	Upper East	District	74.000	181
Agortime Ziope District	Volta	District	74.000	181
Adansi North District	Ashanti	District	73.000	185
Guan District	Oti	District	72.800	186
Nkwanta North District	Oti	District	72.800	186
Nandom Municipality	Upper West	Municipal	71.750	188
Jirapa Municipality	Upper West	Municipal	71.750	188
Wa Municipality	Upper West	Municipal	71.750	188
Nkoranza South Municipality	Bono East	Municipal	71.500	191
Techiman South Municipality	Bono East	Municipal	71.500	191
Kintampo South District	Bono East	District	70.708	193
Bole District	Savannah	District	70.000	194
Nanumba North Municipality	Northern	Municipal	70.000	194
Ahafo Ano North Municipality	Ashanti	Municipal	70.000	194
Twifo Ati-Morkwa District	Central	District	70.000	194
East Gonja Municipality	Savannah	Municipal	70.000	194
West Akim Municipality	Eastern	Municipal	70.000	194
West Gonja Municipality	Savannah	Municipal	70.000	194
Afadzato South District	Volta	District	70.000	194

Energy				
Name	Region	Description	Score	Ranking
Lambussie District	Upper West	District	70.000	194
Asante Akim Central Municipality	Ashanti	Municipal	70.000	194
Krachi Nchumuru District	Oti	District	69.000	204
Suaman District	Western North	District	69.000	204
Adansi South District	Ashanti	District	67.000	206
Savelugu Municipality	Northern	Municipal	66.000	207
Sissala West District	Upper West	District	65.200	208
Sene East District	Bono East	District	65.000	209
Jasikan District	Oti	District	65.000	209
Ayensuano District	Eastern	District	65.000	209
Sene West District	Bono East	District	65.000	209
Garu District	Upper East	District	64.595	213
Tolon District	Northern	District	64.000	214
Ajumako-Enyan-Essiam District	Central	District	64.000	214
Chereponi District	North East	District	63.200	216
Akatsi South District	Volta	District	62.000	217
Bia West District	Western North	District	61.300	218
Kintampo North Municipality	Bono East	Municipal	61.000	219
Offinso South Municipality	Ashanti	Municipal	58.500	220
Nadowli-Kaleo District	Upper West	District	58.000	221
Ahafo Ano South East District	Ashanti	District	58.000	221
Tano North Municipality	Ahafo	Municipal	57.000	223
Builsa North District	Upper East	District	55.000	224
Dormaa East District	Bono	District	55.000	224
Nkwanta South Municipality	Oti	Municipal	54.900	226
Sekyere South District	Ashanti	District	53.000	227
Nanton District	Northern	District	51.529	228
Saboba District	Northern	District	51.529	228
Kpandai District	Northern	District	51.529	228
Nanumba South District	Northern	District	50.000	231
Akrofuom District	Ashanti	District	50.000	231
Sagnerigu Municipality	Northern	Municipal	49.730	233
Yendi Municipality	Northern	Municipal	49.000	234
Lawra Municipality	Upper West	Municipal	48.500	235
Tano South Municipality	Ahafo	Municipal	48.200	236
Mpohor District	Western	District	46.000	237
Sekyere Central District	Ashanti	District	46.000	237
Daffiama-Bussie-Issa District	Upper West	District	46.000	237
Binduri District	Upper East	District	45.000	240
Krachi West District	Oti	District	45.000	240
Kassena Nankana West District	Upper East	District	45.000	240

	Energy			
Name	Region	Description	Score	Ranking
Bunkpurugu-Nakpanduri District	North East	District	42.000	243
Zabzugu District	Northern	District	40.000	244
Kwahu Afram Plains South District	Eastern	District	38.850	245
Sawla-Tuna-Kalba District	Savannah	District	38.367	246
Central Gonja District	Savannah	District	38.367	246
Krachi East Municipality	Oti	Municipal	38.000	248
Wa West District	Upper West	District	37.300	249
Asunafo North Municipality	Ahafo	Municipal	37.250	250
Mion District	Northern	District	35.000	251
Kwahu Afram Plains North District	Eastern	District	35.000	251
Upper Manya Krobo District	Eastern	District	31.300	253
Wa East District	Upper West	District	28.500	254
Nkoranza North District	Bono East	District	25.250	255
North Gonja District	Savannah	District	23.100	256
North-East Gonja District	Savannah	District	22.000	257
Gushiegu Municipality	Northern	Municipal	13.920	258
Tatale-Sanguli District	Northern	District	11.700	259
Tempane District	Upper East	District	10.000	260
Yunyoo-Nansuan District	North East	District	5.000	261







