

# **2020 DISTRICT LEAGUE TABLE**

Generating Evidence for Addressing Unequal Access to Services and Development Opportunities for Children





# 2020 DISTRICT LEAGUE TABLE

# GENERATING EVIDENCE FOR ADDRESSING UNEQUAL ACCESS TO SERVICES AND DEVELOPMENT OPPORTUNITIES FOR CHILDREN

National Development Planning Commission (NDPC) and UNICEF Ghana

December 2021

#### **FOREWORD**

The National Development Planning Commission (NDPC) and the United Nations Children's Fund (UNICEF) have been collaborating over the years to enhance the monitoring and evaluation (M&E) of performance indicators at the national and subnational levels, and build capacity towards an effective and efficient M&E system, among others. One of the objectives of the collaboration is to strengthen a multipurpose system, which supports the generation of evidence to inform decision-making at national and district levels, towards more effective and well-targeted resource allocation.

In 2014, UNICEF introduced the District League Table (DLT) index, in collaboration with the Ghana Center for Democratic Development (CDD-Ghana). This initiative supported NDPC's role in monitoring and evaluating development outcomes at the subnational level, by highlighting the inequalities and disparities in the wellbeing of people across the country. The DLT provides a multi-sectoral, integrated assessment of how Ghana is developing across all its 260¹ Districts, based on selected sectors and indicators.

Overtime, the DLT has become an important tool in promoting transparency, accountability and evidence-based decision-making at the national and subnational levels. It has been providing citizens with a platform to demand answers from metropolitan, municipal, and district assemblies (MMDAs) in relation to the status of their wellbeing. It has set up an interactive relationship and interface between national and local priorities, as they relate to the broad objective of the National Medium-Term Development Policy Framework "Creating Prosperity and Equal Opportunity for All".

The recognition of the DLT index as an advocacy tool has informed national dialogue, provided direction and information on highlighted sectors of Ghana's development across the country, and has revealed those that lag behind in specific areas of development. Significant efforts have also been made to enhance the quality of the analysis, despite challenges related to the availability, regularity, and accuracy of administrative data on development outcomes at the district level.

The 2020 version of the DLT has assessed seventeen (17) indicators under five (5) sectors, with a focus on the survival and development of children. The selected indicators have also been broadened to incorporate Sustainable Development Goals and the Agenda 2063 indicators, to generate appropriate district level data and analysis for achieving these international commitments.

The NDPC, in collaboration with UNICEF and all partners, is committed to owning and sustaining the process to ensure that the DLT serves as one of the official assessment tools for determining the level of disparities in development across the districts. It shall serve as an important reference point for more equitable resource allocation and social investment, to reduce disparities across the country.

Together, let's use this assessment tool to ensure that no child and no vulnerable group are left behind in achieving Ghana's medium-term national development goals and the SDGs.

Dr. Kodjo Mensah-Abrampa

Director-General, NDPC

<sup>1</sup> The Guan District was created before the publication of the report, but not early enough to obtain specific data for the district. So, the ranking excludes Guan District

#### **ACKNOWLEDGEMENTS**

The District League Table is jointly produced by the National Development Planning Commission (NDPC) and UNICEF Ghana. The support and contributions of all the Ministries, Departments and Agencies (MDAs) who participated in the District League Table report preparation process by sharing data and advice are immensely appreciated. These include the Ministry of Gender, Children and Social Protection, Ministry of Local Government, Decentralization and Rural Development, Ministry of Education, Ghana Education Service, Ministry of Health, Ministry of Sanitation and Water Resources, Ghana Health Services, Community Water and Sanitation Agency, Office of Head of Local Government Services, Department of Children and Ghana Statistical Service. Further, MMDAs are acknowledged for the submission of reports that provided valuable information for the District League Table.

This report has been made possible with the technical expertise from Dr. Kwadwo Opoku, University of Ghana, DLT steering Committee, the Technical Working Group from selected MDAs and the Social Policy and M&E units of UNICEF Ghana.

# TABLE OF CONTENTS

Fore	word		iv
Ackn	owledge	ements	V
	utive Su		viii
1.	Introd	luction	1
2.	Metho	odology	4
	2.1.	Data Cleaning, Standardization and Indicator Selection	4
	2.2.	Calculation of Sectoral Index Scores for Each District	5
	2.3.	Derivation of DLT Index Score for Each District	5
3.	Secto	r Analysis	6
	3.1.	Education	6
	3.1.1.	District Analysis	6
	3.1.2.	Regional Analysis	9
	3.2.	Health	11
	3.2.1.	District Analysis	11
	3.2.2.	Regional Analysis	13
	3.3.	Water and Sanitation	15
	3.3.1.	District Analysis	15
	3.3.2.	Regional Analysis	17
	3.4.	Information and Communication Technology (ICT)	19
	3.4.1.	District Analysis	19
	3.4.2.	Regional Analysis	21
	3.5.	Governance	23
	3.5.1.	District Analysis	23
	3.5.2.	Regional Analysis	25
4.	Total	DLT Score and Ranking	27
	4.1.	District Total DLT Analysis	27
	4.2.	Regional total DLT Analysis	29
5.	Concl	usions and Recommendations	31
Anne	x I: Distr	ict DLT Total and Sectoral Scores	32
		rict DLT Total Scores and Ranking by Region	74
		trict DLT Total Scores and Ranking by District, Municipal/Metropolitan	116

List of Tables	
Table 1: Sectors and indicators used for DLT	3
Table 2: Top 10 MMDs in Education Sector	6
Table 3: Ten 10 Least Scoring MMDs in Education Sector	7
Table 4: Top 10 MMDs in Health Sector	11
Table 5: Ten (10) MMDs with the Least Scores in Health Sector	11
Table 6: Top 10 MMDs in Water and Sanitation Sector	15
Table 7: Lowest Scoring 10 MMDs in Water and Sanitation Sector	15
Table 8: Top 10 MMDs in ICT Sector	19
Table 9: Lowest Scoring 10 MMDs in ICT Sector	19
Table 10: Top 10 MMDs in Governance Sector	23
Table 11: Lowest Scoring 10 MMDs in Governance Sector	23
Table 12: Top 10 MMDs in DLT Scores	27
Table 13: Ten Districts with the Least Score in DLT	29
Table 14: Regional DLT Scores and Ranking	29
List of Figures	
Figure 1: Education Scores by Region	9
Figure 2: Health Performance by Region	13
Figure 3: Water and Sanitation by Region	17
Figure 4: ICT Performance by Region	21
Figure 5: Governance Performance by Region	25
List of Maps	
Map 1: Map of Ghana indicating the distribution of Education sector scores	8
Map 2: Regional Distribution of Education	10
Map 3: District Distribution of Health Ranking	12
Map 4: Health Performance in Health Sector	14
Map 5: Water and Sanitation	16
Map 6: Region: Water and Sanitation	18
Map 7: ICT Sector	20
Map 8: ICT	22
Map 9: Governance by District	24
Map 10: Governance	26
Map 11: Distribution of Total DLT according to Districts Ranking	28
Map 12: Regional DLT Ranking	30

#### **EXECUTIVE SUMMARY**

The District League Table (DLT) is a tool that provides an overall assessment of disparities in national development in Ghana, by ranking all the 260 districts to determine the most developed and most challenged across the five sectors on which they were assessed. The DLT seeks to provide evidence regarding the levels of disparities across the regions and subnational, for use in informing the formulation of development plans and budgets at national and subnational levels. The report could also help promote more equitable and efficient resource allocation and expenditures. This year's DLT has its theme focusing on child inclusive development, as part of efforts to reduce inequalities and disparities among children across the country.

The specific objectives of the DLT are:

- 1. To enable Government gain better understanding of the status of wellbeing across the districts in the country;
- 2. To provide the evidence and basis for more equitable resource allocation and social investment to reduce disparities between districts;
- 3. To increase social accountability around service delivery between national/local government and citizens; and
- 4. To improve state responsiveness in development and service delivery at the district level.

The 2020 DLT, like the previous edition, goes beyond the overall scores and rankings of each district. It has also analyzed, reported on, and mapped out the sector level rankings, showing the level of wellbeing of the population for each district in the selected sectors. Additionally, there is also a regional ranking to show how the districts are performing within their respective regions. Metropolitants, Municipals and Districts are also ranked separately in order to demonstrate how they compare with their peers.

The 2020 edition of the DLT has a focus on child related indicators and aims at highlighting the inequalities and disparities among children across the 260 districts. The analysis for the DLT has been strengthened this year to provide a more comprehensive and realistic assessment of the level of social services and infrastructure across the districts. This was done through the exemption of some sectors and their related indicators, while including some catalytical sectors for the analysis<sup>2</sup>.

The 2020 DLT covers five sectors (education, health, water and sanitation, information and communication technology, and governance) and the number of indicators has increased from nine (9) in the 2018/2019 edition to seventeen (17), thereby significantly increasing the reliability and acceptability of the ranking in wellbeing across the 260 districts. A factor analysis methodology was applied, thus providing appropriate weights for each indicator in each sector.

The data values for the indicators were collated from the MDAs and MMDAs on the five sectors. It must be emphasized that the DLT is not computed through a survey but uses administrative data which is generated from the district to a national level database.

This 2020 DLT has provided the top ranked and lowest ranked districts per each sector, as well as the overall ranking for each district<sup>3</sup>.

<sup>2</sup> Among the considerations for the selection of an indicator, it must be in a key priority sector for people's wellbeing and district development, it must be represented as an output or outcome, it must have available data from every district and annually, in the administrative databases of the respective MDAs

<sup>3</sup> Regional rankings have also been provided in the report.

- **Education:** Ga West Municipal in the Greater Accra Region emerged as the top ranked district with the highest score, while the lowest ranked district is Ayawaso North, also in the Greater Accra Region
- **Health:** Shai-Osudoku District in the Greater Accra Region recorded the highest score, while the lowest ranked district is Ablekuma West Municipal, also located in Greater Accra Region.
- **Water and Sanitation:** Adentan Municipal in the Greater Accra Region is the top ranked district, while Chereponi District in the North East Region, is the lowest ranked district.
- Information and Communication Technology: Ablekuma North Municipal in the Greater Accra Region recorded the highest score, while Mion District in the Northern Region is the lowest ranked district in the sector.
- **Governance:** In the area of governance, Mampong Municipal, Saboba District and Ayawaso West Municipal in the Ashanti, Northern and Greater Accra Regions ranked first, while Savelugu Municipal also in the Northern Region recorded the lowest score in the implementation of its annual action plan.

The overall top ranked District in the 2020 District League Table was Adentan Municipal in the Greater Accra Region, whiles the Sene East District in the Bono East Region was the lowest ranked district.

It is expected that the DLT will be used by MDAs, District Assemblies, Members of Parliament, NGOs and Development Partners, to mobilize resources for the development of lower ranked or lagging districts within specific sectors to enhance equitable resource allocation, in order not to leave any district behind in the march towards achieving the SDGs.

#### 1. INTRODUCTION

The District League Table (DLT) ranks all districts in Ghana based on selected indicators from various sectors of the economy. The DLT has been produced and disseminated annually since 2014 with various modifications on indicators and methodology.

### **Background**

The District League Table (DLT) was developed by UNICEF, in partnership with CDD-Ghana in 2014, as a tool for tracking national development and highlighting districts that are doing well and those challenged in terms of wellbeing of their populations. The 2020 DLT ranks the districts from 1st place down to the district facing the most challenges in 260th place.

Key partners over the years have been the Ministry of Local Government, Decentralization and Rural Development, the Ghana Statistical Service, and the Office of the Head of Local Government Service, including all the MDAs and public institutions that have been providing data for the analysis. The Regional and District Planning and Coordinating Units have also been involved, especially during the regional pre-launches and post-launch events. A couple of Select Committees of Parliament, notably the Committees on Local Government and Poverty Reduction have also appreciated the outcomes of the DLT and committed to support efforts at a more equitable resource allocation to the districts.

Activities, with respect to past DLTs, especially the National and Regional Launches have generated a significant amount of public interest with the support of the media, leading to increased awareness of existing geographic disparities among districts. The report has also generated discussions at the district level, and therefore provided a platform for enhanced social accountability between District Assemblies and their citizens.

# **Objectives of the DLT**

The objectives of the DLT have not changed over the years, and are as follows:

- 1. To enable Government gain better understanding of the status of wellbeing across the districts in the country;
- 2. To provide the evidence and basis for more equitable resource allocation and social investment to reduce disparities between districts; and
- 3. To increase social accountability around service delivery between national/local government and citizens;

# **Goal and Partnership for the DLT**

Even though the DLT has raised issues regarding quality of service delivery and wide disparities in wellbeing among the districts, the bigger objective of generating action by Government and its MDAs towards ensuring better prioritisation and equitable resource allocation, has not been achieved.

That is why in 2020, the partnership structure has changed to involve NDPC, the government's lead agency for national development planning, to enhance the use of the DLT. The goal of the 2020 DLT however remains the same as previous ones, that is, to generate appropriate district level data, conduct an independent analysis, and make findings and recommendations with key messages to engender policy dialogue and actions at both the national and district levels, towards reducing inequalities and not leaving any child behind in achieving the SDGs.

#### Scope

The DLT concept is developed around a framework composed of two important elements: sectors and indicators. The sectors represent conceptual categories that could be measured to determine development progress. Each sector is composed of related indicators that measures possible aspects of the sector's development. Thus, selecting appropriate indicator sets which best capture the development concept within the sector is critical for designing the index of DLT.

The scope of the DLT, in terms of the indicators covered, is mainly influenced by the following criteria:

- It must be a key priority sector for people's wellbeing and district development;
- It must be represented as an output or outcome, not inputs or investments made;
- It must have available data from every district, and must be annually available in administrative databases of the respective MDAs at the national and district levels; and
- It must help in assessing equity, accessibility, and quality in the selection of the indicators.

At the early stages of the sector and indicator selection process, over ten sectors and sixty indicators were proposed. Unfortunately, due to the lack of or insufficient data, the vast majority of indicators were dropped. The sectors and their respective indicators which met the criteria for the 2020 District League Table are as follows:

Table 1: Sectors and indicators used for DLT

Sector	Inc	licator	Definition	Source of the Data
	1.	Gender parity index at primary	Gender parity index at primary school level	EMIS Report 2019/20
Education	2.	Final Exams Pass Rate	Final BECE average pass rate (Maths, English, Science and Social Studies)	EMIS Report 2019/20
	3.	Primary school net enrolment rate	Net enrolment rate at primary	
	4.	JHS net enrolment rate	Net enrolment rate at JHS	
	5.	Transition rate JHS 3 to SHS 1	Transition rate JHS 3 to SHS 1	
	6.	Completion rate at primary, JHS	Completion rate at primary	
	7.	Completion rate at JHS	Completion rate at JHS	
Health	1.	Proportion of mothers who made at 4 ANC visits	Proportion of mothers who made at 4 Antenatal care visits	
	2.	Proportion of children under 1 year fully immunised	Proportion of children under 1 year fully immunised (Penta 3 as proxy)	DHIMS2
	3.	Skilled attendant at delivery	Skilled attendant at delivery	
	1.	Percentage of public schools with water	Percentage of public schools with water	EMIS Report 2019/20
Water and Sanitation	2.	Percentage of private schools with water	Percentage of private schools with water	
	3.	Percentage of public schools with sanitation	Percentage of public schools with sanitation (Toilets) facilities	
	4.	Percentage of private schools with sanitation	Percentage of private schools with sanitation (Toilets) facilities	
Information and Communication	1.	Proportion of schools with access to computers	Proportion of schools with access to ONLY computers	GES
Technology (ICT)	2.	Proportion of schools with access to computers with internet	Proportion of schools with access to computers with internet services	
Governance	1.	Proportion of Annual Action Plan implemented		MMDAs 2020 APR

#### 2. METHODOLOGY

This section describes the methodology that was used to calculate the 2020 DLT in Ghana. The section provides a step-by-step overview of the process of constructing the 2020 DLT, which includes data collection, dealing with missing values or data non-availability, data transformation, assessment of the fit, and aggregation.

# 2.1. Data Cleaning, Standardization and Indicator Selection

The report adapts the methodology and appropriates steps of Stern et al. (2018) and Kapoor et al. (2017)<sup>4</sup> to estimate scores for ranking districts in Ghana, based on existing indicators.

For some indicators, the coverage was not 100 percent for all districts. Some districts did not report the required information. The unavailable information or data of such districts were imputed by using averages of selected similar districts within a region. Average of metropolitans, municipals and districts categories for each region were used for the imputation.

The indicators for measuring the DLT index are measured in different units and are incomparable. Indicators with less variations but measured on larger scales compared to other variables may appear to have much greater variation than it does. Hence, the importance of standardization to facilitate comparison. Standardization helps in solving the problem by making indicators unitless as it rescales them with a mean of zero and standard deviation of one.

$$X_{new} = \frac{X - \mu}{\sigma}$$

Define  $X_{new}$  and X. Where  $\mu$  and  $\sigma$  are population mean and population standard deviation, respectively.

Indicators set within a sector are expected to capture the development concept in the best possible manner. Thus, the indicator selection process involves the inclusion of only the indicators that are conceptually linked to each other and effectively describe the concept of the sector's development. Indicators that did not meet the criteria were excluded from the analysis. The assessment of multiple aspects of fit between indicators and the resultant scores are critical in producing the DLT Index for comparison and ranking. In this regard, a series of fitness test are conducted in the calculation of the index. First, there is the need to understand the relationship between indicators and the concept of development in the sector. The exploratory factor analysis (EFA) is used to test the underlying factors among the set of selected indicators of each sector. This helps with identifying relevant indicators for a sector. Second, the Kaiser-Meyer-Olkin (KMO) measure of sampling adequacy (MSA) is used to evaluate the goodness of fit of the factor analysis.

The MSA is a single value that is used to assess the adequacy of the inter-correlations of a set of variables, and each variable for an EFA. The KMO index ranges from 0 to 1, as a rule of thumb, KMO scores should be above 0.5 (Williams et al., 2010). The indicators that are statistically incompatible are removed at the end of the EFA process.

<sup>4</sup> See Stern et al., 2018 – for Social Progress Index: https://ndlink.org/wp-content/uploads/2018/09/2018-Social-Progress-Index-Methodology.pdf; Kapoor et al., 2017 – for Social Progress Index: States of India: https://socialprogress.in/wp-content/uploads/2017/10/SPI\_2017\_Methodology.pdf

#### 2.2. Calculation of Sectoral Index Scores for Each District

The DLT index uses the Principal Component Analysis (PCA) for calculating the weights of indicators within a sector. Scoring coefficients are used as weight of the indicators in the construction of the sectorial score. Thus, instead of using equal weight for each indicator, factor analysis uses the correlation among indicators and between the unobserved factors to generate weight for each indicator. The sectoral sum values are calculated by summing the weighted values using the following formula:

$$Sector\_sum_j = \sum weight_{ij} * indicator_{ij}$$

Where *i* is for each indicator, and *j* is for each district.

The computed sums in each sector are then transformed into values ranging from a scale of 0 to 100 scale, for the ease of comparison across districts. These rescaled sectoral scores are calculated by dividing the difference between sectoral sum score for each district and the lowest sum score among districts, with the difference between the highest and lowest sum scores. The formula below was used for the transformation:

$$Sector\ transformed_{j} = \frac{Sector\ sum_{j} - Worst\ Value}{Best\ Value - Worst\ Value}\ X\ 100$$

where Best Value represents the highest sectoral sum score and Worst Value represents the lowest sectoral sum score among districts.

#### 2.3. Derivation of DLT Index Score for Each District

The five (5) sectors—education, health, water and sanitation, information and communication technology, and governance—of the economy, being used to compute the overall DLT index for each district, are believed to reflect equally important aspects of the development progress. Therefore, while calculating the index, no priority is given to any sector. Equal weights are assigned to each of them to highlight their role in development. The DLT Index Score for each district is derived by averaging sectoral transformed scores of the district.

$$DLT_j = 1/5 \sum_{j} Sector\_transformed_j$$

where  $DLT_i$  is the DLT index for each district.

#### SECTOR ANALYSIS

The results of the 2020 DLT are presented in the following sectoral analysis, maps and tables with scores and ranking distributions among metropolitans, municipals and districts (MMDs) for these selected sectors: education, health, water and sanitation, governance, information and communication technology, and their total scores. Factor scores for sectors with more than one indicator or standardized scores in the case of one indicator are reported. The computed factor scores of all metropolitans, municipals and districts in Ghana are used to compute quintiles or groups of MMDs in five categories. Each map shows the distribution of MMDs rankings according to these scores, with the top category MMDs colour coded in cream to the lowest scoring group of MMDs coloured in dark red. The top ten (10) and least ten (10) performing MMDs are presented and analyzed with tables. The entire scores and rankings of all the MMDs in all the five sectors are reported in Annex I of this report<sup>5</sup>.

#### 3.1. Education

Indicators used to measure the progress in the education sector include gross access rate to kindergarten, final exams pass rate at BECE, net enrolment rate, transition rate, and completion rate at primary and JHS. Though gender parity index (GPI) was part of the initial indicators in the education sectors, exploratory factor analysis (EFA) suggested that GPI does not share the expected relationship with other variables. Thus, the indicator was dropped.

#### 3.1.1. District Analysis

Table 2 presents the top ten MMDs in education. Seventy percent of the top ten MMDs are in the category of municipals. None of the six metropolitan areas are found in the top ten districts in the education sector performance. Four out of the ten top MMDs are in the Greater Accra Region. Both Central and Ashanti Regions have two MMDs in the top ten districts. Only one district from the entire five regions in the northern part of the country—Kumbungu District—appeared in the top ten districts.

Tal	ble 2: Top 10 MMD:	s in Education	Sector	
Name	Region	Description	Score	Ranking
Ga West Municipal	Greater Accra	Municipal	95.54	1
Kpone-Katamanso Municipal	Greater Accra	Municipal	92.56	2

Name	Region	Description	Score	Ranking
Ga West Municipal	Greater Accra	Municipal	95.54	1
Kpone-Katamanso Municipal	Greater Accra	Municipal	92.56	2
Adentan Municipal	Greater Accra	Municipal	82.26	3
Awutu Senya East Municipal	Central	Municipal	81.71	4
Gomoa East District	Central	District	76.19	5
Atwima Kwanwoma District	Ashanti	District	74.56	6
Ablekuma West Municipal	Greater Accra	Municipal	73.71	7
Kumbungu District	Northern	District	69.03	8
Kwabre East Municipal	Ashanti	Municipal	65.59	9
Tarkwa-Nsuaem Municipal	Western	Municipal	65.52	10

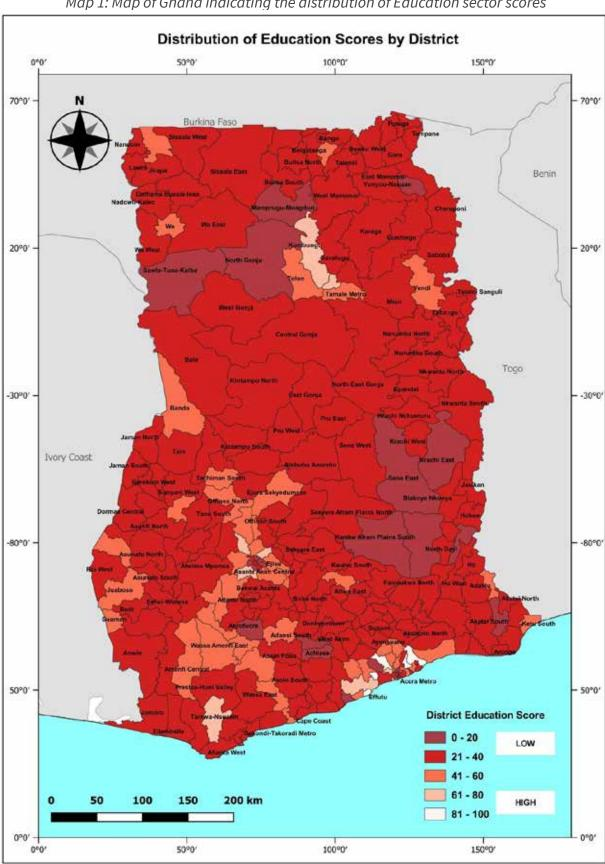
<sup>5</sup> Sectoral and Total DLT scores and rankings of all districts by metropolitan, municipal, and districts as well as regions are reported in the annex II of this report.

The lowest ranked MMDs in education performance are presented in Table 3. The lowest ranked MMDs is Ayawaso North Municipal in Greater Accra Region—located in the centre of the capital of the country. The net enrolment ratios for both primary and JHS for Ayawaso North Municipal were as low as 28.6 percent and 15.8 percent, compared to the country's average of 84.4 percent and 44.4 percent, respectively. Also, the completion rates for primary and JHS in the municipality were 27.6 percent and 25.6 percent, compared to the average of 114 percent and 80.1 percent in the country. Interestingly, all the ten lowest ranked MMDs in the education sector are in the Greater Accra Region (4), Ashanti Region (4) and Eastern Region (2).

Table 3: Ten 10 Least Scoring MMDs in Education Sector

Name	Region	Description	Score	Ranking
Ayawaso East District	Greater Accra	District	17.60	251
Ablekuma Central Municipal	Greater Accra	Municipal	17.32	252
Asokore Mampong Municipal	Ashanti	Municipal	17.16	253
Kwadaso Municipal	Ashanti	Municipal	16.79	254
Old Tafo Municipal	Ashanti	Municipal	16.78	255
Akrofuom District	Ashanti	District	16.58	256
Okaikwei North Municipal	Greater Accra	Municipal	16.15	257
Kwahu Afram Plains South District	Eastern	District	14.81	258
Kwahu Afram Plains North District	Eastern	District	12.03	259
Ayawaso North Municipal	Greater Accra	Municipal	11.13	260

Map 1 indicates that the top 20 percent ranked MMDs are concentrated in Greater Accra and Ashanti Regions, with some pockets scattered around Central, Western North and Northern Regions. However, most of the MMDs among the least 20 percent group are in the Savannah, Bono East, and Volta Regions.



Map 1: Map of Ghana indicating the distribution of Education sector scores

# 3.1.2. Regional Analysis

As shown in Figure 1 and Map 2, in the regional analysis, the top ranked regions in the education sector include Central, Greater Accra, Western North and Ashanti Regions. The lowest ranked regions in the education sector are Savannah, North East, Eastern and Oti Regions.

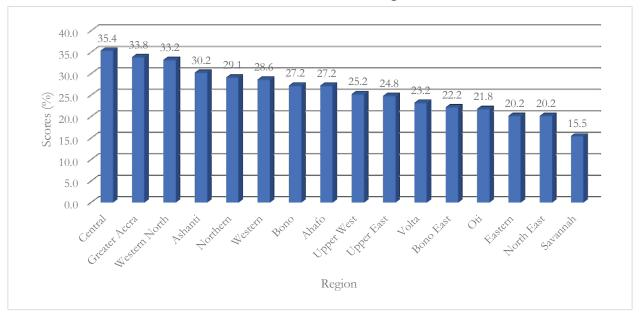
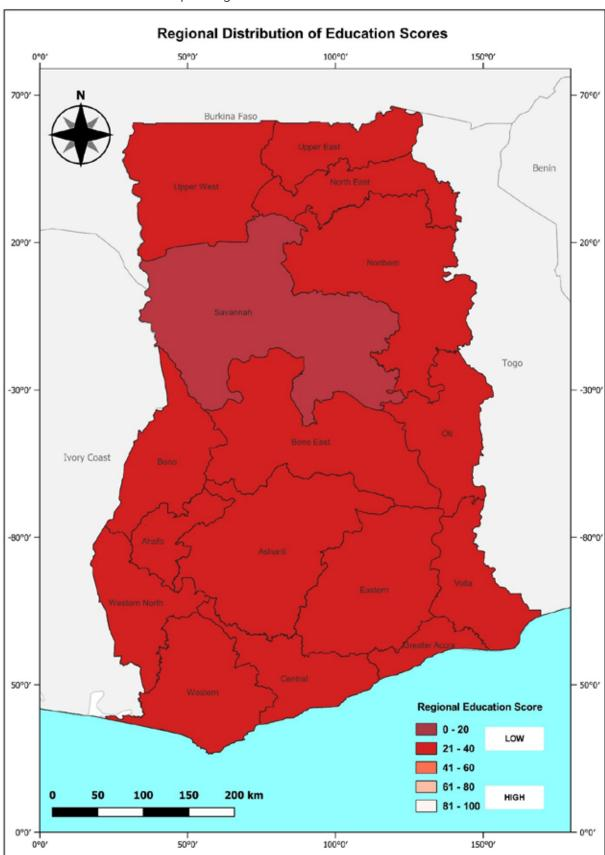


Figure 1: Education Scores by Region



Map 2: Regional Distribution of Education

#### 3.2. Health

Indicators used to measure the performance of all districts in the health sector include antenatal care visits, immunization, and skilled delivery rate. Other important indicators such as under five (5) mortality rate was not considered due to unavailability of data for many districts.

#### 3.2.1. District Analysis

Table 4 presents the top ten ranked MMDs in the health sector. The top ten ranked MMDs in the health sector are in five out of the sixteen regions. Four MMDs in the Ashanti Region are part of the top ten ranked in the health sector. Five out of the ten were districts, four were municipals and one was a metropolitan. Shai-Osudoku District in the Greater Accra Region recorded the highest index in the health sector.

Name	Region	Description	Score	Ranking
Shai-Osudoku District	Greater Accra	District	77.44	1
Tamale Metropolitan	Northern	Metropolitan	77.38	2
Nsawam Adoagyiri Municipal	Eastern	Municipal	73.26	3
Kumbungu District	Northern	District	72.68	4
Tarkwa-Nsuaem Municipal	Western	Municipal	66.90	5
Ejura Sekyedumase District	Ashanti	District	64.67	6
Afigya Kwabre South District	Ashanti	District	63.88	7
Offinso North District	Ashanti	District	63.82	8
Ga West Municipal	Greater Accra	Municipal	62.81	9
Ejisu Municipal	Ashanti	Municipal	60.53	10

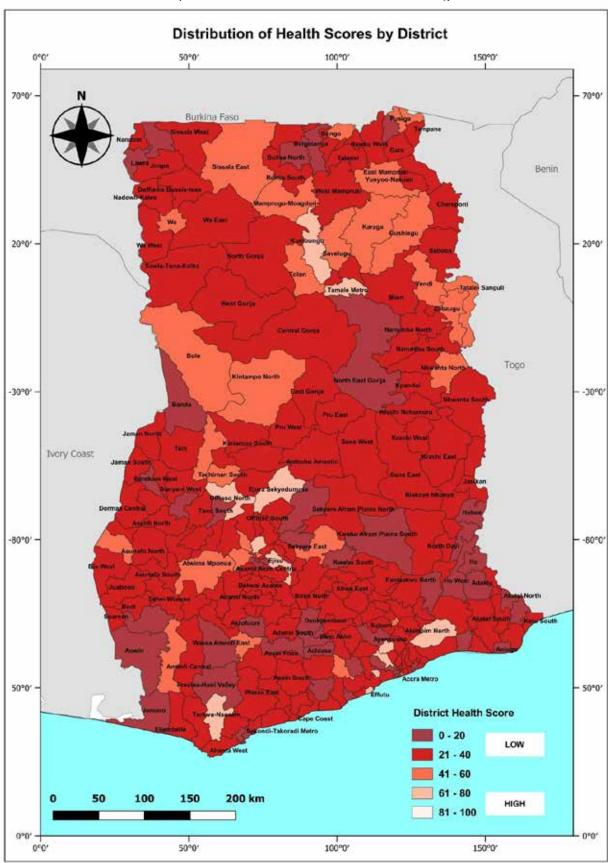
Table 4: Top 10 MMDs in Health Sector

The least-ranked MMDs in the health sector are presented in Table 5. Seven out of the ten MMDs are municipals, with the remaining three being district. Four out of the ten MMDs are in the Greater Accra Region, the capital of the country. The least-ranked MMDs in the health sector is Ablekuma West Municipal, also located in Greater Accra Region. The municipal, for instance recorded skilled delivery attendance of 10.3 percent, compared to the average of 58.1 percent of the country. No district in the five northern regions was recorded among the least ten ranked MMDs in the health sector.

D	D		D I
Table 5: Ten (10)	MMDs with the Leasi	t Scores in Hea	ılth Sector

Name	Region	Description	Score	Ranking
Akyemansa District	Eastern	District	9.90	251
Hohoe Municipal	Volta	Municipal	9.47	252
Ayawaso Central Municipal	Greater Accra	Municipal	7.90	253
Berekum West District	Bono	District	7.79	254
Asokwa Municipal	Ashanti	Municipal	6.74	255
Ablekuma Central Municipal	Greater Accra	Municipal	5.49	256
Akatsi North District	Volta	District	5.36	257
Ablekuma North Municipal	Greater Accra	Municipal	5.31	258
Suame Municipal	Ashanti	Municipal	4.51	259
Ablekuma West Municipal	Greater Accra	Municipal	3.98	260

Map 3 indicates that the MMDs ranked among the top 20 percent are distributed across the country. Indeed, many of these MMDs are in the Upper East and Northern Regions. However, many of lowest ranked MMDs in the health sector are in the southern part of the country.



Map 3: District Distribution of Health Ranking

#### 3.2.2 Regional Analysis

Figure 2 and Map 4 indicate that the highest ranked regions are Northern, North East, Savannah and Bono East Regions, suggesting that citizens located in these regions have significantly accepted the need for and befitting from antenatal care, immunization and services being delivered by health care professionals. The least ranked regions in health include Volta, Eastern and Bono Regions.

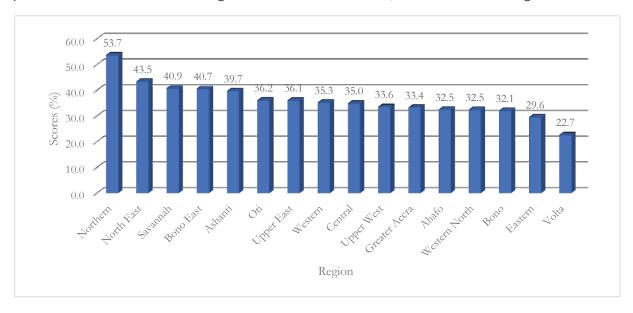
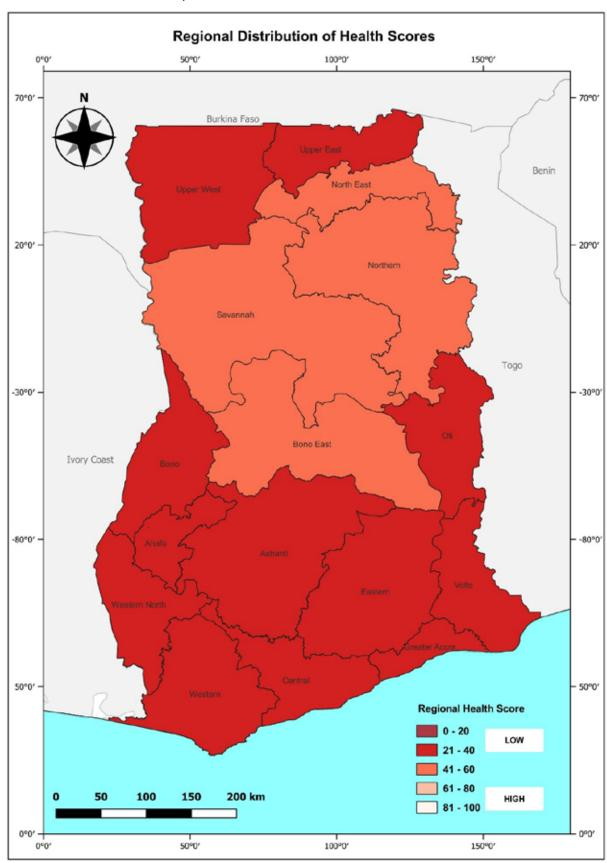


Figure 2: Health Performance by Region



Map 4: Health Performance in Health Sector

#### 3.3. Water and Sanitation

Provision of water and sanitation is an important measure of progress of wellbeing or development. The following indicators are used to compute an index to measure the performance in the water and sanitation sector:

- Proportion of population with access to basic drinking water services
- Proportion of population with access to improved sanitation services
- Percentage of schools with water
- Percentage of schools with toilet facilities

#### 3.3.1. District Analysis

La Dade-Kotopon

Table 6 presents the top ten ranked MMDs in the water and sanitation sector. Sixty percent of the top ten ranked MMDs in the water and sanitation sector is in the Greater Accra Region. The fact that Adentan Municipal is the top ranked district in this sector particularly indicates the importance of policies and interventions on service delivery, since it was a district that suffered from water shortage some years ago. Other regions featured in the top ten MMDs are Western North, Central, Eastern and Volta Regions. Seven out of the top 10 ranked MMDs in the water and sanitation sector are municipal/metropolitan.

Description Name Region **Ranking** Score **Greater Accra** Municipal 94.46 Adentan Municipal 1 La Nkwantanang-Madina Greater Accra Municipal 93.03 2 Tema Metropolitan **Greater Accra** Metropolitan 92.48 3 4 Suaman District Western North District 92.17 5 Ablekuma North **Greater Accra** Municipal 91.73 6 Agona East District Central District 91.70 7 Birim North District Eastern District 90.95 Ayawaso West Municipal **Greater Accra** Municipal 90.41 8 9 Ho Municipal Volta Municipal 90.36

Table 6: Top 10 MMDs in Water and Sanitation Sector

Water and sanitation problems in Ghana are essentially a rural problem. Table 7 presents results of the sector scores and ranking of the least performing MMDs. All the ten least ranked areas are districts, with seven out of the 10 MMDs located in the northern sector. Chereponi District, in the North East Region, is the lowest ranked district in water and sanitation sector.

Municipal

90.35

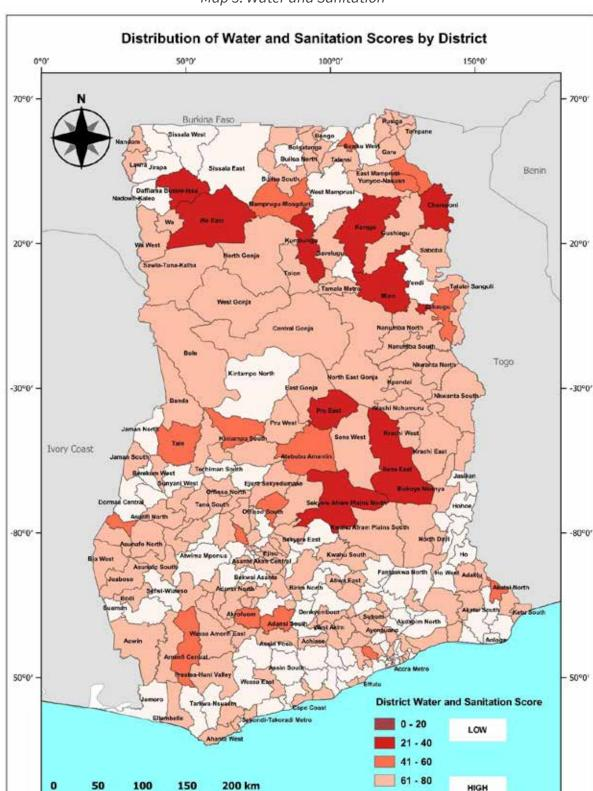
10

Greater Accra

1	a	bl	le	7:	L	Οl	VE	es.	t.	S	C(	ЭI	'İ	n	7	1	0	Λ	11	V	1L	)s	5 /	in	ı	Ν	a	Ιt	е	r	а	n	d	5	C	r	Π	tc	Яt	1	ЭI	η	S	e	ct	0	r	

Name	Region	Description	Score	Ranking
Mamprugu-Moagduri District	North East	District	41.00	251
Pru East District	Bono East	District	39.80	252
Kumbungu District	Northern	District	39.33	253
Mion District	Northern	District	37.70	254
Sene East District	Bono East	District	32.22	255
Wa East District	Upper West	District	31.13	256
Daffiama-Bussie-Issa District	Upper West	District	28.85	257
Karaga District	Northern	District	25.27	258
Sekyere Afram Plains District	Ashanti	District	22.49	259
Chereponi District	North East	District	21.27	260

Map 5 indicates the lowest 20 percent ranked MMDs scattered across all regions in the country with some level of concentration in Northern, North East and Bono East Regions.



Map 5: Water and Sanitation

100°0′

HIGH

150°0′

000

81 - 100

200 km

50°0′

50

000' -

0.0

#### 3.3.2. Regional Analysis

Figure 3 and Map 6 present regional analysis of MMDs performance in the water and sanitation sector. The figure and the map show that Greater Accra, Central, Volta and Eastern Regions are ranked the top regions in the country. On the other hand, the least ranked regions in the area of water and sanitation are North East, Northern and Bono East Regions.

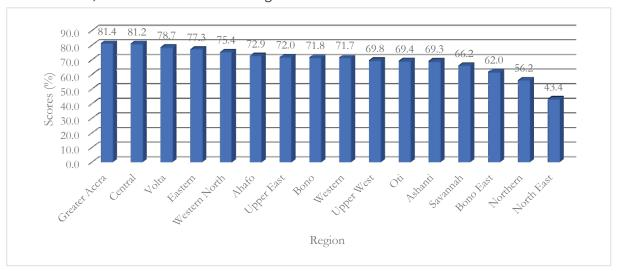
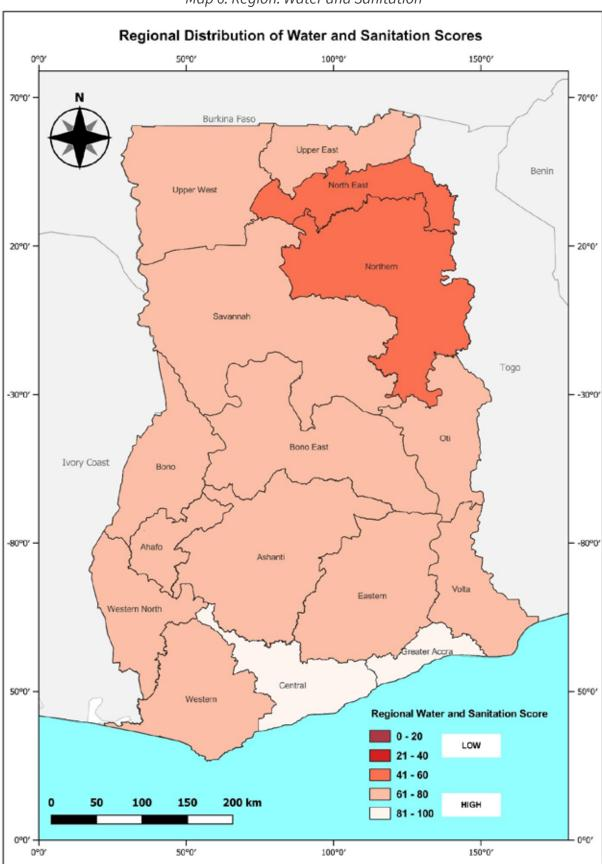


Figure 3: Water and Sanitation by Region



Map 6: Region: Water and Sanitation

# 3.4. Information and Communication Technology (ICT)

Two indicators were used to construct a measure of performance of all MMDs in the ICT infrastructure sector. These are access to computers and access to internet.

#### 3.4.1. District Analysis

Table 8 presents results for the top 10 MMDs in ICT. The table indicates that the use of ICT has been concentrated in the nation's capital (Greater Accra Region). Approximately 90 percent of the top 10 MMDs in the information and communication technology sector is in Greater Accra Region. Only Suame Municipal in the Ashanti Region is among the top ten. Ablekuma North Municipal recorded the highest score in the sectors.

Name	Region	Description	Score	Ranking
Ablekuma North Municipal	Greater Accra	Municipal	94.70	1
Ayawaso Central Municipal	Greater Accra	Municipal	92.41	2
Ayawaso West Municipal	Greater Accra	Municipal	88.80	3
Weija-Gbawe Municipal	Greater Accra	Municipal	85.85	4
Ga Central Municipal	Greater Accra	Municipal	84.14	5
Adentan Municipal	Greater Accra	Municipal	81.50	6
Ga East Municipal	Greater Accra	Municipal	81.30	7
Ga North Municipal	Greater Accra	Municipal	81.16	8
Suame Municipal	Ashanti	Municipal	78.91	9
Tema Metropolitan	Greater Accra	Metropolitan	78.03	10

Table 8: Top 10 MMDs in ICT Sector

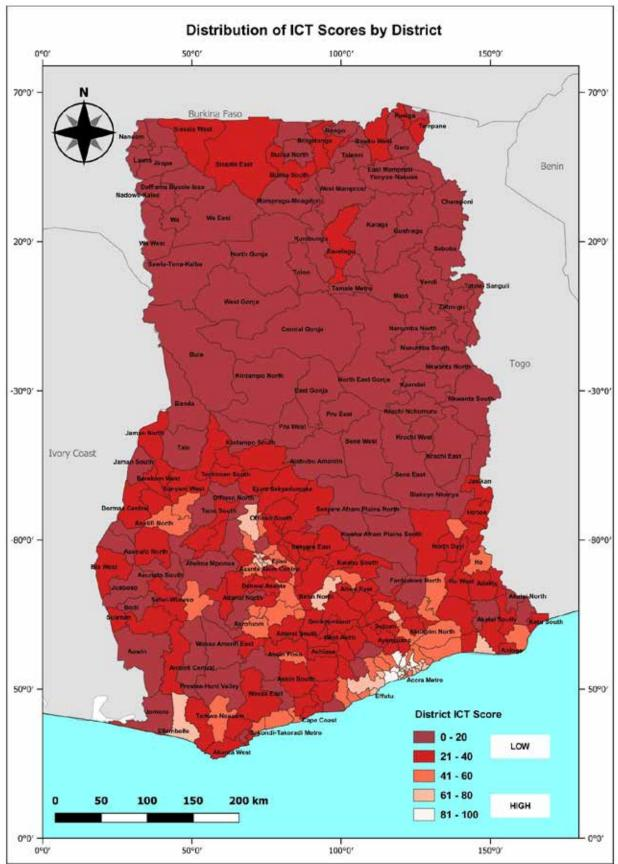
Table 9 presents the least scoring ten MMDs in the ICT sector. With the exception of Sene East District in the Bono Region, all the other nine districts and municipals among the least ten MMDs are in the five (5) regions in the northern part of the country. Mion District is at the bottom of the least-ranked MMDs in the information and communication technology sector of Ghana.

Name	Region	Description	Score	Ranking	
Chereponi District	North East	District	2.77	251	
Nadowli-Kaleo District	Upper West	District	2.72	252	
Nanumba South District	Northern	District	2.63	253	
Gushiegu Municipal	Northern	Municipal	2.07	254	
Wa West District	Upper West	District	1.80	255	
Sene East District	Bono East	District	1.58	256	
North Gonja District	Savannah	District	0.51	257	
Yunyoo-Nansuan District	North East	District	0.39	258	
North-East Gonja District	Savannah	District	0.34	259	
Mion District	Northern	District	0.00	260	

Table 9: Lowest Scoring 10 MMDs in ICT Sector

Map 7 indicates that the top-ranked MMDs in the ICT sector are concentrated in the middle and southern part of Ghana. In contrast, the least-ranked districts are largely located in the northern part of the country. This indicates unequal provision and distribution of ICT access and use in the country.

Map 7: ICT Sector



#### 3.4.2. Regional Analysis

Figure 4 and Map 8 present regional rankings in the ICT sector. The figure and map indicate that the Greater Accra Region, followed by Ashanti Region, Central Region and Eastern Region form the bloc with access to communication and technology (access to computer and internet access). On the other hand, Northern, Savannah and North East Regions (all carved from the former Northern Region) form the bloc of low ranked regions in respect of access to computer and internet.

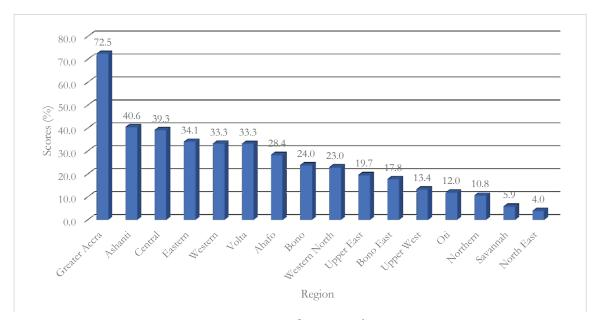
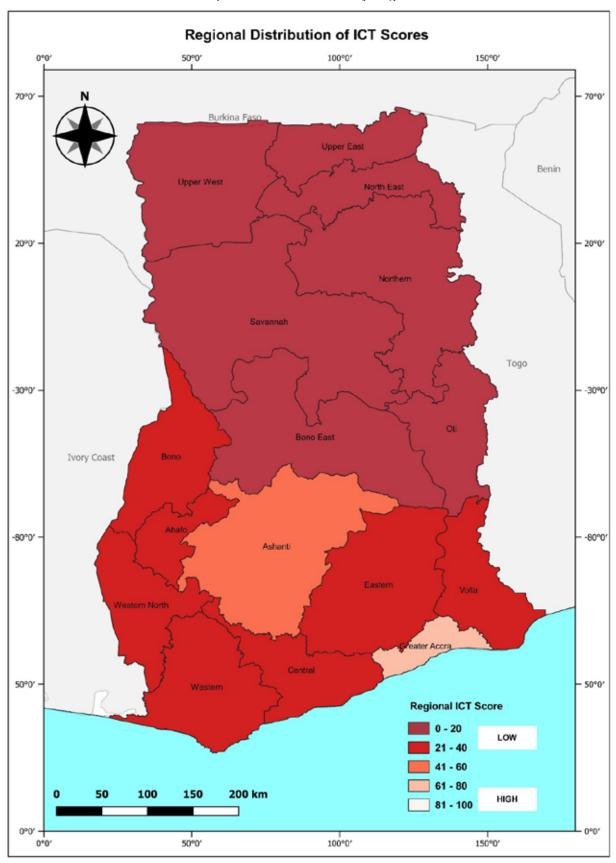


Figure 4: ICT Performance by Region



Map 8: ICT Performance by Region

#### 3.5. Governance

Governance sector is measured with one indicator, which is the implementation of the annual action plans of MMDs. Since only one indicator is used in this sector, raw scores are used for ranking and analysis. The analyses are presented for both districts and regional levels.

#### 3.5.1. District Analysis

Table 10 presents the top-ranked 10 MMDs in terms of the implementation of annual action plan, as a measure of the governance sector. These comprise of both municipals and districts—four municipals and six districts—across six regions in the country. The Saboba District in the Northern Region ranked first.

Table 10. Top 10 Minus III Governance Sector				
Name	Region	Description	Score	Ranking
Saboba District	Northern	District	100.00	1
Mampong Municipal	Ashanti	Municipal	100.00	1
Ayawaso West Municipal	Greater Accra	Municipal	100.00	1
Ablekuma Central Municipal	Greater Accra	Municipal	99.03	4
Afigya-Kwabre North District	Ashanti	District	98.90	5
Bodi District	Western North	District	98.80	6
Birim North District	Eastern	District	98.50	7
Atwima Nwabiagya North District	Ashanti	District	98.40	8
Atiwa West District	Eastern	District	98.30	9
Wassa Amenfi West Municipal	Western	Municipal	98.20	10

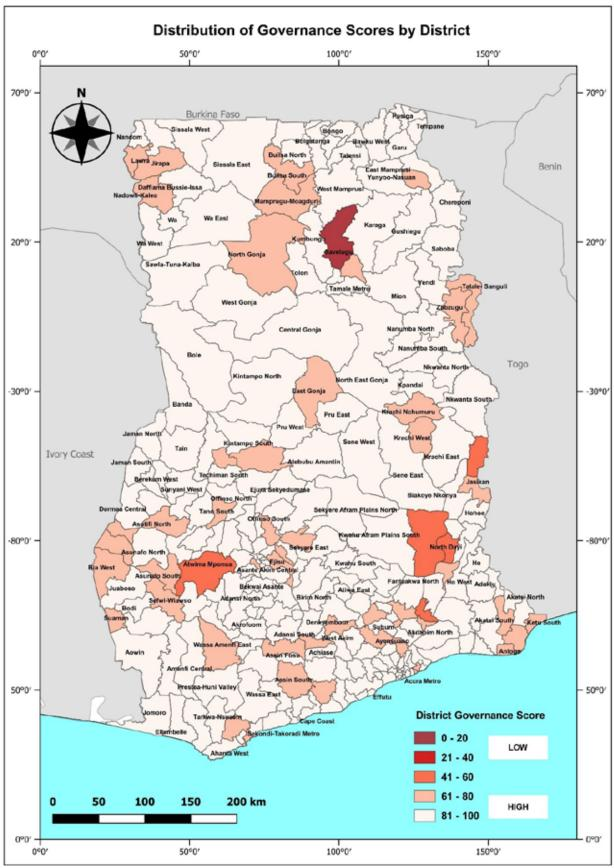
Table 10: Top 10 MMDs in Governance Sector

Table 11 presents the least-ranked MMDs in the governance sector. The top ten MMDs include six (6) districts and four (4) municipals. Four MMDs are located in the Eastern Region and two MMDs from Ashanti Region. Savelugu Municipal had the lowest score (equivalent to zero percent) in the implementation of the annual action plan.

Table 11. Lowest Scotting 10 Minutes in Governance Sector				
Name	Region	Description	Score	Ranking
Ayensuano District	Eastern	District	66.70	251
East Gonja Municipal	Savannah	Municipal	65.00	252
New Juaben South Municipal	Eastern	Municipal	61.70	253
Juaben Municipal	Ashanti	Municipal	60.80	254
North Dayi District	Volta	District	57.00	255
Kadjebi District	Oti	District	57.00	255
Kwahu Afram Plains North District	Eastern	District	56.40	257
Lower Manya Krobo District	Eastern	District	51.00	258
Atwima Mponua District	Ashanti	District	50.00	259
Savelugu Municipal	Northern	Municipal	0.00	260

Table 11: Lowest Scoring 10 MMDs in Governance Sector

The distribution of the MMDs rankings in the performance as shown in Map 9 with distribution of the top 20 percent and bottom 20 percent indicated by cream and dark red colours respectively. As expected, there is no specific pattern in the geographical distribution.



Map 9: Governance by District

#### 3.5.2 Regional Analysis

Figure 5 and Map 10 present regional ranking in the performance of the governance sector. Greater Accra, Bono, Upper East and Ashanti Regions are among the top ranked regions, while Oti, Ahafo and Eastern regions are in the bottom ranked regions in terms of the implementation of the annual action plan.

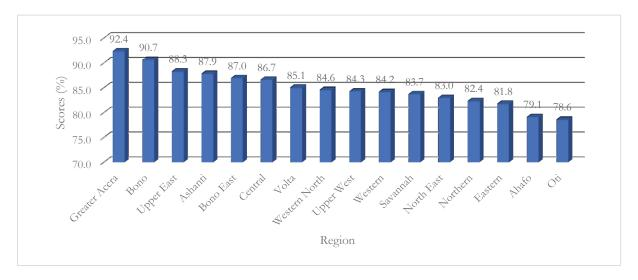
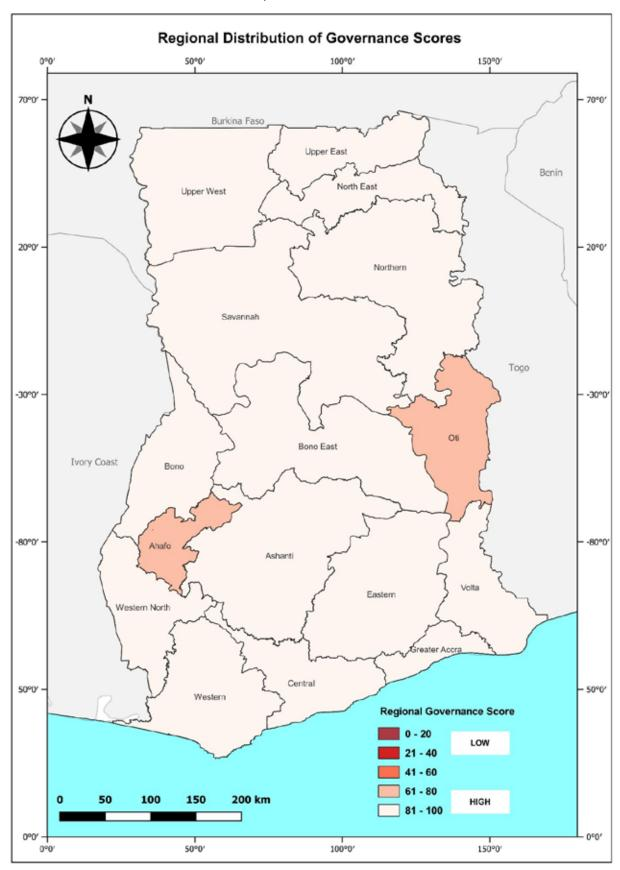


Figure 5: Governance Performance by Region



Map 10: Governance

#### 4. TOTAL DLT SCORE AND RANKING

The total DLT score measures the overall development by aggregating sectoral scores of metropolitans, municipals and districts. The results of the DLT scores and rankings are presented in figures, maps and tables. The analyses are undertaken at district and regional levels. The overall distributions of achievements of the index and disparities across districts and regions are presented in maps and charts. In the DLT map, the distribution of rankings determined by total scores of the index are indicated by the appropriate colour codes. Metropolitans, municipals and districts among the top 20 percent are coded with cream and the bottom 20 percent are coloured in dark red. The scores and rankings of all MMDs based on total DLT scores are presented in Annex I.

# 4.1. District Total DLT Analysis

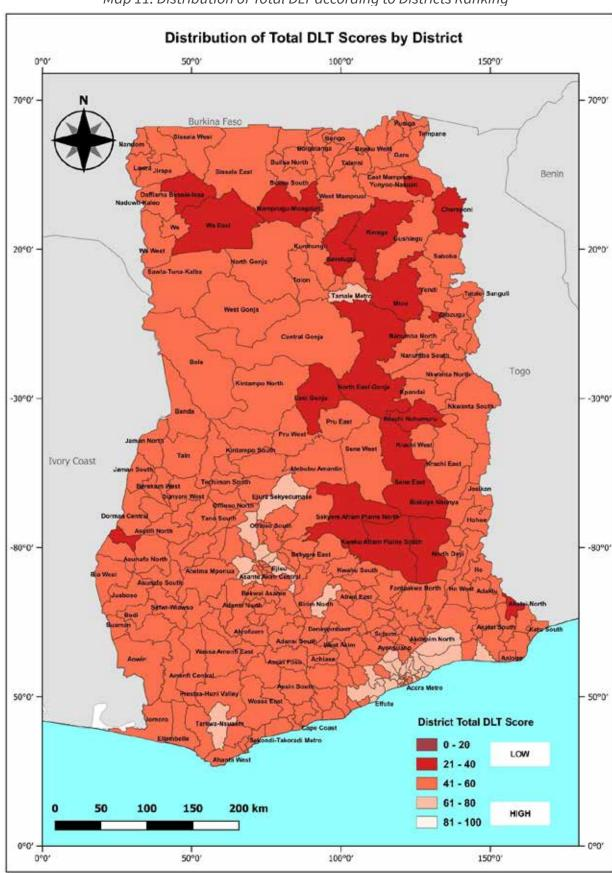
Table 12 indicates that seven out of the top ten ranked MMDs are in the Greater Accra Region. Adentan Municipal in the Greater Accra Region was the highest ranked MMDs in Ghana based on indicators from the five sectors. Two MMDs (Gomoa East District and Awutu Senya East Municipal) from Central Region and one MMD (Tarkwa-Nsuaem Municipal) from Western Region were among the top ten ranked MMDs in Ghana.

Table 12: Top 10 MMDs in DLT Scores

Region	Description	5
,		

Name	Region	Description	Score	Ranking
Adentan Municipal	Greater Accra	Municipal	78.61	1
Ga West Municipal	Greater Accra	Municipal	75.65	2
Ayawaso West Municipal	Greater Accra	Municipal	72.12	3
Awutu Senya East Municipal	Central	Municipal	71.72	4
Kpone-Katamanso Municipal	Greater Accra	Municipal	71.13	5
Tarkwa-Nsuaem Municipal	Western	Municipal	70.43	6
Gomoa East District	Central	District	70.33	7
Ga Central Municipal	Greater Accra	Municipal	68.99	8
La Nkwantanang-Madina Municipal	Greater Accra	Municipal	68.26	9
Shai-Osudoku District	Greater Accra	District	67.25	10

Again, as shown in the Map 11, MMDs with dark red colour, indicating poor performance, are distributed across the country but with high concentration in the Savannah, Northern and North East Regions. There are noticeable disparities in the distribution of DLT performance, even within a region. Topranked MMDs are concentrated in the Greater Accra Region. Ashanti Region also house many MMDs within the top 40 percent.



Map 11: Distribution of Total DLT according to Districts Ranking

Table 13 presents scores and ranking of the least-ranked MMDs in Ghana. Savelugu is the only municipal area among the least-ranked MMDs. There is no metropolitan area among the least 10 performing MMDs. The bottom ten ranked MMDs are in six regions of the country. Sene East District is ranked last in the country, recording an average score of 32.15 percent from all the five sectors of DLT.

Table 13: Ten Districts with the Least Score in DLT

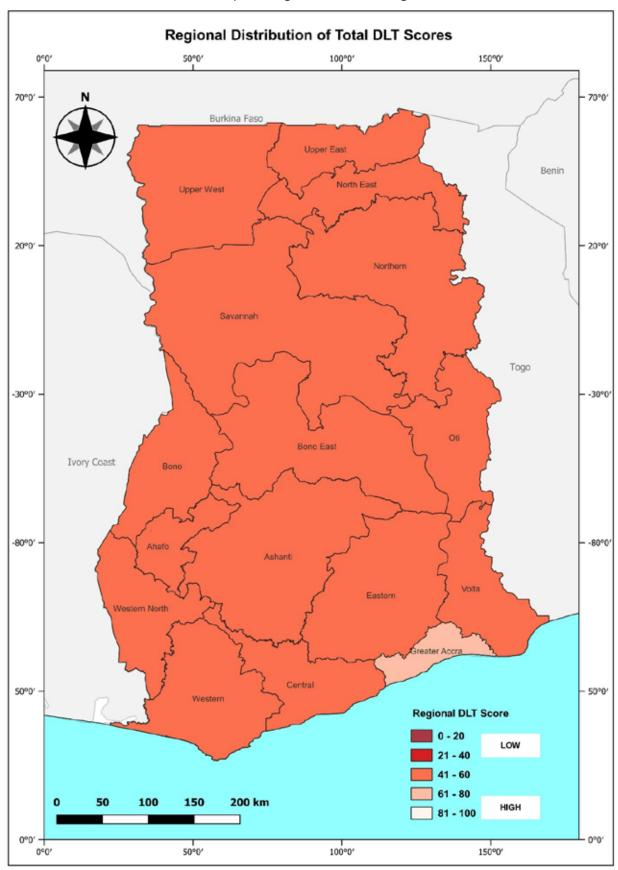
Name	Region	Description	Score	Ranking
Akatsi North District	Volta	District	37.34	251
Chereponi District	North East	District	36.30	252
Mion District	Northern	District	36.09	253
Mamprugu-Moagduri District	North East	District	36.05	254
Daffiama-Bussie-Issa District	Upper West	District	35.35	255
Wa East District	Upper West	District	34.85	256
Savelugu Municipal	Northern	Municipal	33.78	257
Yunyoo-Nansuan District	North East	District	33.62	258
Sekyere Afram Plains District	Ashanti	District	33.06	259
Sene East District	Bono East	District	32.15	260

# 4.2. Regional total DLT Analysis

Table 14 presents the average total score and ranking by region. Map 12 also presents regional rankings based on the total DLT scores. The table indicates that Greater Accra Region recorded the highest score, based on the five sectors of DLT. Only Greater Accra, Central, Ashanti and Western Regions recorded scores above 50 percent. The map also indicates the top 20 percent ranked regions when all sectors and indicators are considered, as well as the least-ranked regions, which are Oti, Savannah and North East Regions. Table 14 indicates that North East Region attained the lowest score, hence the last region.

Table 14: Regional DLT Scores and Ranking

Region	Score	Ranking
Greater Accra	62.03	1
Central	55.03	2
Ashanti	53.62	3
Western	50.93	4
Western North	49.98	5
Bono	49.77	6
Volta	49.36	7
Eastern	49.17	8
Upper East	48.70	9
Ahafo	48.54	10
Bono East	46.85	11
Northern	46.82	12
Upper West	46.09	13
Oti	44.43	14
Savannah	43.45	15
North East	40.76	16



Map 12: Regional DLT Ranking

### 5. CONCLUSIONS AND RECOMMENDATIONS

#### **Conclusions**

This report provides findings of an analysis of a total of 17 indicators from five sectors, measuring the wellbeing of citizens across Ghana's 260 districts. A glance at each of the sectors indicates very wide disparities among the MMDs in Ghana. For example, while the top MMDs scored 95.54 percent in the education index, the last district scored only 11.13 percent; with the water and sanitation sector index, the first district scored 94.46 percent while the last district scored a paltry 21.27 percent. This trend is reflected in almost all the five sectors, suggesting that by some inaction or inadequate action, segments of the population are left behind in terms of service delivery and quality of life. Without a deliberate and sustained effort through better planning, budgetary allocation, effective implementation, and monitoring by national and sub-national level agencies and authorities, service and quality of life across the country will remain unequal, which will cause large sections of the population to be left behind in the march towards achieving the SDGs.

# Recommendations for enhanced service delivery at the district level

The DLT concept recognizes that, whereas Central Government still has greatest responsibility for overall national development, District Assemblies have a primary responsibility for local level development, by ensuring that services within their mandate are delivered to the people. Ultimately, all stakeholders have different roles to play to address the imbalance and disparities in resource allocation and wellbeing across all the 260 Districts.

Based on the above overall and sector analysis, it is recommended that MMDAs should pay special attention to the areas/sectors that did not perform well and ensure that through their Annual Action Plans and Annual Budgets, they target and address the challenges facing those areas or sectors.

The DLT is not an evaluation of service delivery at the district level, therefore does not have enough information to make attributions for some MMDAs for higher and lower scores, and why some districts ranked poorly in some indicators or sectors. Nonetheless, this report takes the liberty to recommend that national MDAs adopt the DLT as an additional tool for ensuring more equitable human, financial and logistical resource allocation to the MMDs which ranked lowest in their respective sectors

It is important to reiterate that, because the gaps among MMDs at the sector level and the overall scores are so wide, some deliberate efforts must be made to make resource allocation mechanisms like the District Assemblies Common Fund more equitable, using tools like the DLT and its scores and rankings to strengthen the DACF formula, to target and support low-ranked districts.

It is also recommended that the NDPC, with the support of other partners, should facilitate the conduct of independent evaluations to understand the reasons behind the low-rankings and high-rankings of districts, and generate lessons and recommendations for use in planning and budget allocation at both national and district levels.

### ANNEX I: DISTRICT DLT TOTAL AND SECTORAL SCORES

Table A1: District DLT Total Scores and Ranking

Name	Region	Description	Score	Ranking
Adentan Municipal	Greater Accra	Municipal	78.6	1
Ga West Municipal	Greater Accra	Municipal	75.6	2
Ayawaso West Municipal	Greater Accra	Municipal	72.1	3
Awutu Senya East Municipal	Central	Municipal	71.7	4
Kpone-Katamanso Municipal	Greater Accra	Municipal	71.1	5
Tarkwa-Nsuaem Municipal	Western	Municipal	70.4	6
Gomoa East District	Central	District	70.3	7
Ga Central Municipal	Greater Accra	Municipal	69.0	8
La Nkwantanang-Madina Municipal	Greater Accra	Municipal	68.3	9
Shai-Osudoku District	Greater Accra	District	67.2	10
Ga North Municipal	Greater Accra	Municipal	67.2	11
Atwima Nwabiagya Municipal	Ashanti	Municipal	67.1	12
Nsawam Adoagyiri Municipal	Eastern	Municipal	67.0	13
Tema Metropolitan	Greater Accra	Metropolitan	66.6	14
Ledzekuku Municipal	Greater Accra	Municipal	64.9	15
Ablekuma West Municipal	Greater Accra	Municipal	64.7	16
Weija-Gbawe Municipal	Greater Accra	Municipal	64.2	17
Ningo-Prampram District	Greater Accra	District	63.9	18
Offinso South Municipal	Ashanti	Municipal	63.3	19
Ga East Municipal	Greater Accra	Municipal	63.2	20
Atwima Kwanwoma District	Ashanti	District	63.1	21
Ablekuma North Municipal	Greater Accra	Municipal	62.7	22
Kwabre East Municipal	Ashanti	Municipal	62.4	23
Birim North District	Eastern	District	62.0	24
Afigya Kwabre South District	Ashanti	District	62.0	25
Ada East District	Greater Accra	District	61.7	26
Ejisu Municipal	Ashanti	Municipal	60.8	27
Awutu Senya District	Central	District	60.7	28
Ashaiman Municipal	Greater Accra	Municipal	60.5	29
Tema West Municipal	Greater Accra	Municipal	60.4	30
Ejura Sekyedumase District	Ashanti	District	60.3	31
Tamale Metropolitan	Northern	Metropolitan	60.2	32
Korle-Klottey Municipal	Greater Accra	Municipal	60.2	33
Kwahu West Municipal	Eastern	Municipal	59.9	34
Afigya-Kwabre North District	Ashanti	District	59.1	35
Asokwa Municipal	Ashanti	Municipal	58.8	36
La Dade-Kotopon Municipal	Greater Accra	Municipal	58.7	37

Name	Region	Description	Score	Ranking
Wa Municipal	Upper West	Municipal	58.6	38
Keta Municipal	Volta	Municipal	58.3	39
Kumasi Metropolitan	Ashanti	Metropolitan	58.1	40
Assin Fosu Municipal	Central	Municipal	58.0	41
Kumbungu District	Northern	District	58.0	42
Agona West Municipal	Central	Municipal	57.9	43
Adansi Asokwa District	Ashanti	District	57.8	44
Wassa Amenfi West Municipal	Western	Municipal	57.4	45
Ayawaso Central Municipal	Greater Accra	Municipal	57.4	46
New Juaben North Municipal District	Eastern	Municipal	57.4	47
Sissala East Municipal	Upper West	Municipal	57.0	48
Sagnerigu Municipal	Northern	Municipal	56.9	49
Asante Akim North District	Ashanti	District	56.9	50
Offinso North District	Ashanti	District	56.9	51
Cape Coast Metropolitan	Central	Metropolitan	56.7	52
Effutu Municipal	Central	Municipal	56.7	53
Atwima Nwabiagya North District	Ashanti	District	56.5	54
Asante Akim Central Municipal	Ashanti	Municipal	56.5	55
Twifo Ati-Morkwa District	Central	District	56.5	56
Amansie West District	Ashanti	District	56.5	57
Okaikwei North Municipal	Greater Accra	Municipal	56.5	58
Nkoranza South Municipal	Bono East	Municipal	56.4	59
Sunyani Municipal	Bono	Municipal	56.4	60
Akuapim North Municipal District	Eastern	Municipal	56.3	61
Ho Municipal	Volta	Municipal	56.1	62
Techiman South Municipal	Bono East	Municipal	56.0	63
Bibiani-Ahwiaso-Bekwai Municipal	Western North	Municipal	56.0	64
Amansie South District	Ashanti	District	55.8	65
Bawku West District	Upper East	District	55.7	66
Gomoa West District	Central	District	55.7	67
Bolgatanga Municipal	Upper East	Municipal	55.6	68
Yendi Municipal	Northern	Municipal	55.5	69
Sissala West District	Upper West	District	55.4	70
Suaman District	Western North	District	55.3	71
Old Tafo Municipal	Ashanti	Municipal	55.3	72
Adansi North District	Ashanti	District	55.3	73
Gomoa Central Municipal	Central	Municipal	55.2	74
Krowor Municipal	Greater Accra	Municipal	55.1	75
Accra Metropolitan	Greater Accra	Metropolitan	55.0	76
Kpando Municipal	Volta	Municipal	54.8	77
Wenchi Municipal	Bono	Municipal	54.8	78

Name	Region	Description	Score	Ranking
Abura/Asebu/Kwamankese District	Central	District	54.8	79
Adansi South District	Ashanti	District	54.7	80
Sunyani West Municipal	Bono	Municipal	54.7	81
South Tongu District	Volta	District	54.7	82
Agortime Ziope District	Volta	District	54.6	83
Suame Municipal	Ashanti	Municipal	54.6	84
Berekum East Municipal	Bono	Municipal	54.2	85
Komenda/Edina/Eguafo/ Abirem Municipal	Central	Municipal	54.2	86
Bolgatanga East District	Upper East	District	54.0	87
Ayawaso East District	Greater Accra	District	54.0	88
Ablekuma Central Municipal	Greater Accra	Municipal	53.9	89
Upper Dekyira East Municipal	Central	Municipal	53.8	90
Bosome Freho District	Ashanti	District	53.7	91
Effia/Kwesimintsim Municipal	Western	Municipal	53.6	92
Bosomtwe District	Ashanti	District	53.5	93
New Juaben South Municipal	Eastern	Municipal	53.5	94
Sekyere South District	Ashanti	District	53.5	95
Shama District	Western	District	53.3	96
Mfantsiman Municipal	Central	Municipal	53.3	97
Jaman North District	Bono	District	53.3	98
Oforikrom Municipal	Ashanti	Municipal	53.3	99
Agona East District	Central	District	53.1	100
Suhum Municipal	Eastern	Municipal	52.9	101
Obuasi East District	Ashanti	District	52.8	102
Bia East District	Western North	District	52.7	103
Asikuma/Odoben/Brakwa District	Central	District	52.7	104
Assin South District	Central	District	52.6	105
Bawku Municipal	Upper East	Municipal	52.6	106
Obuasi Municipal	Ashanti	Municipal	52.5	107
Asutifi North District	Ahafo	District	52.5	108
Kwadaso Municipal	Ashanti	Municipal	52.4	109
North Tongu District	Volta	District	52.3	110
Ayawaso North Municipal	Greater Accra	Municipal	52.3	111
Okere District	Eastern	District	52.2	112
Asante Akim South Municipal	Ashanti	Municipal	52.0	113
Dormaa East District	Bono	District	51.9	114
Bongo District	Upper East	District	51.8	115
Kintampo North Municipal	Bono East	Municipal	51.7	116
Bekwai Asante Municipal	Ashanti	Municipal	51.7	117
Ketu South Municipal	Volta	Municipal	51.7	118

Name	Region	Description	Score	Ranking
Ahanta West Municipal	Western	Municipal	51.6	119
Asuogyaman District	Eastern	District	51.4	120
Techiman North District	Bono East	District	51.4	121
Abuakwa North Municipal	Eastern	Municipal	51.4	122
Ellembele District	Western	District	51.3	123
Garu District	Upper East	District	51.3	124
Juaboso District	Western North	District	51.1	125
Tolon District	Northern	District	51.0	126
Kwahu South District	Eastern	District	50.9	127
Atiwa West District	Eastern	District	50.8	128
Ho West District	Volta	District	50.8	129
Wassa East District	Western	District	50.7	130
Saboba District	Northern	District	50.6	131
Ahafo Ano South-West District	Ashanti	District	50.5	132
Kwaebibirem Municipal	Eastern	Municipal	50.4	133
Ahafo Ano South East District	Ashanti	District	50.3	134
Akyemansa District	Eastern	District	50.1	135
Ada West District	Greater Accra	District	50.1	136
Asunafo North Municipal	Ahafo	Municipal	49.9	137
Biakoye Nkonya District	Oti	District	49.9	138
Nzema East Municipal	Western	Municipal	49.9	139
Sekyere East District	Ashanti	District	49.7	140
Berekum West District	Bono	District	49.7	141
Asokore Mampong Municipal	Ashanti	Municipal	49.5	142
Yilo Krobo Municipal	Eastern	Municipal	49.3	143
Dormaa Central Municipal	Bono	Municipal	49.2	144
Hohoe Municipal	Volta	Municipal	49.2	145
Upper Denkyira West District	Central	District	49.1	146
Ahafo Ano North Municipal	Ashanti	Municipal	48.7	147
Bole District	Savannah	District	48.7	148
Twifo Heman Lower Denkyira District	Central	District	48.5	149
West Mamprusi Municipal	North East	Municipal	48.5	150
Afadzato South District	Volta	District	48.5	151
Asutifi South District	Ahafo	District	48.4	152
Tano North Municipal	Ahafo	Municipal	48.2	153
Bia West District	Western North	District	48.2	154
Talensi District	Upper East	District	48.2	155
Mampong Municipal	Ashanti	Municipal	48.1	156
Jasikan District	Oti	District	48.1	157
Fanteakwa North District	Eastern	District	48.0	158

Name	Region	Description	Score	Ranking
Lower Manya Krobo District	Eastern	District	48.0	159
Sekondi-Takoradi Metropolitan	Western	Metropolitan	48.0	160
Nkoranza North District	Bono East	District	48.0	161
Builsa North District	Upper East	District	47.9	162
Sekyere Central District	Ashanti	District	47.8	163
Kwahu East District	Eastern	District	47.7	164
Sefwi Akontombra District	Western North	District	47.7	165
Fanteakwa South District	Eastern	District	47.7	166
Banda District	Bono	District	47.6	167
Sefwi-Wiawso Municipal	Western North	Municipal	47.6	168
Prestea-Huni Valley Municipal	Western	Municipal	47.5	169
Jomoro Municipal	Western	Municipal	47.5	170
Pusiga District	Upper East	District	47.5	171
Anloga District	Volta	District	47.4	172
Assin North Municipal	Central	Municipal	47.3	173
Jaman South Municipal	Bono	Municipal	47.2	174
Ketu North Municipal	Volta	Municipal	47.2	175
Adaklu District	Volta	District	47.2	176
Ekumfi District	Central	District	47.2	177
Upper Manya Krobo District	Eastern	District	47.0	178
Central Tongu District	Volta	District	46.9	179
Kassena Nankana West District	Upper East	District	46.9	180
Akuapim South Municipal	Eastern	Municipal	46.8	181
Tempane District	Upper East	District	46.7	182
West Gonja Municipal	Savannah	Municipal	46.7	183
Bodi District	Western North	District	46.7	184
Kpandai District	Northern	District	46.6	185
Tano South Municipal	Ahafo	Municipal	46.5	186
Nandom Municipal	Upper West	Municipal	46.5	187
Atwima Mponua District	Ashanti	District	46.4	188
Denkyembour District	Eastern	District	46.4	189
Amansie Central District	Ashanti	District	46.4	190
Abuakwa South Municipal	Eastern	Municipal	46.3	191
Atebubu-Amantin Municipal	Bono East	Municipal	46.0	192
Kassena Nankana Municipal	Upper East	Municipal	45.9	193
Nkwanta North District	Oti	District	45.9	194
East Mamprusi Municipal	North East	Municipal	45.8	195
Pru West District	Bono East	District	45.7	196
Asene-Manso-Akroso District	Eastern	District	45.7	197
Asunafo South District	Ahafo	District	45.6	198

Name	Region	Description	Score	Ranking
Lambussie District	Upper West	District	45.6	199
Nadowli-Kaleo District	Upper West	District	45.6	200
West Akim Municipal	Eastern	Municipal	45.5	201
Nkwanta South Municipal	Oti	Municipal	45.3	202
Atiwa East District	Eastern	District	45.3	203
Sene West District	Bono East	District	45.0	204
Akatsi South District	Volta	District	44.9	205
Nanumba South District	Northern	District	44.9	206
Ajumako/Enyan/Essiam District	Central	District	44.9	207
Nanton District	Northern	District	44.8	208
Central Gonja District	Savannah	District	44.7	209
Aowin Municipal	Western North	Municipal	44.6	210
Juaben Municipal	Ashanti	Municipal	44.4	211
Sawla-Tuna-Kalba District	Savannah	District	44.3	212
Bunkpurugu-Nakpanduri District	North East	District	44.3	213
Mpohor District	Western	District	44.2	214
Wa West District	Upper West	District	44.2	215
South Dayi District	Volta	District	44.1	216
Birim South District	Eastern	District	43.9	217
Wassa Amenfi East Municipal	Western	Municipal	43.8	218
Birim Central Municipal	Eastern	Municipal	43.8	219
Upper West Akim District	Eastern	District	43.7	220
Amenfi Central District	Western	District	43.7	221
Krachi East Municipal	Oti	Municipal	43.6	222
Tatale-Sanguli District	Northern	District	43.6	223
Ga South Municipal	Greater Accra	Municipal	43.5	224
Nanumba North Municipal	Northern	Municipal	43.3	225
Sekyere Kumawu District	Ashanti	District	43.2	226
North Gonja District	Savannah	District	43.2	227
Binduri District	Upper East	District	42.9	228
Achiase District	Eastern	District	42.8	229
Ayensuano District	Eastern	District	42.7	230
Builsa South District	Upper East	District	42.6	231
Gushiegu Municipal	Northern	Municipal	42.6	232
Pru East District	Bono East	District	42.5	233
Zabzugu District	Northern	District	42.4	234
Krachi West District	Oti	District	42.4	235
North Dayi District	Volta	District	42.4	236
Jirapa Municipal	Upper West	Municipal	42.4	237
Kadjebi District	Oti	District	41.8	238

Name	Region	Description	Score	Ranking
Lawra Municipal	Upper West	Municipal	41.5	239
Tain District	Bono	District	40.9	240
Nabdam District	Upper East	District	40.8	241
Kintampo South District	Bono East	District	40.5	242
Akrofuom District	Ashanti	District	40.3	243
East Gonja Municipal	Savannah	Municipal	39.0	244
Karaga District	Northern	District	38.8	245
Krachi Nchumuru District	Oti	District	38.5	246
Kwahu Afram Plains South District	Eastern	District	38.2	247
Kwahu Afram Plains North District	Eastern	District	37.7	248
North-East Gonja District	Savannah	District	37.6	249
Dormaa West District	Bono	District	37.4	250
Akatsi North District	Volta	District	37.3	251
Chereponi District	North East	District	36.3	252
Mion District	Northern	District	36.1	253
Mamprugu-Moagduri District	North East	District	36.1	254
Daffiama-Bussie-Issa District	Upper West	District	35.3	255
Wa East District	Upper West	District	34.8	256
Savelugu Municipal	Northern	Municipal	33.8	257
Yunyoo-Nansuan District	North East	District	33.6	258
Sekyere Afram Plains District	Ashanti	District	33.1	259
Sene East District	Bono East	District	32.1	260

Table A2: Education

Name	Region	Description	Score	Ranking
Ga West Municipal	Greater Accra	Municipal	95.5	1
Kpone-Katamanso Municipal	Greater Accra	Municipal	92.6	2
Adentan Municipal	Greater Accra	Municipal	82.3	3
Awutu Senya East Municipal	Central	Municipal	81.7	4
Gomoa East District	Central	District	76.2	5
Atwima Kwanwoma District	Ashanti	District	74.6	6
Ablekuma West Municipal	Greater Accra	Municipal	73.7	7
Kumbungu District	Northern	District	69.0	8
Kwabre East Municipal	Ashanti	Municipal	65.6	9
Tarkwa-Nsuaem Municipal	Western	Municipal	65.5	10
Atwima Nwabiagya North District	Ashanti	District	61.7	11
Ga Central Municipal	Greater Accra	Municipal	61.0	12
Sagnerigu Municipal	Northern	Municipal	60.4	13
Adansi South District	Ashanti	District	59.5	14
Atwima Nwabiagya Municipal	Ashanti	Municipal	58.6	15
Wa Municipal	Upper West	Municipal	58.5	16
La Nkwantanang-Madina Municipal	Greater Accra	Municipal	57.4	17
Twifo Ati-Morkwa District	Central	District	57.0	18
Agortime Ziope District	Volta	District	55.4	19
Afigya Kwabre South District	Ashanti	District	55.3	20
Bia East District	Western North	District	53.0	21
Ejisu Municipal	Ashanti	Municipal	52.9	22
Sunyani Municipal	Bono	Municipal	52.7	23
Wassa Amenfi East Municipal	Western	Municipal	52.4	24
Suaman District	Western North	District	51.8	25
Ningo-Prampram District	Greater Accra	District	51.3	26
Ejura Sekyedumase District	Ashanti	District	50.9	27
Awutu Senya District	Central	District	49.7	28
Ga East Municipal	Greater Accra	Municipal	49.7	29
Nsawam Adoagyiri Municipal	Eastern	Municipal	49.7	30
Upper Dekyira East Municipal	Central	Municipal	49.4	31
Tamale Metropolitan	Northern	Metropolitan	48.7	32
Offinso South Municipal	Ashanti	Municipal	48.3	33
Ga North Municipal	Greater Accra	Municipal	47.7	34
Bosomtwe District	Ashanti	District	46.8	35
Tema West Municipal	Greater Accra	Municipal	46.8	36
Juaboso District	Western North	District	46.5	37
Ayawaso West Municipal	Greater Accra	Municipal	45.1	38
Agona East District	Central	District	44.8	39

Name	Region	Description	Score	Ranking
Afigya-Kwabre North District	Ashanti	District	44.8	40
Yendi Municipal	Northern	Municipal	44.6	41
Ledzekuku Municipal	Greater Accra	Municipal	44.4	42
Upper Denkyira West District	Central	District	44.1	43
Amansie South District	Ashanti	District	43.4	44
Kwahu West Municipal	Eastern	Municipal	43.0	45
Effutu Municipal	Central	Municipal	42.7	46
Akuapim South Municipal	Eastern	Municipal	42.2	47
Tolon District	Northern	District	42.1	48
Offinso North District	Ashanti	District	41.9	49
Techiman South Municipal	Bono East	Municipal	41.8	50
Twifo Heman Lower Denkyira District	Central	District	41.2	51
Ketu South Municipal	Volta	Municipal	41.2	52
Cape Coast Metropolitan	Central	Metropolitan	40.9	53
Bolgatanga Municipal	Upper East	Municipal	40.8	54
Banda District	Bono	District	40.7	55
Amenfi Central District	Western	District	40.5	56
Amansie West District	Ashanti	District	40.1	57
Kassena Nankana West District	Upper East	District	39.7	58
Sunyani West Municipal	Bono	Municipal	39.1	59
Techiman North District	Bono East	District	38.8	60
Prestea-Huni Valley Municipal	Western	Municipal	38.7	61
Assin South District	Central	District	38.5	62
Sekyere East District	Ashanti	District	38.5	63
Central Tongu District	Volta	District	38.3	64
Keta Municipal	Volta	Municipal	38.3	65
Asante Akim Central Municipal	Ashanti	Municipal	38.1	66
Agona West Municipal	Central	Municipal	37.8	67
Sissala East Municipal	Upper West	Municipal	37.7	68
Wassa Amenfi West Municipal	Western	Municipal	37.4	69
Mampong Municipal	Ashanti	Municipal	37.3	70
Bawku West District	Upper East	District	37.2	71
Sefwi-Wiawso Municipal	Western North	Municipal	37.0	72
Akuapim North Municipal District	Eastern	Municipal	36.9	73
Asutifi North District	Ahafo	District	36.9	74
Shama District	Western	District	36.8	75
Asutifi South District	Ahafo	District	36.7	76
Atwima Mponua District	Ashanti	District	36.7	77
Obuasi Municipal	Ashanti	Municipal	36.1	78
Juaben Municipal	Ashanti	Municipal	36.0	79

Name	Region	Description	Score	Ranking
Bibiani-Ahwiaso-Bekwai Municipal	Western North	Municipal	36.0	80
Nkwanta North District	Oti	District	35.9	81
Kadjebi District	Oti	District	35.8	82
Sekyere South District	Ashanti	District	35.5	83
Wenchi Municipal	Bono	Municipal	35.4	84
Bia West District	Western North	District	35.4	85
Tano North Municipal	Ahafo	Municipal	35.4	86
New Juaben North Municipal District	Eastern	Municipal	35.3	87
Savelugu Municipal	Northern	Municipal	35.0	88
Bole District	Savannah	District	35.0	89
Kintampo South District	Bono East	District	34.8	90
Lower Manya Krobo District	Eastern	District	34.6	91
Bongo District	Upper East	District	34.6	92
Bunkpurugu-Nakpanduri District	North East	District	34.5	93
Bolgatanga East District	Upper East	District	34.4	94
Pusiga District	Upper East	District	34.3	95
Assin Fosu Municipal	Central	Municipal	34.0	96
Assin North Municipal	Central	Municipal	34.0	97
South Tongu District	Volta	District	33.9	98
North Tongu District	Volta	District	33.9	99
Berekum East Municipal	Bono	Municipal	33.8	100
Shai-Osudoku District	Greater Accra	District	33.8	101
Mfantsiman Municipal	Central	Municipal	33.8	102
Garu District	Upper East	District	33.8	103
Suhum Municipal	Eastern	Municipal	33.8	104
Bawku Municipal	Upper East	Municipal	33.7	105
Bodi District	Western North	District	33.5	106
Atiwa East District	Eastern	District	33.4	107
Dormaa East District	Bono	District	33.3	108
Wassa East District	Western	District	33.2	109
Asunafo North Municipal	Ahafo	Municipal	33.2	110
Tano South Municipal	Ahafo	Municipal	33.1	111
Ashaiman Municipal	Greater Accra	Municipal	33.0	112
Nanumba South District	Northern	District	33.0	113
Obuasi East District	Ashanti	District	32.9	114
Ekumfi District	Central	District	32.9	115
New Juaben South Municipal	Eastern	Municipal	32.8	116
Adansi North District	Ashanti	District	32.7	117
West Gonja Municipal	Savannah	Municipal	32.7	118
Ahafo Ano North Municipal	Ashanti	Municipal	32.7	119

Name	Region	Description	Score	Ranking
West Mamprusi Municipal	North East	Municipal	32.6	120
Yilo Krobo Municipal	Eastern	Municipal	32.6	121
Tema Metropolitan	Greater Accra	Metropolitan	32.6	122
Nkoranza South Municipal	Bono East	Municipal	32.6	123
Nzema East Municipal	Western	Municipal	32.5	124
Adansi Asokwa District	Ashanti	District	32.5	125
Asante Akim South Municipal	Ashanti	Municipal	32.2	126
Komenda/Edina/Eguafo/Abirem Municipal	Central	Municipal	32.1	127
Sissala West District	Upper West	District	32.0	128
Bekwai Asante Municipal	Ashanti	Municipal	31.9	129
Ketu North Municipal	Volta	Municipal	31.7	130
Chereponi District	North East	District	31.6	131
Ellembele District	Western	District	31.4	132
Nkwanta South Municipal	Oti	Municipal	31.4	133
Jaman South Municipal	Bono	Municipal	31.3	134
Biakoye Nkonya District	Oti	District	31.2	135
Saboba District	Northern	District	31.1	136
East Mamprusi Municipal	North East	Municipal	31.0	137
Nadowli-Kaleo District	Upper West	District	30.9	138
Asante Akim North District	Ashanti	District	30.9	139
Pru East District	Bono East	District	30.8	140
Nandom Municipal	Upper West	Municipal	30.6	141
Bosome Freho District	Ashanti	District	30.4	142
Berekum West District	Bono	District	30.4	143
Nanumba North Municipal	Northern	Municipal	30.3	144
Ahafo Ano South East District	Ashanti	District	30.3	145
Daffiama-Bussie-Issa District	Upper West	District	30.2	146
Kwaebibirem Municipal	Eastern	Municipal	30.2	147
Kpando Municipal	Volta	Municipal	30.2	148
Jaman North District	Bono	District	30.2	149
Sefwi Akontombra District	Western North	District	30.1	150
Kpandai District	Northern	District	29.9	151
Mpohor District	Western	District	29.8	152
Ada East District	Greater Accra	District	29.7	153
Nabdam District	Upper East	District	29.6	154
Wa West District	Upper West	District	29.6	155
Ada West District	Greater Accra	District	29.6	156
Anloga District	Volta	District	29.5	157
Lambussie District	Upper West	District	29.5	158
Kwahu South District	Eastern	District	29.4	159

Name	Region	Description	Score	Ranking
South Dayi District	Volta	District	29.3	160
Asunafo South District	Ahafo	District	29.2	161
Krachi West District	Oti	District	29.2	162
Atebubu-Amantin Municipal	Bono East	Municipal	29.2	163
Aowin Municipal	Western North	Municipal	29.1	164
Asokwa Municipal	Ashanti	Municipal	28.9	165
Abura/Asebu/Kwamankese District	Central	District	28.9	166
Tempane District	Upper East	District	28.8	167
Builsa North District	Upper East	District	28.7	168
Tain District	Bono	District	28.6	169
Birim Central Municipal	Eastern	Municipal	28.4	170
Ajumako/Enyan/Essiam District	Central	District	28.2	171
Ho Municipal	Volta	Municipal	28.2	172
Asikuma/Odoben/Brakwa District	Central	District	28.1	173
Ahanta West Municipal	Western	Municipal	28.1	174
Jasikan District	Oti	District	27.9	175
La Dade-Kotopon Municipal	Greater Accra	Municipal	27.8	176
Zabzugu District	Northern	District	27.8	177
Abuakwa South Municipal	Eastern	Municipal	27.8	178
Ayensuano District	Eastern	District	27.7	179
Binduri District	Upper East	District	27.6	180
Sekyere Kumawu District	Ashanti	District	27.5	181
Karaga District	Northern	District	27.4	182
Akatsi North District	Volta	District	27.3	183
Atiwa West District	Eastern	District	27.3	184
Dormaa Central Municipal	Bono	Municipal	27.2	185
Asuogyaman District	Eastern	District	27.1	186
Weija-Gbawe Municipal	Greater Accra	Municipal	27.1	187
Ahafo Ano South-West District	Ashanti	District	27.1	188
North Dayi District	Volta	District	27.1	189
Nanton District	Northern	District	27.0	190
Wa East District	Upper West	District	27.0	191
Kintampo North Municipal	Bono East	Municipal	27.0	192
Kassena Nankana Municipal	Upper East	Municipal	26.9	193
Lawra Municipal	Upper West	Municipal	26.8	194
Asene-Manso-Akroso District	Eastern	District	26.4	195
Dormaa West District	Bono	District	26.4	196
Birim North District	Eastern	District	26.4	197
Krowor Municipal	Greater Accra	Municipal	26.3	198
Fanteakwa South District	Eastern	District	26.2	199

Name	Region	Description	Score	Ranking
Gomoa West District	Central	District	26.2	200
Talensi District	Upper East	District	26.1	201
Sekyere Central District	Ashanti	District	25.7	202
West Akim Municipal	Eastern	Municipal	25.7	203
Upper West Akim District	Eastern	District	25.5	204
Krachi Nchumuru District	Oti	District	25.4	205
Pru West District	Bono East	District	25.3	206
Nkoranza North District	Bono East	District	25.2	207
Upper Manya Krobo District	Eastern	District	25.2	208
Ho West District	Volta	District	25.1	209
Builsa South District	Upper East	District	24.9	210
Sene West District	Bono East	District	24.6	211
Fanteakwa North District	Eastern	District	24.4	212
Amansie Central District	Ashanti	District	24.3	213
Abuakwa North Municipal	Eastern	Municipal	24.3	214
Ablekuma North Municipal	Greater Accra	Municipal	24.1	215
Sekyere Afram Plains District	Ashanti	District	23.9	216
Sekondi-Takoradi Metropolitan	Western	Metropolitan	23.8	217
Jirapa Municipal	Upper West	Municipal	23.8	218
Akyemansa District	Eastern	District	23.3	219
Adaklu District	Volta	District	23.1	220
Hohoe Municipal	Volta	Municipal	23.1	221
Denkyembour District	Eastern	District	23.0	222
Tatale-Sanguli District	Northern	District	22.8	223
Jomoro Municipal	Western	Municipal	22.5	224
North-East Gonja District	Savannah	District	22.3	225
Central Gonja District	Savannah	District	22.2	226
Kumasi Metropolitan	Ashanti	Metropolitan	21.9	227
Mion District	Northern	District	21.8	228
Suame Municipal	Ashanti	Municipal	21.8	229
Effia/Kwesimintsim Municipal	Western	Municipal	21.3	230
East Gonja Municipal	Savannah	Municipal	20.6	231
Okere District	Eastern	District	20.5	232
Korle-Klottey Municipal	Greater Accra	Municipal	20.4	233
Kwahu East District	Eastern	District	20.3	234
Gushiegu Municipal	Northern	Municipal	20.1	235
Yunyoo-Nansuan District	North East	District	19.8	236
Birim South District	Eastern	District	19.4	237
Krachi East Municipal	Oti	Municipal	19.4	238
Achiase District	Eastern	District	19.4	239

Name	Region	Description	Score	Ranking
Mamprugu-Moagduri District	North East	District	19.2	240
Accra Metropolitan	Greater Accra	Metropolitan	19.2	241
Afadzato South District	Volta	District	19.1	242
Gomoa Central Municipal	Central	Municipal	19.1	243
Ga South Municipal	Greater Accra	Municipal	18.9	244
Ayawaso Central Municipal	Greater Accra	Municipal	18.8	245
Oforikrom Municipal	Ashanti	Municipal	18.7	246
Akatsi South District	Volta	District	18.5	247
North Gonja District	Savannah	District	18.5	248
Sene East District	Bono East	District	18.3	249
Sawla-Tuna-Kalba District	Savannah	District	18.2	250
Ayawaso East District	Greater Accra	District	17.6	251
Ablekuma Central Municipal	Greater Accra	Municipal	17.3	252
Asokore Mampong Municipal	Ashanti	Municipal	17.2	253
Kwadaso Municipal	Ashanti	Municipal	16.8	254
Old Tafo Municipal	Ashanti	Municipal	16.8	255
Akrofuom District	Ashanti	District	16.6	256
Okaikwei North Municipal	Greater Accra	Municipal	16.2	257
Kwahu Afram Plains South District	Eastern	District	14.8	258
Kwahu Afram Plains North District	Eastern	District	12.0	259
Ayawaso North Municipal	Greater Accra	Municipal	11.1	260

Table A3: Health

Name	Region	Description	Score	Ranking
Shai-Osudoku District	Greater Accra	-		
		District	77.4	1
Tamale Metropolitan	Northern	Metropolitan	77.4	2
Nsawam Adoagyiri Municipal	Eastern	Municipal	73.3	3
Kumbungu District	Northern	District	72.7	4
Tarkwa-Nsuaem Municipal	Western	Municipal	66.9	5
Ejura Sekyedumase District	Ashanti	District	64.7	6
Afigya Kwabre South District	Ashanti	District	63.9	7
Offinso North District	Ashanti	District	63.8	8
Ga West Municipal	Greater Accra	Municipal	62.8	9
Ejisu Municipal	Ashanti	Municipal	60.5	10
Awutu Senya East Municipal	Central	Municipal	60.2	11
Atwima Nwabiagya Municipal	Ashanti	Municipal	59.3	12
Atwima Nwabiagya North District	Ashanti	District	55.3	13
Bole District	Savannah	District	54.7	14
Korle-Klottey Municipal	Greater Accra	Municipal	52.6	15
Techiman South Municipal	Bono East	Municipal	51.7	16
Wa Municipal	Upper West	Municipal	51.3	17
East Mamprusi Municipal	North East	Municipal	49.4	18
Bia East District	Western North	District	49.3	19
Tolon District	Northern	District	48.2	20
Bawku Municipal	Upper East	Municipal	47.4	21
Asante Akim North District	Ashanti	District	47.2	22
Yendi Municipal	Northern	Municipal	47.1	23
Agona West Municipal	Central	Municipal	45.8	24
New Juaben South Municipal	Eastern	Municipal	44.4	25
Nkwanta North District	Oti	District	44.4	26
Sissala East Municipal	Upper West	Municipal	44.2	27
Wassa Amenfi West Municipal	Western	Municipal	43.6	28
Mamprugu-Moagduri District	North East	District	43.5	29
Karaga District	Northern	District	43.5	30
Atwima Mponua District	Ashanti	District	43.4	31
Old Tafo Municipal	Ashanti	Municipal	43.3	32
Kintampo North Municipal	Bono East	Municipal	43.2	33
Pusiga District	Upper East	District	42.9	34
Tatale-Sanguli District	Northern	District	42.6	35
Gushiegu Municipal	Northern	Municipal	41.9	36
Wenchi Municipal	Bono	Municipal	41.4	37
Zabzugu District	Northern	District	41.4	38
Savelugu Municipal	Northern	Municipal	41.1	39

Name	Region	Description	Score	Ranking
Bongo District	Upper East	District	40.9	40
Upper Dekyira East Municipal	Central	Municipal	40.5	41
Berekum East Municipal	Bono	Municipal	39.5	42
Awutu Senya District	Central	District	39.5	43
West Gonja Municipal	Savannah	Municipal	39.5	44
Kpone-Katamanso Municipal	Greater Accra	Municipal	39.4	45
Juaboso District	Western North	District	39.3	46
Amansie South District	Ashanti	District	39.3	47
Bolgatanga Municipal	Upper East	Municipal	39.0	48
Adentan Municipal	Greater Accra	Municipal	38.7	49
Keta Municipal	Volta	Municipal	38.6	50
La Nkwantanang-Madina Municipal	Greater Accra	Municipal	38.4	51
Pru East District	Bono East	District	38.3	52
Ellembele District	Western	District	38.3	53
Bosomtwe District	Ashanti	District	38.0	54
Jaman South Municipal	Bono	Municipal	37.8	55
Nkoranza South Municipal	Bono East	Municipal	37.7	56
Krachi West District	Oti	District	37.6	57
Obuasi East District	Ashanti	District	37.6	58
Ningo-Prampram District	Greater Accra	District	37.5	59
Twifo Ati-Morkwa District	Central	District	37.3	60
Central Gonja District	Savannah	District	37.2	61
Kwabre East Municipal	Ashanti	Municipal	37.2	62
Chereponi District	North East	District	36.4	63
Ayawaso West Municipal	Greater Accra	Municipal	36.3	64
Sekyere East District	Ashanti	District	36.1	65
Kpandai District	Northern	District	36.1	66
Kwahu West Municipal	Eastern	Municipal	35.7	67
Sawla-Tuna-Kalba District	Savannah	District	35.3	68
Tempane District	Upper East	District	35.3	69
Bawku West District	Upper East	District	35.3	70
Nanumba South District	Northern	District	35.1	71
Offinso South Municipal	Ashanti	Municipal	34.9	72
Tema Metropolitan	Greater Accra	Metropolitan	34.8	73
Ahanta West Municipal	Western	Municipal	34.8	74
Ledzekuku Municipal	Greater Accra	Municipal	34.7	75
Garu District	Upper East	District	34.6	76
Sene West District	Bono East	District	34.5	77
Juaben Municipal	Ashanti	Municipal	34.4	78
Atwima Kwanwoma District	Ashanti	District	34.4	79

Name	Region	Description	Score	Ranking
Ashaiman Municipal	Greater Accra	Municipal	34.3	80
Saboba District	Northern	District	34.3	81
Mpohor District	Western	District	34.1	82
Adansi North District	Ashanti	District	33.9	83
Amenfi Central District	Western	District	33.9	84
Mion District	Northern	District	33.9	85
Sagnerigu Municipal	Northern	Municipal	33.9	86
Ayawaso North Municipal	Greater Accra	Municipal	33.8	87
Lower Manya Krobo District	Eastern	District	33.8	88
Nanumba North Municipal	Northern	Municipal	33.7	89
Asante Akim Central Municipal	Ashanti	Municipal	33.5	90
Asunafo North Municipal	Ahafo	Municipal	33.5	91
Amansie West District	Ashanti	District	33.2	92
Asikuma/Odoben/Brakwa District	Central	District	33.2	93
Pru West District	Bono East	District	33.2	94
Jaman North District	Bono	District	33.1	95
Sekyere South District	Ashanti	District	33.1	96
Dormaa East District	Bono	District	32.9	97
Tano North Municipal	Ahafo	Municipal	32.8	98
Upper Denkyira West District	Central	District	32.7	99
Shama District	Western	District	32.6	100
Kwahu South District	Eastern	District	32.5	101
Nanton District	Northern	District	32.4	102
West Mamprusi Municipal	North East	Municipal	32.3	103
Bunkpurugu-Nakpanduri District	North East	District	32.0	104
Cape Coast Metropolitan	Central	Metropolitan	31.9	105
Wa West District	Upper West	District	31.9	106
Bia West District	Western North	District	31.7	107
Bibiani-Ahwiaso-Bekwai Municipal	Western North	Municipal	31.7	108
Biakoye Nkonya District	Oti	District	31.6	109
Atebubu-Amantin Municipal	Bono East	Municipal	31.4	110
Suhum Municipal	Eastern	Municipal	31.2	111
Nzema East Municipal	Western	Municipal	30.8	112
Ahafo Ano South-West District	Ashanti	District	30.6	113
Ahafo Ano South East District	Ashanti	District	30.5	114
Afigya-Kwabre North District	Ashanti	District	30.4	115
Nadowli-Kaleo District	Upper West	District	30.2	116
Bolgatanga East District	Upper East	District	30.2	117
North Gonja District	Savannah	District	30.0	118
North Tongu District	Volta	District	30.0	119

Name	Region	Description	Score	Ranking
Sunyani West Municipal	Bono	Municipal	30.0	120
Techiman North District	Bono East	District	29.7	121
Asante Akim South Municipal	Ashanti	Municipal	29.7	122
Mfantsiman Municipal	Central	Municipal	29.6	123
Talensi District	Upper East	District	29.5	124
Denkyembour District	Eastern	District	29.4	125
Kumasi Metropolitan	Ashanti	Metropolitan	29.2	126
Weija-Gbawe Municipal	Greater Accra	Municipal	29.2	127
Krachi Nchumuru District	Oti	District	29.0	128
Dormaa Central Municipal	Bono	Municipal	28.7	129
Ekumfi District	Central	District	28.6	130
Asutifi North District	Ahafo	District	28.6	131
Atiwa East District	Eastern	District	28.6	132
Abuakwa South Municipal	Eastern	Municipal	28.6	133
Wassa East District	Western	District	28.5	134
Bekwai Asante Municipal	Ashanti	Municipal	28.4	135
Assin Fosu Municipal	Central	Municipal	28.4	136
Asunafo South District	Ahafo	District	28.3	137
Ga North Municipal	Greater Accra	Municipal	27.9	138
Kwaebibirem Municipal	Eastern	Municipal	27.7	139
Dormaa West District	Bono	District	27.6	140
Akuapim North Municipal District	Eastern	Municipal	27.5	141
Gomoa West District	Central	District	27.4	142
Fanteakwa North District	Eastern	District	27.2	143
Kadjebi District	Oti	District	27.0	144
Abura/Asebu/Kwamankese District	Central	District	27.0	145
Obuasi Municipal	Ashanti	Municipal	26.8	146
Mampong Municipal	Ashanti	Municipal	26.8	147
South Tongu District	Volta	District	26.6	148
Gomoa East District	Central	District	26.6	149
Adansi Asokwa District	Ashanti	District	26.5	150
Sissala West District	Upper West	District	26.5	151
Adansi South District	Ashanti	District	26.4	152
Nandom Municipal	Upper West	Municipal	26.3	153
Krachi East Municipal	Oti	Municipal	26.3	154
Kintampo South District	Bono East	District	26.3	155
Yilo Krobo Municipal	Eastern	Municipal	26.2	156
Suaman District	Western North	District	26.1	157
Komenda/Edina/Eguafo/ Abirem Municipal	Central	Municipal	25.9	158
Bosome Freho District	Ashanti	District	25.9	159

Name	Region	Description	Score	Ranking
Effutu Municipal	Central	Municipal	25.9	160
South Dayi District	Volta	District	25.7	161
Birim North District	Eastern	District	25.4	162
Ahafo Ano North Municipal	Ashanti	Municipal	25.0	163
Nkwanta South Municipal	Oti	Municipal	24.9	164
Okere District	Eastern	District	24.9	165
Amansie Central District	Ashanti	District	24.8	166
Akuapim South Municipal	Eastern	Municipal	24.7	167
Asutifi South District	Ahafo	District	24.5	168
Daffiama-Bussie-Issa District	Upper West	District	24.4	169
Nabdam District	Upper East	District	24.3	170
Wa East District	Upper West	District	24.1	171
Ada East District	Greater Accra	District	24.0	172
Nkoranza North District	Bono East	District	24.0	173
Akatsi South District	Volta	District	23.8	174
Kpando Municipal	Volta	Municipal	23.7	175
Okaikwei North Municipal	Greater Accra	Municipal	23.7	176
Kassena Nankana West District	Upper East	District	23.7	177
Agortime Ziope District	Volta	District	23.6	178
Jasikan District	Oti	District	23.4	179
Asokore Mampong Municipal	Ashanti	Municipal	23.4	180
Ga East Municipal	Greater Accra	Municipal	23.4	181
Ayawaso East District	Greater Accra	District	23.3	182
Upper West Akim District	Eastern	District	23.1	183
Bodi District	Western North	District	22.9	184
Central Tongu District	Volta	District	22.9	185
New Juaben North Municipal District	Eastern	Municipal	22.7	186
Sene East District	Bono East	District	22.7	187
Fanteakwa South District	Eastern	District	22.4	188
North Dayi District	Volta	District	22.2	189
West Akim Municipal	Eastern	Municipal	22.0	190
Builsa South District	Upper East	District	22.0	191
La Dade-Kotopon Municipal	Greater Accra	Municipal	21.9	192
Upper Manya Krobo District	Eastern	District	21.8	193
Yunyoo-Nansuan District	North East	District	21.8	194
Ketu South Municipal	Volta	Municipal	21.8	195
East Gonja Municipal	Savannah	Municipal	21.6	196
Atiwa West District	Eastern	District	21.5	197
Kwahu Afram Plains North District	Eastern	District	21.5	198
Abuakwa North Municipal	Eastern	Municipal	21.4	199

Name	Region	Description	Score	Ranking
Jirapa Municipal	Upper West	Municipal	21.2	200
Assin South District	Central	District	21.2	201
Asene-Manso-Akroso District	Eastern	District	21.1	202
Twifo Heman Lower Denkyira District	Central	District	20.7	203
Tain District	Bono	District	20.5	204
Sefwi-Wiawso Municipal	Western North	Municipal	20.3	205
Sekyere Afram Plains District	Ashanti	District	20.3	206
Tema West Municipal	Greater Accra	Municipal	20.0	207
Ayensuano District	Eastern	District	20.0	208
Tano South Municipal	Ahafo	Municipal	19.7	209
North-East Gonja District	Savannah	District	19.6	210
Agona East District	Central	District	19.6	211
Krowor Municipal	Greater Accra	Municipal	19.2	212
Banda District	Bono	District	19.2	213
Ketu North Municipal	Volta	Municipal	19.2	214
Birim Central Municipal	Eastern	Municipal	19.1	215
Oforikrom Municipal	Ashanti	Municipal	18.8	216
Builsa North District	Upper East	District	18.8	217
Sekyere Kumawu District	Ashanti	District	18.8	218
Achiase District	Eastern	District	18.8	219
Jomoro Municipal	Western	Municipal	18.2	220
Ho West District	Volta	District	18.2	221
Assin North Municipal	Central	Municipal	18.2	222
Accra Metropolitan	Greater Accra	Metropolitan	18.0	223
Binduri District	Upper East	District	17.8	224
Lawra Municipal	Upper West	Municipal	17.8	225
Ga South Municipal	Greater Accra	Municipal	17.8	226
Kwahu East District	Eastern	District	17.8	227
Aowin Municipal	Western North	Municipal	17.6	228
Lambussie District	Upper West	District	17.5	229
Ga Central Municipal	Greater Accra	Municipal	17.5	230
Ho Municipal	Volta	Municipal	16.8	231
Ajumako/Enyan/Essiam District	Central	District	16.7	232
Ada West District	Greater Accra	District	16.5	233
Adaklu District	Volta	District	16.4	234
Afadzato South District	Volta	District	16.4	235
Asuogyaman District	Eastern	District	16.3	236
Kwahu Afram Plains South District	Eastern	District	16.2	237
Kassena Nankana Municipal	Upper East	Municipal	16.0	238
Akrofuom District	Ashanti	District	15.6	239

Name	Region	Description	Score	Ranking
Kwadaso Municipal	Ashanti	Municipal	15.6	240
Gomoa Central Municipal	Central	Municipal	15.3	241
Effia/Kwesimintsim Municipal	Western	Municipal	15.2	242
Sekondi-Takoradi Metropolitan	Western	Metropolitan	15.0	243
Sekyere Central District	Ashanti	District	14.7	244
Prestea-Huni Valley Municipal	Western	Municipal	13.5	245
Wassa Amenfi East Municipal	Western	Municipal	13.4	246
Birim South District	Eastern	District	12.8	247
Sunyani Municipal	Bono	Municipal	12.4	248
Sefwi Akontombra District	Western North	District	11.6	249
Anloga District	Volta	District	10.8	250
Akyemansa District	Eastern	District	9.9	251
Hohoe Municipal	Volta	Municipal	9.5	252
Ayawaso Central Municipal	Greater Accra	Municipal	7.9	253
Berekum West District	Bono	District	7.8	254
Asokwa Municipal	Ashanti	Municipal	6.7	255
Ablekuma Central Municipal	Greater Accra	Municipal	5.5	256
Akatsi North District	Volta	District	5.4	257
Ablekuma North Municipal	Greater Accra	Municipal	5.3	258
Suame Municipal	Ashanti	Municipal	4.5	259
Ablekuma West Municipal	Greater Accra	Municipal	4.0	260

Table A4: Water and Sanitation

Name	Region	Description	Score	Ranking
Adentan Municipal	Greater Accra	Municipal	94.5	1
La Nkwantanang-Madina Municipal	Greater Accra	Municipal	93.0	2
Tema Metropolitan	Greater Accra	Metropolitan	92.5	3
Suaman District	Western North	District	92.2	4
Ablekuma North Municipal	Greater Accra	Municipal	91.7	5
Agona East District	Central	District	91.7	6
Birim North District	Eastern	District	91.0	7
Ayawaso West Municipal	Greater Accra	Municipal	90.4	8
Ho Municipal	Volta	Municipal	90.4	9
La Dade-Kotopon Municipal	Greater Accra	Municipal	90.4	10
Keta Municipal	Volta	Municipal	90.1	11
Agona West Municipal	Central	Municipal	90.1	12
Sissala East Municipal	Upper West	Municipal	90.0	13
Abura/Asebu/Kwamankese District	Central	District	89.8	14
Akyemansa District	Eastern	District	89.6	15
Assin South District	Central	District	89.2	16
Afadzato South District	Volta	District	88.7	17
Asokwa Municipal	Ashanti	Municipal	88.5	18
Sissala West District	Upper West	District	88.4	19
Okere District	Eastern	District	88.1	20
Kwahu West Municipal	Eastern	Municipal	87.9	21
Ga Central Municipal	Greater Accra	Municipal	87.4	22
Ada East District	Greater Accra	District	87.3	23
Jasikan District	Oti	District	87.0	24
Kintampo North Municipal	Bono East	Municipal	87.0	25
Twifo Ati-Morkwa District	Central	District	86.8	26
Assin Fosu Municipal	Central	Municipal	86.7	27
Tarkwa-Nsuaem Municipal	Western	Municipal	86.6	28
Asuogyaman District	Eastern	District	86.6	29
Berekum West District	Bono	District	86.6	30
Akuapim North Municipal District	Eastern	Municipal	86.5	31
Hohoe Municipal	Volta	Municipal	86.5	32
Sekondi-Takoradi Metropolitan	Western	Metropolitan	86.5	33
Ashaiman Municipal	Greater Accra	Municipal	86.3	34
Dormaa Central Municipal	Bono	Municipal	86.3	35
Sekyere South District	Ashanti	District	86.2	36
Sunyani West Municipal	Bono	Municipal	86.2	37
Kwaebibirem Municipal	Eastern	Municipal	85.9	38
Komenda/Edina/Eguafo/ Abirem Municipal		Municipal	85.7	39

Name	Region	Description	Score	Ranking
Kwadaso Municipal	Ashanti	Municipal	85.4	40
Yilo Krobo Municipal	Eastern	Municipal	85.3	41
Asante Akim North District	Ashanti	District	85.3	42
Weija-Gbawe Municipal	Greater Accra	Municipal	85.2	43
South Tongu District	Volta	District	85.2	44
Jaman North District	Bono	District	85.2	45
Nadowli-Kaleo District	Upper West	District	84.9	46
Cape Coast Metropolitan	Central	Metropolitan	84.8	47
Upper Manya Krobo District	Eastern	District	84.7	48
Gomoa West District	Central	District	84.5	49
Lambussie District	Upper West	District	84.1	50
Atwima Mponua District	Ashanti	District	84.0	51
Amansie West District	Ashanti	District	84.0	52
Ga North Municipal	Greater Accra	Municipal	83.8	53
Ayawaso East District	Greater Accra	District	83.8	54
Techiman South Municipal	Bono East	Municipal	83.8	55
Asikuma/Odoben/Brakwa District	Central	District	83.7	56
Gomoa Central Municipal	Central	Municipal	83.6	57
Bawku West District	Upper East	District	83.4	58
Kwabre East Municipal	Ashanti	Municipal	83.4	59
Adansi Asokwa District	Ashanti	District	83.4	60
Yendi Municipal	Northern	Municipal	83.3	61
Sefwi Akontombra District	Western North	District	83.3	62
Abuakwa South Municipal	Eastern	Municipal	83.1	63
Jirapa Municipal	Upper West	Municipal	82.9	64
Fanteakwa North District	Eastern	District	82.8	65
Atwima Nwabiagya Municipal	Ashanti	Municipal	82.6	66
Anloga District	Volta	District	82.5	67
Nsawam Adoagyiri Municipal	Eastern	Municipal	82.5	68
Kpando Municipal	Volta	Municipal	82.4	69
Bolgatanga East District	Upper East	District	82.1	70
Ahafo Ano South-West District	Ashanti	District	82.1	71
Ho West District	Volta	District	82.0	72
West Mamprusi Municipal	North East	Municipal	81.9	73
Wassa East District	Western	District	81.7	74
Akatsi South District	Volta	District	81.5	75
Jomoro Municipal	Western	Municipal	81.5	76
Ajumako/Enyan/Essiam District	Central	District	81.5	77
Nzema East Municipal	Western	Municipal	81.4	78
Bekwai Asante Municipal	Ashanti	Municipal	81.2	79

Name	Region	Description	Score	Ranking
Builsa North District	Upper East	District	81.2	80
Asante Akim Central Municipal	Ashanti	Municipal	80.9	81
Asokore Mampong Municipal	Ashanti	Municipal	80.9	82
Ablekuma Central Municipal	Greater Accra	Municipal	80.8	83
Fanteakwa South District	Eastern	District	80.7	84
Nanton District	Northern	District	80.6	85
Kumasi Metropolitan	Ashanti	Metropolitan	80.5	86
Birim South District	Eastern	District	80.5	87
Dormaa East District	Bono	District	80.5	88
Gomoa East District	Central	District	80.5	89
Shai-Osudoku District	Greater Accra	District	80.4	90
Sefwi-Wiawso Municipal	Western North	Municipal	80.2	91
Nkoranza South Municipal	Bono East	Municipal	80.2	92
Bongo District	Upper East	District	80.1	93
Berekum East Municipal	Bono	Municipal	80.0	94
Tema West Municipal	Greater Accra	Municipal	79.9	95
Wassa Amenfi West Municipal	Western	Municipal	79.8	96
Nkoranza North District	Bono East	District	79.7	97
Talensi District	Upper East	District	79.6	98
Adaklu District	Volta	District	79.6	99
Krowor Municipal	Greater Accra	Municipal	79.5	100
Awutu Senya District	Central	District	79.5	101
Sekyere Central District	Ashanti	District	79.1	102
Asunafo North Municipal	Ahafo	Municipal	79.1	103
Afigya-Kwabre North District	Ashanti	District	79.0	104
Korle-Klottey Municipal	Greater Accra	Municipal	79.0	105
Pru West District	Bono East	District	78.9	106
Effutu Municipal	Central	Municipal	78.9	107
Ketu North Municipal	Volta	Municipal	78.8	108
Biakoye Nkonya District	Oti	District	78.7	109
Kassena Nankana West District	Upper East	District	78.7	110
Lower Manya Krobo District	Eastern	District	78.6	111
Lawra Municipal	Upper West	Municipal	78.4	112
Garu District	Upper East	District	78.3	113
Ayensuano District	Eastern	District	78.2	114
Ayawaso Central Municipal	Greater Accra	Municipal	78.2	115
Ada West District	Greater Accra	District	78.1	116
Accra Metropolitan	Greater Accra	Metropolitan	78.0	117
Atiwa West District	Eastern	District	77.9	118
Asutifi North District	Ahafo	District	77.8	119

Name	Region	Description	Score	Ranking
Ahanta West Municipal	Western	Municipal	77.8	120
Banda District	Bono	District	77.7	121
Kpone-Katamanso Municipal	Greater Accra	Municipal	77.6	122
Nkwanta South Municipal	Oti	Municipal	77.6	123
Twifo Heman Lower Denkyira District	Central	District	77.3	124
Krachi East Municipal	Oti	Municipal	77.0	125
Ketu South Municipal	Volta	Municipal	77.0	126
Ledzekuku Municipal	Greater Accra	Municipal	77.0	127
New Juaben South Municipal	Eastern	Municipal	76.8	128
Ablekuma West Municipal	Greater Accra	Municipal	76.7	129
North Tongu District	Volta	District	76.6	130
Adansi North District	Ashanti	District	76.6	131
Wa Municipal	Upper West	Municipal	76.6	132
Effia/Kwesimintsim Municipal	Western	Municipal	76.6	133
Kwahu East District	Eastern	District	76.6	134
Bawku Municipal	Upper East	Municipal	76.6	135
Asunafo South District	Ahafo	District	76.6	136
Kwahu Afram Plains North District	Eastern	District	76.5	137
Ga West Municipal	Greater Accra	Municipal	76.5	138
Sunyani Municipal	Bono	Municipal	76.4	139
Ningo-Prampram District	Greater Accra	District	76.3	140
Nandom Municipal	Upper West	Municipal	76.3	141
Bibiani-Ahwiaso-Bekwai Municipal	Western North	Municipal	75.8	142
Mfantsiman Municipal	Central	Municipal	75.5	143
Suhum Municipal	Eastern	Municipal	75.2	144
Denkyembour District	Eastern	District	75.2	145
Oforikrom Municipal	Ashanti	Municipal	75.1	146
New Juaben North Municipal District	Eastern	Municipal	75.0	147
Techiman North District	Bono East	District	74.9	148
Asene-Manso-Akroso District	Eastern	District	74.7	149
Ahafo Ano South East District	Ashanti	District	74.7	150
Tatale-Sanguli District	Northern	District	74.7	151
North Gonja District	Savannah	District	74.7	152
Aowin Municipal	Western North	Municipal	74.6	153
Offinso North District	Ashanti	District	74.6	154
Wa West District	Upper West	District	74.0	155
Saboba District	Northern	District	73.7	156
Kassena Nankana Municipal	Upper East	Municipal	73.3	157
Kwahu South District	Eastern	District	73.3	158
East Gonja Municipal	Savannah	Municipal	73.3	159

Name	Region	Description	Score	Ranking
Abuakwa North Municipal	Eastern	Municipal	73.3	160
Offinso South Municipal	Ashanti	Municipal	73.1	161
Asutifi South District	Ahafo	District	73.1	162
Ahafo Ano North Municipal	Ashanti	Municipal	72.8	163
Assin North Municipal	Central	Municipal	72.7	164
West Gonja Municipal	Savannah	Municipal	72.6	165
Ellembele District	Western	District	72.5	166
Bolgatanga Municipal	Upper East	Municipal	72.3	167
Savelugu Municipal	Northern	Municipal	72.2	168
Agortime Ziope District	Volta	District	72.2	169
Bia West District	Western North	District	72.2	170
Central Tongu District	Volta	District	72.0	171
Bia East District	Western North	District	72.0	172
Okaikwei North Municipal	Greater Accra	Municipal	71.8	173
Tamale Metropolitan	Northern	Metropolitan	71.8	174
Tano South Municipal	Ahafo	Municipal	71.8	175
Obuasi Municipal	Ashanti	Municipal	71.5	176
Pusiga District	Upper East	District	71.5	177
Wenchi Municipal	Bono	Municipal	71.4	178
Ejisu Municipal	Ashanti	Municipal	71.2	179
North-East Gonja District	Savannah	District	70.9	180
Juaboso District	Western North	District	70.9	181
Suame Municipal	Ashanti	Municipal	70.8	182
Asante Akim South Municipal	Ashanti	Municipal	70.8	183
Obuasi East District	Ashanti	District	70.8	184
Ayawaso North Municipal	Greater Accra	Municipal	70.6	185
Ejura Sekyedumase District	Ashanti	District	70.6	186
Ga East Municipal	Greater Accra	Municipal	70.3	187
Awutu Senya East Municipal	Central	Municipal	70.2	188
Sawla-Tuna-Kalba District	Savannah	District	70.2	189
Ekumfi District	Central	District	70.1	190
Atwima Kwanwoma District	Ashanti	District	69.9	191
North Dayi District	Volta	District	69.4	192
Tano North Municipal	Ahafo	Municipal	69.4	193
Kadjebi District	Oti	District	69.3	194
Achiase District	Eastern	District	69.3	195
Akuapim South Municipal	Eastern	Municipal	69.3	196
Upper Dekyira East Municipal	Central	Municipal	68.6	197
Sekyere Kumawu District	Ashanti	District	68.4	198
Sagnerigu Municipal	Northern	Municipal	68.2	199

Name	Region	Description	Score	Ranking
Amansie South District	Ashanti	District	68.2	200
Shama District	Western	District	68.1	201
Tempane District	Upper East	District	67.8	202
Amansie Central District	Ashanti	District	67.8	203
Sekyere East District	Ashanti	District	67.2	204
Prestea-Huni Valley Municipal	Western	Municipal	66.8	205
Bodi District	Western North	District	66.7	206
Birim Central Municipal	Eastern	Municipal	66.7	207
Upper West Akim District	Eastern	District	66.6	208
Juaben Municipal	Ashanti	Municipal	66.6	209
Old Tafo Municipal	Ashanti	Municipal	66.1	210
Builsa South District	Upper East	District	65.4	211
Tolon District	Northern	District	65.2	212
Nanumba South District	Northern	District	65.0	213
Kwahu Afram Plains South District	Eastern	District	64.9	214
South Dayi District	Volta	District	64.7	215
East Mamprusi Municipal	North East	Municipal	64.6	216
West Akim Municipal	Eastern	Municipal	64.4	217
Krachi West District	Oti	District	64.2	218
Afigya Kwabre South District	Ashanti	District	64.1	219
Central Gonja District	Savannah	District	63.9	220
Upper Denkyira West District	Central	District	63.6	221
Sene West District	Bono East	District	63.4	222
Binduri District	Upper East	District	63.2	223
Bosome Freho District	Ashanti	District	63.0	224
Jaman South Municipal	Bono	Municipal	63.0	225
Bosomtwe District	Ashanti	District	62.3	226
Bole District	Savannah	District	62.3	227
Wassa Amenfi East Municipal	Western	Municipal	62.2	228
Krachi Nchumuru District	Oti	District	62.1	229
Mpohor District	Western	District	61.7	230
Gushiegu Municipal	Northern	Municipal	61.6	231
Kpandai District	Northern	District	61.4	232
Nkwanta North District	Oti	District	60.6	233
Nanumba North Municipal	Northern	Municipal	60.5	234
Atiwa East District	Eastern	District	60.4	235
Atebubu-Amantin Municipal	Bono East	Municipal	60.0	236
Akatsi North District	Volta	District	59.6	237
Bunkpurugu-Nakpanduri District	North East	District	58.2	238
Adansi South District	Ashanti	District	57.7	239

Name	Region	Description	Score	Ranking
Zabzugu District	Northern	District	57.6	240
Nabdam District	Upper East	District	55.6	241
Akrofuom District	Ashanti	District	54.2	242
Kintampo South District	Bono East	District	53.0	243
Mampong Municipal	Ashanti	Municipal	52.0	244
Yunyoo-Nansuan District	North East	District	51.0	245
Amenfi Central District	Western	District	48.8	246
Ga South Municipal	Greater Accra	Municipal	47.7	247
Tain District	Bono	District	46.9	248
Dormaa West District	Bono	District	45.5	249
Atwima Nwabiagya North District	Ashanti	District	45.4	250
Mamprugu-Moagduri District	North East	District	41.0	251
Pru East District	Bono East	District	39.8	252
Kumbungu District	Northern	District	39.3	253
Mion District	Northern	District	37.7	254
Sene East District	Bono East	District	32.2	255
Wa East District	Upper West	District	31.1	256
Daffiama-Bussie-Issa District	Upper West	District	28.9	257
Karaga District	Northern	District	25.3	258
Sekyere Afram Plains District	Ashanti	District	22.5	259
Chereponi District	North East	District	21.3	260

Table A5: Information and Communication Technology (ICT)

Name	Region	Description	Score	Ranking
Ablekuma North Municipal	Greater Accra	Municipal	94.7	1
Ayawaso Central Municipal	Greater Accra	Municipal	92.4	2
Ayawaso West Municipal	Greater Accra	Municipal	88.8	3
Weija-Gbawe Municipal	Greater Accra	Municipal	85.9	4
Ga Central Municipal	Greater Accra	Municipal	84.1	5
Adentan Municipal	Greater Accra	Municipal	81.5	6
Ga East Municipal	Greater Accra	Municipal	81.3	7
Ga North Municipal	Greater Accra	Municipal	81.2	8
Suame Municipal	Ashanti	Municipal	78.9	9
Tema Metropolitan	Greater Accra	Metropolitan	78.0	10
Ada East District	Greater Accra	District	77.6	11
Ablekuma West Municipal	Greater Accra	Municipal	76.9	12
Asokwa Municipal	Ashanti	Municipal	76.0	13
Tema West Municipal	Greater Accra	Municipal	75.5	14
Okaikwei North Municipal	Greater Accra	Municipal	74.3	15
Ledzekuku Municipal	Greater Accra	Municipal	73.4	16
Oforikrom Municipal	Ashanti	Municipal	71.7	17
Gomoa East District	Central	District	70.4	18
Krowor Municipal	Greater Accra	Municipal	70.3	19
Effia/Kwesimintsim Municipal	Western	Municipal	70.1	20
Old Tafo Municipal	Ashanti	Municipal	69.7	21
Accra Metropolitan	Greater Accra	Metropolitan	69.5	22
Birim North District	Eastern	District	69.0	23
Ablekuma Central Municipal	Greater Accra	Municipal	67.0	24
Ashaiman Municipal	Greater Accra	Municipal	66.8	25
Kwadaso Municipal	Ashanti	Municipal	66.1	26
Awutu Senya East Municipal	Central	Municipal	65.8	27
Kumasi Metropolitan	Ashanti	Metropolitan	65.0	28
Offinso South Municipal	Ashanti	Municipal	64.3	29
New Juaben North Municipal District	Eastern	Municipal	60.7	30
Gomoa Central Municipal	Central	Municipal	60.0	31
La Dade-Kotopon Municipal	Greater Accra	Municipal	57.6	32
Korle-Klottey Municipal	Greater Accra	Municipal	57.6	33
Ningo-Prampram District	Greater Accra	District	56.6	34
Bosome Freho District	Ashanti	District	56.2	35
Kpone-Katamanso Municipal	Greater Accra	Municipal	56.0	36
La Nkwantanang-Madina Municipal	Greater Accra	Municipal	56.0	37
Ayawaso East District	Greater Accra	District	54.4	38
Shai-Osudoku District	Greater Accra	District	53.6	39

Name	Region	Description	Score	Ranking
Ayawaso North Municipal	Greater Accra	Municipal	52.7	40
Adansi Asokwa District	Ashanti	District	52.3	41
New Juaben South Municipal	Eastern	Municipal	51.8	42
Abuakwa North Municipal	Eastern	Municipal	51.1	43
Awutu Senya District	Central	District	50.9	44
Assin Fosu Municipal	Central	Municipal	50.8	45
Tarkwa-Nsuaem Municipal	Western	Municipal	50.5	46
Ga West Municipal	Greater Accra	Municipal	50.4	47
Gomoa West District	Central	District	49.3	48
Akuapim North Municipal District	Eastern	Municipal	49.1	49
Ho Municipal	Volta	Municipal	48.2	50
Effutu Municipal	Central	Municipal	48.1	51
Shama District	Western	District	46.5	52
Bibiani-Ahwiaso-Bekwai Municipal	Western North	Municipal	46.3	53
Asutifi North District	Ahafo	District	45.7	54
Atwima Kwanwoma District	Ashanti	District	45.4	55
Ejisu Municipal	Ashanti	Municipal	45.1	56
Sunyani Municipal	Bono	Municipal	44.7	57
Keta Municipal	Volta	Municipal	44.5	58
Asuogyaman District	Eastern	District	44.5	59
Atwima Nwabiagya Municipal	Ashanti	Municipal	43.8	60
Adansi North District	Ashanti	District	43.8	61
Kpando Municipal	Volta	Municipal	43.7	62
Ga South Municipal	Greater Accra	Municipal	43.2	63
Komenda/Edina/Eguafo/ Abirem Municipal	Central	Municipal	43.1	64
Obuasi Municipal	Ashanti	Municipal	42.7	65
Afigya-Kwabre North District	Ashanti	District	42.6	66
Lower Manya Krobo District	Eastern	District	42.0	67
Cape Coast Metropolitan	Central	Metropolitan	41.9	68
Kwahu West Municipal	Eastern	Municipal	41.8	69
Sekondi-Takoradi Metropolitan	Western	Metropolitan	41.0	70
Kwabre East Municipal	Ashanti	Municipal	40.9	71
Obuasi East District	Ashanti	District	40.2	72
Nkoranza North District	Bono East	District	39.6	73
Sissala West District	Upper West	District	38.9	74
Nsawam Adoagyiri Municipal	Eastern	Municipal	38.6	75
Ketu South Municipal	Volta	Municipal	38.5	76
Asokore Mampong Municipal	Ashanti	Municipal	38.4	77
Akyemansa District	Eastern	District	37.8	78
Tano South Municipal	Ahafo	Municipal	37.5	79

Name	Region	Description	Score	Ranking
Amansie West District	Ashanti	District	37.1	80
Birim South District	Eastern	District	37.0	81
Kwahu East District	Eastern	District	36.9	82
Adansi South District	Ashanti	District	36.6	83
Nkoranza South Municipal	Bono East	Municipal	36.6	84
Afigya Kwabre South District	Ashanti	District	36.5	85
North Dayi District	Volta	District	36.4	86
Ho West District	Volta	District	36.2	87
Abura/Asebu/Kwamankese District	Central	District	36.1	88
Mfantsiman Municipal	Central	Municipal	35.8	89
Bolgatanga East District	Upper East	District	35.6	90
Afadzato South District	Volta	District	35.5	91
South Tongu District	Volta	District	35.4	92
Sekyere Central District	Ashanti	District	35.3	93
Okere District	Eastern	District	35.1	94
Bekwai Asante Municipal	Ashanti	Municipal	35.0	95
Assin South District	Central	District	34.9	96
Agona West Municipal	Central	Municipal	34.8	97
Anloga District	Volta	District	34.8	98
Ada West District	Greater Accra	District	34.7	99
Prestea-Huni Valley Municipal	Western	Municipal	34.6	100
Hohoe Municipal	Volta	Municipal	34.6	101
Sekyere South District	Ashanti	District	34.6	102
Suhum Municipal	Eastern	Municipal	34.5	103
Jomoro Municipal	Western	Municipal	34.5	104
Berekum East Municipal	Bono	Municipal	34.2	105
Assin North Municipal	Central	Municipal	34.0	106
Asante Akim Central Municipal	Ashanti	Municipal	33.1	107
Denkyembour District	Eastern	District	32.8	108
Amansie South District	Ashanti	District	32.3	109
Bolgatanga Municipal	Upper East	Municipal	31.8	110
Bosomtwe District	Ashanti	District	31.3	111
Asante Akim North District	Ashanti	District	31.1	112
North Tongu District	Volta	District	31.0	113
Sissala East Municipal	Upper West	Municipal	31.0	114
Wenchi Municipal	Bono	Municipal	30.9	115
West Akim Municipal	Eastern	Municipal	30.4	116
Kwahu South District	Eastern	District	30.0	117
Asikuma/Odoben/Brakwa District	Central	District	30.0	118
Bia West District	Western North	District	29.9	119

Name	Region	Description	Score	Ranking
Ahafo Ano South East District	Ashanti	District	29.9	120
Ahanta West Municipal	Western	Municipal	29.6	121
Asante Akim South Municipal	Ashanti	Municipal	29.6	122
Wassa East District	Western	District	29.1	123
Atiwa West District	Eastern	District	29.0	124
Berekum West District	Bono	District	28.8	125
Adaklu District	Volta	District	28.7	126
Wassa Amenfi West Municipal	Western	Municipal	28.2	127
Jasikan District	Oti	District	28.1	128
Bawku West District	Upper East	District	27.5	129
Suaman District	Western North	District	27.4	130
Upper Dekyira East Municipal	Central	Municipal	27.0	131
Kwaebibirem Municipal	Eastern	Municipal	27.0	132
Akatsi South District	Volta	District	26.9	133
Yilo Krobo Municipal	Eastern	Municipal	26.5	134
Sagnerigu Municipal	Northern	Municipal	26.2	135
Agortime Ziope District	Volta	District	26.1	136
South Dayi District	Volta	District	26.0	137
Ejura Sekyedumase District	Ashanti	District	25.4	138
Sekyere East District	Ashanti	District	24.8	139
Sekyere Kumawu District	Ashanti	District	24.4	140
Mampong Municipal	Ashanti	Municipal	24.4	141
Juaben Municipal	Ashanti	Municipal	24.3	142
Fanteakwa South District	Eastern	District	23.9	143
Birim Central Municipal	Eastern	Municipal	23.6	144
Techiman South Municipal	Bono East	Municipal	23.6	145
Mpohor District	Western	District	22.9	146
Abuakwa South Municipal	Eastern	Municipal	22.9	147
Dormaa Central Municipal	Bono	Municipal	22.9	148
Atiwa East District	Eastern	District	22.5	149
Sefwi Akontombra District	Western North	District	22.3	150
Akrofuom District	Ashanti	District	22.2	151
Kassena Nankana Municipal	Upper East	Municipal	22.1	152
Asene-Manso-Akroso District	Eastern	District	22.1	153
Kwahu Afram Plains North District	Eastern	District	22.0	154
Achiase District	Eastern	District	22.0	155
Asunafo North Municipal	Ahafo	Municipal	21.9	156
Atwima Nwabiagya North District	Ashanti	District	21.9	157
Dormaa East District	Bono	District	21.8	158
Jaman North District	Bono	District	21.7	159

Name	Region	Description	Score	Ranking
Bawku Municipal	Upper East	Municipal	21.6	160
Akuapim South Municipal	Eastern	Municipal	21.4	161
Techiman North District	Bono East	District	21.0	162
Sunyani West Municipal	Bono	Municipal	21.0	163
Ajumako/Enyan/Essiam District	Central	District	21.0	164
Ayensuano District	Eastern	District	20.9	165
Builsa South District	Upper East	District	20.9	166
Tempane District	Upper East	District	20.8	167
Sefwi-Wiawso Municipal	Western North	Municipal	20.6	168
Savelugu Municipal	Northern	Municipal	20.5	169
Kadjebi District	Oti	District	19.7	170
Tano North Municipal	Ahafo	Municipal	19.6	171
Agona East District	Central	District	19.4	172
Ekumfi District	Central	District	19.2	173
Asunafo South District	Ahafo	District	19.2	174
Ahafo Ano South-West District	Ashanti	District	18.8	175
Ellembele District	Western	District	18.4	176
Garu District	Upper East	District	18.2	177
Amansie Central District	Ashanti	District	18.1	178
Atwima Mponua District	Ashanti	District	18.1	179
Offinso North District	Ashanti	District	18.0	180
Tamale Metropolitan	Northern	Metropolitan	17.8	181
Asutifi South District	Ahafo	District	17.8	182
Upper Manya Krobo District	Eastern	District	17.4	183
Ketu North Municipal	Volta	Municipal	17.3	184
Fanteakwa North District	Eastern	District	17.1	185
Ahafo Ano North Municipal	Ashanti	Municipal	17.1	186
Twifo Heman Lower Denkyira District	Central	District	16.9	187
Atebubu-Amantin Municipal	Bono East	Municipal	16.0	188
Lambussie District	Upper West	District	15.9	189
Builsa North District	Upper East	District	15.9	190
Bia East District	Western North	District	15.2	191
Twifo Ati-Morkwa District	Central	District	15.1	192
Tolon District	Northern	District	14.9	193
Binduri District	Upper East	District	14.9	194
Nzema East Municipal	Western	Municipal	14.5	195
Upper West Akim District	Eastern	District	14.4	196
East Gonja Municipal	Savannah	Municipal	14.3	197
Saboba District	Northern	District	14.2	198
Upper Denkyira West District	Central	District	14.0	199

Name	Region	Description	Score	Ranking
Bongo District	Upper East	District	13.8	200
Tain District	Bono	District	13.7	201
Juaboso District	Western North	District	12.8	202
Biakoye Nkonya District	Oti	District	12.8	203
Kumbungu District	Northern	District	12.8	204
Jaman South Municipal	Bono	Municipal	12.7	205
Sene West District	Bono East	District	12.4	206
Wassa Amenfi East Municipal	Western	Municipal	12.0	207
Wa Municipal	Upper West	Municipal	11.8	208
Akatsi North District	Volta	District	11.7	209
Jirapa Municipal	Upper West	Municipal	11.7	210
Kintampo North Municipal	Bono East	Municipal	11.6	211
Bodi District	Western North	District	11.3	212
Central Tongu District	Volta	District	11.3	213
Nabdam District	Upper East	District	10.6	214
Dormaa West District	Bono	District	10.6	215
Aowin Municipal	Western North	Municipal	10.6	216
Kassena Nankana West District	Upper East	District	10.3	217
Kwahu Afram Plains South District	Eastern	District	10.3	218
Nandom Municipal	Upper West	Municipal	10.2	219
Sekyere Afram Plains District	Ashanti	District	10.0	220
Amenfi Central District	Western	District	9.6	221
Krachi East Municipal	Oti	Municipal	9.5	222
Banda District	Bono	District	9.2	223
Pru West District	Bono East	District	9.1	224
Nanton District	Northern	District	9.0	225
Yendi Municipal	Northern	Municipal	8.9	226
Talensi District	Upper East	District	8.6	227
Kintampo South District	Bono East	District	8.0	228
Tatale-Sanguli District	Northern	District	7.8	229
Lawra Municipal	Upper West	Municipal	7.7	230
Kpandai District	Northern	District	7.4	231
Sawla-Tuna-Kalba District	Savannah	District	7.3	232
Nkwanta South Municipal	Oti	Municipal	7.0	233
Karaga District	Northern	District	6.9	234
Pusiga District	Upper East	District	6.9	235
Nanumba North Municipal	Northern	Municipal	6.9	236
Bunkpurugu-Nakpanduri District	North East	District	6.8	237
Pru East District	Bono East	District	6.4	238
Bole District	Savannah	District	6.3	239

Name	Region	Description	Score	Ranking
Krachi West District	Oti	District	6.0	240
Zabzugu District	Northern	District	5.4	241
West Gonja Municipal	Savannah	Municipal	5.4	242
Central Gonja District	Savannah	District	5.2	243
Nkwanta North District	Oti	District	5.1	244
Mamprugu-Moagduri District	North East	District	4.9	245
West Mamprusi Municipal	North East	Municipal	4.5	246
Wa East District	Upper West	District	4.5	246
Daffiama-Bussie-Issa District	Upper West	District	3.4	248
East Mamprusi Municipal	North East	Municipal	3.1	249
Krachi Nchumuru District	Oti	District	2.9	250
Chereponi District	North East	District	2.8	251
Nadowli-Kaleo District	Upper West	District	2.7	252
Nanumba South District	Northern	District	2.6	253
Gushiegu Municipal	Northern	Municipal	2.1	254
Wa West District	Upper West	District	1.8	255
Sene East District	Bono East	District	1.6	256
North Gonja District	Savannah	District	0.5	257
Yunyoo-Nansuan District	North East	District	0.4	258
North-East Gonja District	Savannah	District	0.3	259
Mion District	Northern	District	0.0	260

Table A6: Governance

Name	Region	Description	Score	Ranking
Mampong Municipal	Ashanti	Municipal	100.0	1
Saboba District	Northern	District	100.0	1
Ayawaso West Municipal	Greater Accra	Municipal	100.0	1
Ablekuma Central Municipal	Greater Accra	Municipal	99.0	4
Afigya-Kwabre North District	Ashanti	District	98.9	5
Bodi District	Western North	District	98.8	6
Birim North District	Eastern	District	98.5	7
Atwima Nwabiagya North District	Ashanti	District	98.4	8
Atiwa West District	Eastern	District	98.3	9
Wassa Amenfi West Municipal	Western	Municipal	98.2	10
Kpandai District	Northern	District	98.0	11
Ningo-Prampram District	Greater Accra	District	98.0	11
Gomoa Central Municipal	Central	Municipal	98.0	11
Gomoa East District	Central	District	98.0	11
Asante Akim South Municipal	Ashanti	Municipal	97.8	15
Ablekuma North Municipal	Greater Accra	Municipal	97.6	16
Pru East District	Bono East	District	97.3	17
Asante Akim Central Municipal	Ashanti	Municipal	97.0	18
Ho Municipal	Volta	Municipal	97.0	18
Suame Municipal	Ashanti	Municipal	97.0	18
Sunyani West Municipal	Bono	Municipal	97.0	18
Amansie Central District	Ashanti	District	97.0	18
Talensi District	Upper East	District	97.0	18
La Nkwantanang-Madina Municipal	Greater Accra	Municipal	96.5	24
Okaikwei North Municipal	Greater Accra	Municipal	96.3	25
Jaman North District	Bono	District	96.2	26
Adentan Municipal	Greater Accra	Municipal	96.1	27
Offinso South Municipal	Ashanti	Municipal	96.0	28
Sagnerigu Municipal	Northern	Municipal	96.0	28
Ahafo Ano North Municipal	Ashanti	Municipal	96.0	28
Kumbungu District	Northern	District	96.0	28
La Dade-Kotopon Municipal	Greater Accra	Municipal	96.0	28
Agortime Ziope District	Volta	District	96.0	28
Ellembele District	Western	District	95.9	34
Amansie South District	Ashanti	District	95.8	35
Ga North Municipal	Greater Accra	Municipal	95.7	36
Sunyani Municipal	Bono	Municipal	95.6	37
Bawku West District	Upper East	District	95.3	38
Builsa North District	Upper East	District	95.0	39

Name	Region	Description	Score	Ranking
Central Gonja District	Savannah	District	95.0	40
Nkoranza South Municipal	Bono East	Municipal	95.0	40
Ga Central Municipal	Greater Accra	Municipal	95.0	40
Tain District	Bono	District	95.0	40
Wa Municipal	Upper West	Municipal	95.0	40
Tema Metropolitan	Greater Accra	Metropolitan	95.0	40
Biakoye Nkonya District	Oti	District	95.0	40
Ledzekuku Municipal	Greater Accra	Municipal	94.8	47
Wenchi Municipal	Bono	Municipal	94.8	47
Berekum West District	Bono	District	94.7	49
Adansi Asokwa District	Ashanti	District	94.4	50
Bolgatanga Municipal	Upper East	Municipal	94.2	51
Kumasi Metropolitan	Ashanti	Metropolitan	94.0	52
Asokwa Municipal	Ashanti	Municipal	94.0	52
Kpando Municipal	Volta	Municipal	94.0	52
Ahafo Ano South-West District	Ashanti	District	93.8	55
Weija-Gbawe Municipal	Greater Accra	Municipal	93.7	56
Yendi Municipal	Northern	Municipal	93.6	57
Adansi South District	Ashanti	District	93.5	58
Atebubu-Amantin Municipal	Bono East	Municipal	93.3	59
Bosome Freho District	Ashanti	District	93.1	60
New Juaben North Municipal District	Eastern	Municipal	93.0	61
Ga West Municipal	Greater Accra	Municipal	93.0	61
Akrofuom District	Ashanti	District	93.0	61
Ayawaso North Municipal	Greater Accra	Municipal	93.0	61
Techiman North District	Bono East	District	92.6	65
Ho West District	Volta	District	92.5	66
Okere District	Eastern	District	92.4	67
Hohoe Municipal	Volta	Municipal	92.3	68
North Gonja District	Savannah	District	92.1	69
Ablekuma West Municipal	Greater Accra	Municipal	92.0	70
South Tongu District	Volta	District	92.0	70
Abura/Asebu/Kwamankese District	Central	District	91.9	72
Mfantsiman Municipal	Central	Municipal	91.9	72
Ada West District	Greater Accra	District	91.6	74
Garu District	Upper East	District	91.4	75
Jaman South Municipal	Bono	Municipal	91.4	75
Ga East Municipal	Greater Accra	Municipal	91.4	75
Banda District	Bono	District	91.3	78
Korle-Klottey Municipal	Greater Accra	Municipal	91.3	79

Name	Region	Description	Score	Ranking
Kassena Nankana Municipal	Upper East	Municipal	91.2	80
Upper Denkyira West District	Central	District	91.1	81
Aowin Municipal	Western North	Municipal	91.0	82
Atwima Nwabiagya Municipal	Ashanti	Municipal	91.0	82
Shai-Osudoku District	Greater Accra	District	91.0	82
Karaga District	Northern	District	91.0	82
Atwima Kwanwoma District	Ashanti	District	91.0	82
Dormaa East District	Bono	District	91.0	82
Sissala West District	Upper West	District	91.0	82
Ayawaso East District	Greater Accra	District	91.0	82
West Mamprusi Municipal	North East	Municipal	91.0	82
Sefwi Akontombra District	Western North	District	91.0	82
Gomoa West District	Central	District	91.0	82
Binduri District	Upper East	District	91.0	82
Nsawam Adoagyiri Municipal	Eastern	Municipal	90.9	94
Kwahu West Municipal	Eastern	Municipal	90.8	95
Sawla-Tuna-Kalba District	Savannah	District	90.7	96
Assin Fosu Municipal	Central	Municipal	90.2	97
Nzema East Municipal	Western	Municipal	90.1	98
Akyemansa District	Eastern	District	90.1	98
Suhum Municipal	Eastern	Municipal	90.0	100
Central Tongu District	Volta	District	90.0	100
Bibiani-Ahwiaso-Bekwai Municipal	Western North	Municipal	90.0	100
Asante Akim North District	Ashanti	District	90.0	100
Asutifi South District	Ahafo	District	90.0	100
Afigya Kwabre South District	Ashanti	District	90.0	100
Kintampo North Municipal	Bono East	Municipal	90.0	100
Kpone-Katamanso Municipal	Greater Accra	Municipal	90.0	100
Ga South Municipal	Greater Accra	Municipal	90.0	100
Accra Metropolitan	Greater Accra	Metropolitan	90.0	100
Ejura Sekyedumase District	Ashanti	District	90.0	100
Bunkpurugu-Nakpanduri District	North East	District	90.0	100
North Tongu District	Volta	District	90.0	100
Ada East District	Greater Accra	District	90.0	100
Daffiama-Bussie-Issa District	Upper West	District	89.9	114
Agona East District	Central	District	89.9	114
Sene West District	Bono East	District	89.8	116
Ayawaso Central Municipal	Greater Accra	Municipal	89.7	117
Adansi North District	Ashanti	District	89.6	118
Bongo District	Upper East	District	89.5	119

Name	Region	Description	Score	Ranking
Chereponi District	North East	District	89.4	120
Ketu North Municipal	Volta	Municipal	89.0	121
Bosomtwe District	Ashanti	District	89.0	121
Upper West Akim District	Eastern	District	89.0	121
Nandom Municipal	Upper West	Municipal	89.0	121
Kwahu South District	Eastern	District	89.0	121
Nanumba South District	Northern	District	89.0	121
Sekyere Afram Plains District	Ashanti	District	88.7	127
Fanteakwa North District	Eastern	District	88.5	128
Asikuma/Odoben/Brakwa District	Central	District	88.3	129
Amansie West District	Ashanti	District	88.0	130
Bolgatanga East District	Upper East	District	87.9	131
Ahanta West Municipal	Western	Municipal	87.9	131
Adaklu District	Volta	District	87.9	131
Asokore Mampong Municipal	Ashanti	Municipal	87.8	134
Effutu Municipal	Central	Municipal	87.7	135
Wa East District	Upper West	District	87.5	136
Gushiegu Municipal	Northern	Municipal	87.2	137
Kwahu East District	Eastern	District	87.2	138
Mion District	Northern	District	87.0	139
Abuakwa North Municipal	Eastern	Municipal	86.8	140
Ahafo Ano South East District	Ashanti	District	86.4	141
Twifo Heman Lower Denkyira District	Central	District	86.4	141
Twifo Ati-Morkwa District	Central	District	86.2	143
Upper Manya Krobo District	Eastern	District	86.0	144
Offinso North District	Ashanti	District	86.0	144
Juaboso District	Western North	District	86.0	144
Krachi East Municipal	Oti	Municipal	86.0	144
Sene East District	Bono East	District	86.0	144
Amenfi Central District	Western	District	85.7	149
Obuasi Municipal	Ashanti	Municipal	85.6	150
Nkwanta South Municipal	Oti	Municipal	85.6	150
Tamale Metropolitan	Northern	Metropolitan	85.5	152
Bole District	Savannah	District	85.0	153
Kwahu Afram Plains South District	Eastern	District	85.0	153
Fanteakwa South District	Eastern	District	85.0	153
West Akim Municipal	Eastern	Municipal	85.0	153
Nanumba North Municipal	Northern	Municipal	85.0	153
Kwabre East Municipal	Ashanti	Municipal	85.0	153
Ekumfi District	Central	District	85.0	153

Name	Region	Description	Score	Ranking
Effia/Kwesimintsim Municipal	Western	Municipal	84.8	160
Tolon District	Northern	District	84.7	161
Achiase District	Eastern	District	84.3	162
Asene-Manso-Akroso District	Eastern	District	84.0	163
Komenda/Edina/Eguafo/ Abirem Municipal	Central	Municipal	84.0	164
Awutu Senya District	Central	District	84.0	164
Tano North Municipal	Ahafo	Municipal	84.0	164
Nabdam District	Upper East	District	84.0	164
Cape Coast Metropolitan	Central	Metropolitan	84.0	164
Prestea-Huni Valley Municipal	Western	Municipal	84.0	164
Sekyere Central District	Ashanti	District	84.0	164
Bawku Municipal	Upper East	Municipal	83.9	171
Wa West District	Upper West	District	83.6	172
West Gonja Municipal	Savannah	Municipal	83.5	173
Nkwanta North District	Oti	District	83.5	174
Upper Dekyira East Municipal	Central	Municipal	83.2	175
Berekum East Municipal	Bono	Municipal	83.2	176
Akatsi North District	Volta	District	82.8	177
Shama District	Western	District	82.7	178
Afadzato South District	Volta	District	82.6	179
Asuogyaman District	Eastern	District	82.6	179
Tarkwa-Nsuaem Municipal	Western	Municipal	82.6	179
Obuasi East District	Ashanti	District	82.4	182
Ashaiman Municipal	Greater Accra	Municipal	82.1	183
Asunafo North Municipal	Ahafo	Municipal	82.0	184
Pru West District	Bono East	District	82.0	184
Sekyere East District	Ashanti	District	82.0	184
Kassena Nankana West District	Upper East	District	82.0	184
Sissala East Municipal	Upper West	Municipal	82.0	184
Oforikrom Municipal	Ashanti	Municipal	82.0	184
Bekwai Asante Municipal	Ashanti	Municipal	82.0	184
Pusiga District	Upper East	District	81.7	191
Atiwa East District	Eastern	District	81.5	192
Akuapim North Municipal District	Eastern	Municipal	81.5	193
Tempane District	Upper East	District	81.1	194
East Mamprusi Municipal	North East	Municipal	81.1	195
Birim Central Municipal	Eastern	Municipal	81.0	196
Wassa East District	Western	District	81.0	196
Kwaebibirem Municipal	Eastern	Municipal	81.0	196
Lambussie District	Upper West	District	81.0	196

Name	Region	Description	Score	Ranking
Dormaa Central Municipal	Bono	Municipal	81.0	196
Jomoro Municipal	Western	Municipal	81.0	196
Agona West Municipal	Central	Municipal	80.8	202
Awutu Senya East Municipal	Central	Municipal	80.7	203
Old Tafo Municipal	Ashanti	Municipal	80.6	204
Kintampo South District	Bono East	District	80.4	205
Zabzugu District	Northern	District	80.0	206
Builsa South District	Upper East	District	80.0	206
Keta Municipal	Volta	Municipal	80.0	206
Krowor Municipal	Greater Accra	Municipal	80.0	206
Sefwi-Wiawso Municipal	Western North	Municipal	80.0	206
Tema West Municipal	Greater Accra	Municipal	80.0	206
Ketu South Municipal	Volta	Municipal	80.0	206
Anloga District	Volta	District	79.6	213
Assin South District	Central	District	79.5	214
Suaman District	Western North	District	79.2	215
Nadowli-Kaleo District	Upper West	District	79.1	216
Techiman South Municipal	Bono East	Municipal	79.0	217
Wassa Amenfi East Municipal	Western	Municipal	79.0	217
Kwadaso Municipal	Ashanti	Municipal	78.1	219
Sekyere South District	Ashanti	District	78.0	220
Assin North Municipal	Central	Municipal	77.5	221
Ajumako/Enyan/Essiam District	Central	District	77.1	222
Lawra Municipal	Upper West	Municipal	77.0	223
Sekyere Kumawu District	Ashanti	District	76.8	224
Dormaa West District	Bono	District	76.7	225
Akuapim South Municipal	Eastern	Municipal	76.6	226
Yilo Krobo Municipal	Eastern	Municipal	76.0	227
Asunafo South District	Ahafo	District	75.0	228
Yunyoo-Nansuan District	North East	District	75.0	228
South Dayi District	Volta	District	75.0	228
Nanton District	Northern	District	75.0	228
Krachi West District	Oti	District	75.0	228
North-East Gonja District	Savannah	District	75.0	228
Ejisu Municipal	Ashanti	Municipal	74.3	234
Bia East District	Western North	District	74.0	235
Akatsi South District	Volta	District	74.0	235
Jasikan District	Oti	District	74.0	235
Sekondi-Takoradi Metropolitan	Western	Metropolitan	73.6	238
Asutifi North District	Ahafo	District	73.5	239

Name	Region	Description	Score	Ranking
Krachi Nchumuru District	Oti	District	73.0	240
Mpohor District	Western	District	72.6	241
Jirapa Municipal	Upper West	Municipal	72.4	242
Denkyembour District	Eastern	District	71.8	243
Bia West District	Western North	District	71.8	243
Mamprugu-Moagduri District	North East	District	71.6	245
Nkoranza North District	Bono East	District	71.4	246
Tano South Municipal	Ahafo	Municipal	70.4	247
Birim South District	Eastern	District	70.0	248
Tatale-Sanguli District	Northern	District	70.0	248
Abuakwa South Municipal	Eastern	Municipal	69.0	250
Ayensuano District	Eastern	District	66.7	251
East Gonja Municipal	Savannah	Municipal	65.0	252
New Juaben South Municipal	Eastern	Municipal	61.7	253
Juaben Municipal	Ashanti	Municipal	60.8	254
North Dayi District	Volta	District	57.0	255
Kadjebi District	Oti	District	57.0	255
Kwahu Afram Plains North District	Eastern	District	56.4	257
Lower Manya Krobo District	Eastern	District	51.0	258
Atwima Mponua District	Ashanti	District	50.0	259
Savelugu Municipal	Northern	Municipal	0.0	260

## ANNEX II: DISTRICT DLT TOTAL SCORES AND RANKING BY REGION

Table A7: District DLT Total Scores and Ranking

Name	Region	Description	Score	Ranking
Ahafo				
Asutifi North District	Ahafo	District	52.5	1
Asunafo North Municipal	Ahafo	Municipal	49.9	2
Asutifi South District	Ahafo	District	48.4	3
Tano North Municipal	Ahafo	Municipal	48.2	4
Tano South Municipal	Ahafo	Municipal	46.5	5
Asunafo South District	Ahafo	District	45.6	6
Ashanti				
Atwima Nwabiagya Municipal	Ashanti	Municipal	67.1	1
Offinso South Municipal	Ashanti	Municipal	63.3	2
Atwima Kwanwoma District	Ashanti	District	63.1	3
Kwabre East Municipal	Ashanti	Municipal	62.4	4
Afigya Kwabre South District	Ashanti	District	62.0	5
Ejisu Municipal	Ashanti	Municipal	60.8	6
Ejura Sekyedumase District	Ashanti	District	60.3	7
Afigya-Kwabre North District	Ashanti	District	59.1	8
Asokwa Municipal	Ashanti	Municipal	58.8	9
Kumasi Metropolitan	Ashanti	Metropolitan	58.1	10
Adansi Asokwa District	Ashanti	District	57.8	11
Asante Akim North District	Ashanti	District	56.9	12
Offinso North District	Ashanti	District	56.9	13
Atwima Nwabiagya North District	Ashanti	District	56.5	14
Asante Akim Central Municipal	Ashanti	Municipal	56.5	15
Amansie West District	Ashanti	District	56.5	16
Amansie South District	Ashanti	District	55.8	17
Old Tafo Municipal	Ashanti	Municipal	55.3	18
Adansi North District	Ashanti	District	55.3	19
Adansi South District	Ashanti	District	54.7	20
Suame Municipal	Ashanti	Municipal	54.6	21
Bosome Freho District	Ashanti	District	53.7	22
Bosomtwe District	Ashanti	District	53.5	23
Sekyere South District	Ashanti	District	53.5	24
Oforikrom Municipal	Ashanti	Municipal	53.3	25
Obuasi East District	Ashanti	District	52.8	26
Obuasi Municipal	Ashanti	Municipal	52.5	27
Kwadaso Municipal	Ashanti	Municipal	52.4	28
Asante Akim South Municipal	Ashanti	Municipal	52.0	29

Name	Region	Description	Score	Ranking
Bekwai Asante Municipal	Ashanti	Municipal	51.7	30
Ahafo Ano South-West District	Ashanti	District	50.5	31
Ahafo Ano South East District	Ashanti	District	50.3	32
Sekyere East District	Ashanti	District	49.7	33
Asokore Mampong Municipal	Ashanti	Municipal	49.5	34
Ahafo Ano North Municipal	Ashanti	Municipal	48.7	35
Mampong Municipal	Ashanti	Municipal	48.1	36
Sekyere Central District	Ashanti	District	47.8	37
Atwima Mponua District	Ashanti	District	46.4	38
Amansie Central District	Ashanti	District	46.4	39
Juaben Municipal	Ashanti	Municipal	44.4	40
Sekyere Kumawu District	Ashanti	District	43.2	41
Akrofuom District	Ashanti	District	40.3	42
Sekyere Afram Plains District	Ashanti	District	33.1	43
Bono				
Sunyani Municipal	Bono	Municipal	56.4	1
Wenchi Municipal	Bono	Municipal	54.8	2
Sunyani West Municipal	Bono	Municipal	54.7	3
Berekum East Municipal	Bono	Municipal	54.2	4
Jaman North District	Bono	District	53.3	5
Dormaa East District	Bono	District	51.9	6
Berekum West District	Bono	District	49.7	7
Dormaa Central Municipal	Bono	Municipal	49.2	8
Banda District	Bono	District	47.6	9
Jaman South Municipal	Bono	Municipal	47.2	10
Tain District	Bono	District	40.9	11
Dormaa West District	Bono	District	37.4	12
Bono East				
Nkoranza South Municipal	Bono East	Municipal	56.4	1
Techiman South Municipal	Bono East	Municipal	56.0	2
Kintampo North Municipal	Bono East	Municipal	51.7	3
Techiman North District	Bono East	District	51.4	4
Nkoranza North District	Bono East	District	48.0	5
Atebubu-Amantin Municipal	Bono East	Municipal	46.0	6
Pru West District	Bono East	District	45.7	7
Sene West District	Bono East	District	45.0	8
Pru East District	Bono East	District	42.5	9
Kintampo South District	Bono East	District	40.5	10
Sene East District	Bono East	District	32.1	11

Name	Region	Description	Score	Ranking
Central				
Awutu Senya East Municipal	Central	Municipal	71.7	1
Gomoa East District	Central	District	70.3	2
Awutu Senya District	Central	District	60.7	3
Assin Fosu Municipal	Central	Municipal	58.0	4
Agona West Municipal	Central	Municipal	57.9	5
Cape Coast Metropolitan	Central	Metropolitan	56.7	6
Effutu Municipal	Central	Municipal	56.7	7
Twifo Ati-Morkwa District	Central	District	56.5	8
Gomoa West District	Central	District	55.7	9
Gomoa Central Municipal	Central	Municipal	55.2	10
Abura/Asebu/Kwamankese District	Central	District	54.8	11
Komenda/Edina/Eguafo/Abirem Municipal	Central	Municipal	54.2	12
Upper Dekyira East Municipal	Central	Municipal	53.8	13
Mfantsiman Municipal	Central	Municipal	53.3	14
Agona East District	Central	District	53.1	15
Asikuma/Odoben/Brakwa District	Central	District	52.7	16
Assin South District	Central	District	52.6	17
Upper Denkyira West District	Central	District	49.1	18
Twifo Heman Lower Denkyira District	Central	District	48.5	19
Assin North Municipal	Central	Municipal	47.3	20
Ekumfi District	Central	District	47.2	21
Ajumako/Enyan/Essiam District	Central	District	44.9	22
Eastern				
Nsawam Adoagyiri Municipal	Eastern	Municipal	67.0	1
Birim North District	Eastern	District	62.0	2
Kwahu West Municipal	Eastern	Municipal	59.9	3
New Juaben North Municipal District	Eastern	Municipal	57.4	4
Akuapim North Municipal District	Eastern	Municipal	56.3	5
New Juaben South Municipal	Eastern	Municipal	53.5	6
Suhum Municipal	Eastern	Municipal	52.9	7
Okere District	Eastern	District	52.2	8
Asuogyaman District	Eastern	District	51.4	9
Abuakwa North Municipal	Eastern	Municipal	51.4	10
Kwahu South District	Eastern	District	50.9	11
Atiwa West District	Eastern	District	50.8	12
Kwaebibirem Municipal	Eastern	Municipal	50.4	13
Akyemansa District	Eastern	District	50.1	14
Yilo Krobo Municipal	Eastern	Municipal	49.3	15
Fanteakwa North District	Eastern	District	48.0	16

Name	Region	Description	Score	Ranking
Lower Manya Krobo District	Eastern	District	48.0	17
Kwahu East District	Eastern	District	47.7	18
Fanteakwa South District	Eastern	District	47.7	19
Upper Manya Krobo District	Eastern	District	47.0	20
Akuapim South Municipal	Eastern	Municipal	46.8	21
Denkyembour District	Eastern	District	46.4	22
Abuakwa South Municipal	Eastern	Municipal	46.3	23
Asene-Manso-Akroso District	Eastern	District	45.7	24
West Akim Municipal	Eastern	Municipal	45.5	25
Atiwa East District	Eastern	District	45.3	26
Birim South District	Eastern	District	43.9	27
Birim Central Municipal	Eastern	Municipal	43.8	28
Upper West Akim District	Eastern	District	43.7	29
Achiase District	Eastern	District	42.8	30
Ayensuano District	Eastern	District	42.7	31
Kwahu Afram Plains South District	Eastern	District	38.2	32
Kwahu Afram Plains North District	Eastern	District	37.7	33
Greater Accra				
Adentan Municipal	Greater Accra	Municipal	78.6	1
Ga West Municipal	Greater Accra	Municipal	75.6	2
Ayawaso West Municipal	Greater Accra	Municipal	72.1	3
Kpone-Katamanso Municipal	Greater Accra	Municipal	71.1	4
Ga Central Municipal	Greater Accra	Municipal	69.0	5
La Nkwantanang-Madina Municipal	Greater Accra	Municipal	68.3	6
Shai-Osudoku District	Greater Accra	District	67.2	7
Ga North Municipal	Greater Accra	Municipal	67.2	8
Tema Metropolitan	Greater Accra	Metropolitan	66.6	9
Ledzekuku Municipal	Greater Accra	Municipal	64.9	10
Ablekuma West Municipal	Greater Accra	Municipal	64.7	11
Weija-Gbawe Municipal	Greater Accra	Municipal	64.2	12
Ningo-Prampram District	Greater Accra	District	63.9	13
Ga East Municipal	Greater Accra	Municipal	63.2	14
Ablekuma North Municipal	Greater Accra	Municipal	62.7	15
Ada East District	Greater Accra	District	61.7	16
Ashaiman Municipal	Greater Accra	Municipal	60.5	17
Tema West Municipal	Greater Accra	Municipal	60.4	18
Korle-Klottey Municipal	Greater Accra	Municipal	60.2	19
La Dade-Kotopon Municipal	Greater Accra	Municipal	58.7	20
Ayawaso Central Municipal	Greater Accra	Municipal	57.4	21
Okaikwei North Municipal	Greater Accra	Municipal	56.5	22

Name	Region	Description	Score	Ranking
Krowor Municipal	Greater Accra	Municipal	55.1	23
Accra Metropolitan	Greater Accra	Metropolitan	55.0	24
Ayawaso East District	Greater Accra	District	54.0	25
Ablekuma Central Municipal	Greater Accra	Municipal	53.9	26
Ayawaso North Municipal	Greater Accra	Municipal	52.3	27
Ada West District	Greater Accra	District	50.1	28
Ga South Municipal	Greater Accra	Municipal	43.5	29
North East				
West Mamprusi Municipal	North East	Municipal	48.5	1
East Mamprusi Municipal	North East	Municipal	45.8	2
Bunkpurugu-Nakpanduri District	North East	District	44.3	3
Chereponi District	North East	District	36.3	4
Mamprugu-Moagduri District	North East	District	36.1	5
Yunyoo-Nansuan District	North East	District	33.6	6
Northern				
Tamale Metropolitan	Northern	Metropolitan	60.2	1
Kumbungu District	Northern	District	58.0	2
Sagnerigu Municipal	Northern	Municipal	56.9	3
Yendi Municipal	Northern	Municipal	55.5	4
Tolon District	Northern	District	51.0	5
Saboba District	Northern	District	50.6	6
Kpandai District	Northern	District	46.6	7
Nanumba South District	Northern	District	44.9	8
Nanton District	Northern	District	44.8	9
Tatale-Sanguli District	Northern	District	43.6	10
Nanumba North Municipal	Northern	Municipal	43.3	11
Gushiegu Municipal	Northern	Municipal	42.6	12
Zabzugu District	Northern	District	42.4	13
Karaga District	Northern	District	38.8	14
Mion District	Northern	District	36.1	15
Savelugu Municipal	Northern	Municipal	33.8	16
Oti				
Biakoye Nkonya District	Oti	District	49.9	1
Jasikan District	Oti	District	48.1	2
Nkwanta North District	Oti	District	45.9	3
Nkwanta South Municipal	Oti	Municipal	45.3	4
Krachi East Municipal	Oti	Municipal	43.6	5
Krachi West District	Oti	District	42.4	6
Kadjebi District	Oti	District	41.8	7
Krachi Nchumuru District	Oti	District	38.5	8

Name	Region	Description	Score	Ranking
Savannah				
Bole District	Savannah	District	48.7	1
West Gonja Municipal	Savannah	Municipal	46.7	2
Central Gonja District	Savannah	District	44.7	3
Sawla-Tuna-Kalba District	Savannah	District	44.3	4
North Gonja District	Savannah	District	43.2	5
East Gonja Municipal	Savannah	Municipal	39.0	6
North-East Gonja District	Savannah	District	37.6	7
Upper East				
Bawku West District	Upper East	District	55.7	1
Bolgatanga Municipal	Upper East	Municipal	55.6	2
Bolgatanga East District	Upper East	District	54.0	3
Bawku Municipal	Upper East	Municipal	52.6	4
Bongo District	Upper East	District	51.8	5
Garu District	Upper East	District	51.3	6
Talensi District	Upper East	District	48.2	7
Builsa North District	Upper East	District	47.9	8
Pusiga District	Upper East	District	47.5	9
Kassena Nankana West District	Upper East	District	46.9	10
Tempane District	Upper East	District	46.7	11
Kassena Nankana Municipal	Upper East	Municipal	45.9	12
Binduri District	Upper East	District	42.9	13
Builsa South District	Upper East	District	42.6	14
Nabdam District	Upper East	District	40.8	15
Upper West				
Wa Municipal	Upper West	Municipal	58.6	1
Sissala East Municipal	Upper West	Municipal	57.0	2
Sissala West District	Upper West	District	55.4	3
Nandom Municipal	Upper West	Municipal	46.5	4
Lambussie District	Upper West	District	45.6	5
Nadowli-Kaleo District	Upper West	District	45.6	6
Wa West District	Upper West	District	44.2	7
Jirapa Municipal	Upper West	Municipal	42.4	8
Lawra Municipal	Upper West	Municipal	41.5	9
Daffiama-Bussie-Issa District	Upper West	District	35.3	10
Wa East District	Upper West	District	34.8	11
Volta				
Keta Municipal	Volta	Municipal	58.3	1
Ho Municipal	Volta	Municipal	56.1	2
Kpando Municipal	Volta	Municipal	54.8	3

Name	Region	Description	Score	Ranking
South Tongu District	Volta	District	54.7	4
Agortime Ziope District	Volta	District	54.6	5
North Tongu District	Volta	District	52.3	6
Ketu South Municipal	Volta	Municipal	51.7	7
Ho West District	Volta	District	50.8	8
Hohoe Municipal	Volta	Municipal	49.2	9
Afadzato South District	Volta	District	48.5	10
Anloga District	Volta	District	47.4	11
Ketu North Municipal	Volta	Municipal	47.2	12
Adaklu District	Volta	District	47.2	13
Central Tongu District	Volta	District	46.9	14
Akatsi South District	Volta	District	44.9	15
South Dayi District	Volta	District	44.1	16
North Dayi District	Volta	District	42.4	17
Akatsi North District	Volta	District	37.3	18
Western				
Tarkwa-Nsuaem Municipal	Western	Municipal	70.4	1
Wassa Amenfi West Municipal	Western	Municipal	57.4	2
Effia/Kwesimintsim Municipal	Western	Municipal	53.6	3
Shama District	Western	District	53.3	4
Ahanta West Municipal	Western	Municipal	51.6	5
Ellembele District	Western	District	51.3	6
Wassa East District	Western	District	50.7	7
Nzema East Municipal	Western	Municipal	49.9	8
Sekondi-Takoradi Metropolitan	Western	Metropolitan	48.0	9
Prestea-Huni Valley Municipal	Western	Municipal	47.5	10
Jomoro Municipal	Western	Municipal	47.5	11
Mpohor District	Western	District	44.2	12
Wassa Amenfi East Municipal	Western	Municipal	43.8	13
Amenfi Central District	Western	District	43.7	14
Western North				
Bibiani-Ahwiaso-Bekwai Municipal	Western North	Municipal	56.0	1
Suaman District	Western North	District	55.3	2
Bia East District	Western North	District	52.7	3
Juaboso District	Western North	District	51.1	4
Bia West District	Western North	District	48.2	5
Sefwi Akontombra District	Western North	District	47.7	6
Sefwi-Wiawso Municipal	Western North	Municipal	47.6	7
Bodi District	Western North	District	46.7	8
Aowin Municipal	Western North	Municipal	44.6	9

Table A8: Education

Name	Region	Description	Score	Ranking
Ahafo				
Asutifi North District	Ahafo	District	36.9	1
Asutifi South District	Ahafo	District	36.7	2
Tano North Municipal	Ahafo	Municipal	35.4	3
Asunafo North Municipal	Ahafo	Municipal	33.2	4
Tano South Municipal	Ahafo	Municipal	33.1	5
Asunafo South District	Ahafo	District	29.2	6
Ashanti				
Atwima Kwanwoma District	Ashanti	District	74.6	1
Kwabre East Municipal	Ashanti	Municipal	65.6	2
Atwima Nwabiagya North District	Ashanti	District	61.7	3
Adansi South District	Ashanti	District	59.5	4
Atwima Nwabiagya Municipal	Ashanti	Municipal	58.6	5
Afigya Kwabre South District	Ashanti	District	55.3	6
Ejisu Municipal	Ashanti	Municipal	52.9	7
Ejura Sekyedumase District	Ashanti	District	50.9	8
Offinso South Municipal	Ashanti	Municipal	48.3	9
Bosomtwe District	Ashanti	District	46.8	10
Afigya-Kwabre North District	Ashanti	District	44.8	11
Amansie South District	Ashanti	District	43.4	12
Offinso North District	Ashanti	District	41.9	13
Amansie West District	Ashanti	District	40.1	14
Sekyere East District	Ashanti	District	38.5	15
Asante Akim Central Municipal	Ashanti	Municipal	38.1	16
Mampong Municipal	Ashanti	Municipal	37.3	17
Atwima Mponua District	Ashanti	District	36.7	18
Obuasi Municipal	Ashanti	Municipal	36.1	19
Juaben Municipal	Ashanti	Municipal	36.0	20
Sekyere South District	Ashanti	District	35.5	21
Obuasi East District	Ashanti	District	32.9	22
Adansi North District	Ashanti	District	32.7	23
Ahafo Ano North Municipal	Ashanti	Municipal	32.7	24
Adansi Asokwa District	Ashanti	District	32.5	25
Asante Akim South Municipal	Ashanti	Municipal	32.2	26
Bekwai Asante Municipal	Ashanti	Municipal	31.9	27
Asante Akim North District	Ashanti	District	30.9	28
Bosome Freho District	Ashanti	District	30.4	29
Ahafo Ano South East District	Ashanti	District	30.3	30
Asokwa Municipal	Ashanti	Municipal	28.9	31

Name	Region	Description	Score	Ranking
Sekyere Kumawu District	Ashanti	District	27.5	32
Ahafo Ano South-West District	Ashanti	District	27.1	33
Sekyere Central District	Ashanti	District	25.7	34
Amansie Central District	Ashanti	District	24.3	35
Sekyere Afram Plains District	Ashanti	District	23.9	36
Kumasi Metropolitan	Ashanti	Metropolitan	21.9	37
Suame Municipal	Ashanti	Municipal	21.8	38
Oforikrom Municipal	Ashanti	Municipal	18.7	39
Asokore Mampong Municipal	Ashanti	Municipal	17.2	40
Kwadaso Municipal	Ashanti	Municipal	16.8	41
Old Tafo Municipal	Ashanti	Municipal	16.8	42
Akrofuom District	Ashanti	District	16.6	43
Bono				
Sunyani Municipal	Bono	Municipal	52.7	1
Banda District	Bono	District	40.7	2
Sunyani West Municipal	Bono	Municipal	39.1	3
Wenchi Municipal	Bono	Municipal	35.4	4
Berekum East Municipal	Bono	Municipal	33.8	5
Dormaa East District	Bono	District	33.3	6
Jaman South Municipal	Bono	Municipal	31.3	7
Berekum West District	Bono	District	30.4	8
Jaman North District	Bono	District	30.2	9
Tain District	Bono	District	28.6	10
Dormaa Central Municipal	Bono	Municipal	27.2	11
Dormaa West District	Bono	District	26.4	12
Bono East				
Techiman South Municipal	Bono East	Municipal	41.8	1
Techiman North District	Bono East	District	38.8	2
Kintampo South District	Bono East	District	34.8	3
Nkoranza South Municipal	Bono East	Municipal	32.6	4
Pru East District	Bono East	District	30.8	5
Atebubu-Amantin Municipal	Bono East	Municipal	29.2	6
Kintampo North Municipal	Bono East	Municipal	27.0	7
Pru West District	Bono East	District	25.3	8
Nkoranza North District	Bono East	District	25.2	9
Sene West District	Bono East	District	24.6	10
Sene East District	Bono East	District	18.3	11
Central				
Awutu Senya East Municipal	Central	Municipal	81.7	1
Gomoa East District	Central	District	76.2	2

Name	Region	Description	Score	Ranking
Twifo Ati-Morkwa District	Central	District	57.0	3
Awutu Senya District	Central	District	49.7	4
Upper Dekyira East Municipal	Central	Municipal	49.4	5
Agona East District	Central	District	44.8	6
Upper Denkyira West District	Central	District	44.1	7
Effutu Municipal	Central	Municipal	42.7	8
Twifo Heman Lower Denkyira District	Central	District	41.2	9
Cape Coast Metropolitan	Central	Metropolitan	40.9	10
Assin South District	Central	District	38.5	11
Agona West Municipal	Central	Municipal	37.8	12
Assin Fosu Municipal	Central	Municipal	34.0	13
Assin North Municipal	Central	Municipal	34.0	14
Mfantsiman Municipal	Central	Municipal	33.8	15
Ekumfi District	Central	District	32.9	16
Komenda/Edina/Eguafo/ Abirem Municipal	Central	Municipal	32.1	17
Abura/Asebu/Kwamankese District	Central	District	28.9	18
Ajumako/Enyan/Essiam District	Central	District	28.2	19
Asikuma/Odoben/Brakwa District	Central	District	28.1	20
Gomoa West District	Central	District	26.2	21
Gomoa Central Municipal	Central	Municipal	19.1	22
Eastern				
Nsawam Adoagyiri Municipal	Eastern	Municipal	49.7	1
Kwahu West Municipal	Eastern	Municipal	43.0	2
Akuapim South Municipal	Eastern	Municipal	42.2	3
Akuapim North Municipal District	Eastern	Municipal	36.9	4
New Juaben North Municipal District	Eastern	Municipal	35.3	5
Lower Manya Krobo District	Eastern	District	34.6	6
Suhum Municipal	Eastern	Municipal	33.8	7
Atiwa East District	Eastern	District	33.4	8
New Juaben South Municipal	Eastern	Municipal	32.8	9
Yilo Krobo Municipal	Eastern	Municipal	32.6	10
Kwaebibirem Municipal	Eastern	Municipal	30.2	11
Kwahu South District	Eastern	District	29.4	12
Birim Central Municipal	Eastern	Municipal	28.4	13
Abuakwa South Municipal	Eastern	Municipal	27.8	14
Ayensuano District	Eastern	District	27.7	15
Atiwa West District	Eastern	District	27.3	16
Asuogyaman District	Eastern	District	27.1	17
Asene-Manso-Akroso District	Eastern	District	26.4	18
Birim North District	Eastern	District	26.4	19

Name	Region	Description	Score	Ranking
Fanteakwa South District	Eastern	District	26.2	20
West Akim Municipal	Eastern	Municipal	25.7	21
Upper West Akim District	Eastern	District	25.5	22
Upper Manya Krobo District	Eastern	District	25.2	23
Fanteakwa North District	Eastern	District	24.4	24
Abuakwa North Municipal	Eastern	Municipal	24.3	25
Akyemansa District	Eastern	District	23.3	26
Denkyembour District	Eastern	District	23.0	27
Okere District	Eastern	District	20.5	28
Kwahu East District	Eastern	District	20.3	29
Birim South District	Eastern	District	19.4	30
Achiase District	Eastern	District	19.4	31
Kwahu Afram Plains South District	Eastern	District	14.8	32
Kwahu Afram Plains North District	Eastern	District	12.0	33
Greater Accra				
Ga West Municipal	Greater Accra	Municipal	95.5	1
Kpone-Katamanso Municipal	Greater Accra	Municipal	92.6	2
Adentan Municipal	Greater Accra	Municipal	82.3	3
Ablekuma West Municipal	Greater Accra	Municipal	73.7	4
Ga Central Municipal	Greater Accra	Municipal	61.0	5
La Nkwantanang-Madina Municipal	Greater Accra	Municipal	57.4	6
Ningo-Prampram District	Greater Accra	District	51.3	7
Ga East Municipal	Greater Accra	Municipal	49.7	8
Ga North Municipal	Greater Accra	Municipal	47.7	9
Tema West Municipal	Greater Accra	Municipal	46.8	10
Ayawaso West Municipal	Greater Accra	Municipal	45.1	11
Ledzekuku Municipal	Greater Accra	Municipal	44.4	12
Shai-Osudoku District	Greater Accra	District	33.8	13
Ashaiman Municipal	Greater Accra	Municipal	33.0	14
Tema Metropolitan	Greater Accra	Metropolitan	32.6	15
Ada East District	Greater Accra	District	29.7	16
Ada West District	Greater Accra	District	29.6	17
La Dade-Kotopon Municipal	Greater Accra	Municipal	27.8	18
Weija-Gbawe Municipal	Greater Accra	Municipal	27.1	19
Krowor Municipal	Greater Accra	Municipal	26.3	20
Ablekuma North Municipal	Greater Accra	Municipal	24.1	21
Korle-Klottey Municipal	Greater Accra	Municipal	20.4	22
Accra Metropolitan	Greater Accra	Metropolitan	19.2	23
Ga South Municipal	Greater Accra	Municipal	18.9	24
Ayawaso Central Municipal	Greater Accra	Municipal	18.8	25

Name	Region	Description	Score	Ranking
Ayawaso East District	Greater Accra	District	17.6	26
Ablekuma Central Municipal	Greater Accra	Municipal	17.3	27
Okaikwei North Municipal	Greater Accra	Municipal	16.2	28
Ayawaso North Municipal	Greater Accra	Municipal	11.1	29
North East				
Bunkpurugu-Nakpanduri District	North East	District	34.5	1
West Mamprusi Municipal	North East	Municipal	32.6	2
Chereponi District	North East	District	31.6	3
East Mamprusi Municipal	North East	Municipal	31.0	4
Yunyoo-Nansuan District	North East	District	19.8	5
Mamprugu-Moagduri District	North East	District	19.2	6
Northern				
Kumbungu District	Northern	District	69.0	1
Sagnerigu Municipal	Northern	Municipal	60.4	2
Tamale Metropolitan	Northern	Metropolitan	48.7	3
Yendi Municipal	Northern	Municipal	44.6	4
Tolon District	Northern	District	42.1	5
Savelugu Municipal	Northern	Municipal	35.0	6
Nanumba South District	Northern	District	33.0	7
Saboba District	Northern	District	31.1	8
Nanumba North Municipal	Northern	Municipal	30.3	9
Kpandai District	Northern	District	29.9	10
Zabzugu District	Northern	District	27.8	11
Karaga District	Northern	District	27.4	12
Nanton District	Northern	District	27.0	13
Tatale-Sanguli District	Northern	District	22.8	14
Mion District	Northern	District	21.8	15
Gushiegu Municipal	Northern	Municipal	20.1	16
Oti				
Nkwanta North District	Oti	District	35.9	1
Kadjebi District	Oti	District	35.8	2
Nkwanta South Municipal	Oti	Municipal	31.4	3
Biakoye Nkonya District	Oti	District	31.2	4
Krachi West District	Oti	District	29.2	5
Jasikan District	Oti	District	27.9	6
Krachi Nchumuru District	Oti	District	25.4	7
Krachi East Municipal	Oti	Municipal	19.4	8
Savannah				
Bole District	Savannah	District	35.0	1
West Gonja Municipal	Savannah	Municipal	32.7	2

Name	Region	Description	Score	Ranking
North-East Gonja District	Savannah	District	22.3	3
Central Gonja District	Savannah	District	22.2	4
East Gonja Municipal	Savannah	Municipal	20.6	5
North Gonja District	Savannah	District	18.5	6
Sawla-Tuna-Kalba District	Savannah	District	18.2	7
Upper East				
Bolgatanga Municipal	Upper East	Municipal	40.8	1
Kassena Nankana West District	Upper East	District	39.7	2
Bawku West District	Upper East	District	37.2	3
Bongo District	Upper East	District	34.6	4
Bolgatanga East District	Upper East	District	34.4	5
Pusiga District	Upper East	District	34.3	6
Garu District	Upper East	District	33.8	7
Bawku Municipal	Upper East	Municipal	33.7	8
Nabdam District	Upper East	District	29.6	9
Tempane District	Upper East	District	28.8	10
Builsa North District	Upper East	District	28.7	11
Binduri District	Upper East	District	27.6	12
Kassena Nankana Municipal	Upper East	Municipal	26.9	13
Talensi District	Upper East	District	26.1	14
Builsa South District	Upper East	District	24.9	15
Upper West				
Wa Municipal	Upper West	Municipal	58.5	1
Sissala East Municipal	Upper West	Municipal	37.7	2
Sissala West District	Upper West	District	32.0	3
Nadowli-Kaleo District	Upper West	District	30.9	4
Nandom Municipal	Upper West	Municipal	30.6	5
Daffiama-Bussie-Issa District	Upper West	District	30.2	6
Wa West District	Upper West	District	29.6	7
Lambussie District	Upper West	District	29.5	8
Wa East District	Upper West	District	27.0	9
Lawra Municipal	Upper West	Municipal	26.8	10
Jirapa Municipal	Upper West	Municipal	23.8	11
Volta				
Agortime Ziope District	Volta	District	55.4	1
Ketu South Municipal	Volta	Municipal	41.2	2
Central Tongu District	Volta	District	38.3	3
Keta Municipal	Volta	Municipal	38.3	4
South Tongu District	Volta	District	33.9	5
North Tongu District	Volta	District	33.9	6

Name	Region	Description	Score	Ranking
Ketu North Municipal	Volta	Municipal	31.7	7
Kpando Municipal	Volta	Municipal	30.2	8
Anloga District	Volta	District	29.5	9
South Dayi District	Volta	District	29.3	10
Ho Municipal	Volta	Municipal	28.2	11
Akatsi North District	Volta	District	27.3	12
North Dayi District	Volta	District	27.1	13
Ho West District	Volta	District	25.1	14
Adaklu District	Volta	District	23.1	15
Hohoe Municipal	Volta	Municipal	23.1	16
Afadzato South District	Volta	District	19.1	17
Akatsi South District	Volta	District	18.5	18
Western				
Tarkwa-Nsuaem Municipal	Western	Municipal	65.5	1
Wassa Amenfi East Municipal	Western	Municipal	52.4	2
Amenfi Central District	Western	District	40.5	3
Prestea-Huni Valley Municipal	Western	Municipal	38.7	4
Wassa Amenfi West Municipal	Western	Municipal	37.4	5
Shama District	Western	District	36.8	6
Wassa East District	Western	District	33.2	7
Nzema East Municipal	Western	Municipal	32.5	8
Ellembele District	Western	District	31.4	9
Mpohor District	Western	District	29.8	10
Ahanta West Municipal	Western	Municipal	28.1	11
Sekondi-Takoradi Metropolitan	Western	Metropolitan	23.8	12
Jomoro Municipal	Western	Municipal	22.5	13
Effia/Kwesimintsim Municipal	Western	Municipal	21.3	14
Western North				
Bia East District	Western North	District	53.0	1
Suaman District	Western North	District	51.8	2
Juaboso District	Western North	District	46.5	3
Sefwi-Wiawso Municipal	Western North	Municipal	37.0	4
Bibiani-Ahwiaso-Bekwai Municipal	Western North	Municipal	36.0	5
Bia West District	Western North	District	35.4	6
Bodi District	Western North	District	33.5	7
Sefwi Akontombra District	Western North	District	30.1	8
Aowin Municipal	Western North	Municipal	29.1	9

Table A9: Health

Name	Region	Description	Score	Ranking
Ahafo				
Asunafo North Municipal	Ahafo	Municipal	33.5	1
Tano North Municipal	Ahafo	Municipal	32.8	2
Asutifi North District	Ahafo	District	28.6	3
Asunafo South District	Ahafo	District	28.3	4
Asutifi South District	Ahafo	District	24.5	5
Tano South Municipal	Ahafo	Municipal	19.7	6
Ashanti				
Ejura Sekyedumase District	Ashanti	District	64.7	1
Afigya Kwabre South District	Ashanti	District	63.9	2
Offinso North District	Ashanti	District	63.8	3
Ejisu Municipal	Ashanti	Municipal	60.5	4
Atwima Nwabiagya Municipal	Ashanti	Municipal	59.3	5
Atwima Nwabiagya North District	Ashanti	District	55.3	6
Asante Akim North District	Ashanti	District	47.2	7
Atwima Mponua District	Ashanti	District	43.4	8
Old Tafo Municipal	Ashanti	Municipal	43.3	9
Amansie South District	Ashanti	District	39.3	10
Bosomtwe District	Ashanti	District	38.0	11
Obuasi East District	Ashanti	District	37.6	12
Kwabre East Municipal	Ashanti	Municipal	37.2	13
Sekyere East District	Ashanti	District	36.1	14
Offinso South Municipal	Ashanti	Municipal	34.9	15
Juaben Municipal	Ashanti	Municipal	34.4	16
Atwima Kwanwoma District	Ashanti	District	34.4	17
Adansi North District	Ashanti	District	33.9	18
Asante Akim Central Municipal	Ashanti	Municipal	33.5	19
Amansie West District	Ashanti	District	33.2	20
Sekyere South District	Ashanti	District	33.1	21
Ahafo Ano South-West District	Ashanti	District	30.6	22
Ahafo Ano South East District	Ashanti	District	30.5	23
Afigya-Kwabre North District	Ashanti	District	30.4	24
Asante Akim South Municipal	Ashanti	Municipal	29.7	25
Kumasi Metropolitan	Ashanti	Metropolitan	29.2	26
Bekwai Asante Municipal	Ashanti	Municipal	28.4	27
Obuasi Municipal	Ashanti	Municipal	26.8	28
Mampong Municipal	Ashanti	Municipal	26.8	29
Adansi Asokwa District	Ashanti	District	26.5	30
Adansi South District	Ashanti	District	26.4	31

Name	Region	Description	Score	Ranking
Bosome Freho District	Ashanti	District	25.9	32
Ahafo Ano North Municipal	Ashanti	Municipal	25.0	33
Amansie Central District	Ashanti	District	24.8	34
Asokore Mampong Municipal	Ashanti	Municipal	23.4	35
Sekyere Afram Plains District	Ashanti	District	20.3	36
Oforikrom Municipal	Ashanti	Municipal	18.8	37
Sekyere Kumawu District	Ashanti	District	18.8	38
Akrofuom District	Ashanti	District	15.6	39
Kwadaso Municipal	Ashanti	Municipal	15.6	40
Sekyere Central District	Ashanti	District	14.7	41
Asokwa Municipal	Ashanti	Municipal	6.7	42
Suame Municipal	Ashanti	Municipal	4.5	43
Bono				
Wenchi Municipal	Bono	Municipal	41.4	1
Berekum East Municipal	Bono	Municipal	39.5	2
Jaman South Municipal	Bono	Municipal	37.8	3
Jaman North District	Bono	District	33.1	4
Dormaa East District	Bono	District	32.9	5
Sunyani West Municipal	Bono	Municipal	30.0	6
Dormaa Central Municipal	Bono	Municipal	28.7	7
Dormaa West District	Bono	District	27.6	8
Tain District	Bono	District	20.5	9
Banda District	Bono	District	19.2	10
Sunyani Municipal	Bono	Municipal	12.4	11
Berekum West District	Bono	District	7.8	12
Bono East				
Techiman South Municipal	Bono East	Municipal	51.7	1
Kintampo North Municipal	Bono East	Municipal	43.2	2
Pru East District	Bono East	District	38.3	3
Nkoranza South Municipal	Bono East	Municipal	37.7	4
Sene West District	Bono East	District	34.5	5
Pru West District	Bono East	District	33.2	6
Atebubu-Amantin Municipal	Bono East	Municipal	31.4	7
Techiman North District	Bono East	District	29.7	8
Kintampo South District	Bono East	District	26.3	9
Nkoranza North District	Bono East	District	24.0	10
Sene East District	Bono East	District	22.7	11
Central				
Awutu Senya East Municipal	Central	Municipal	60.2	1
Agona West Municipal	Central	Municipal	45.8	2

Name	Region	Description	Score	Ranking
Upper Dekyira East Municipal	Central	Municipal	40.5	3
Awutu Senya District	Central	District	39.5	4
Twifo Ati-Morkwa District	Central	District	37.3	5
Asikuma/Odoben/Brakwa District	Central	District	33.2	6
Upper Denkyira West District	Central	District	32.7	7
Cape Coast Metropolitan	Central	Metropolitan	31.9	8
Mfantsiman Municipal	Central	Municipal	29.6	9
Ekumfi District	Central	District	28.6	10
Assin Fosu Municipal	Central	Municipal	28.4	11
Gomoa West District	Central	District	27.4	12
Abura/Asebu/Kwamankese District	Central	District	27.0	13
Gomoa East District	Central	District	26.6	14
Komenda/Edina/Eguafo/ Abirem Municipal	Central	Municipal	25.9	15
Effutu Municipal	Central	Municipal	25.9	16
Assin South District	Central	District	21.2	17
Twifo Heman Lower Denkyira District	Central	District	20.7	18
Agona East District	Central	District	19.6	19
Assin North Municipal	Central	Municipal	18.2	20
Ajumako/Enyan/Essiam District	Central	District	16.7	21
Gomoa Central Municipal	Central	Municipal	15.3	22
Eastern				
Nsawam Adoagyiri Municipal	Eastern	Municipal	73.3	1
New Juaben South Municipal	Eastern	Municipal	44.4	2
Kwahu West Municipal	Eastern	Municipal	35.7	3
Lower Manya Krobo District	Eastern	District	33.8	4
Kwahu South District	Eastern	District	32.5	5
Suhum Municipal	Eastern	Municipal	31.2	6
Denkyembour District	Eastern	District	29.4	7
Atiwa East District	Eastern	District	28.6	8
Abuakwa South Municipal	Eastern	Municipal	28.6	9
Kwaebibirem Municipal	Eastern	Municipal	27.7	10
Akuapim North Municipal District	Eastern	Municipal	27.5	11
Fanteakwa North District	Eastern	District	27.2	12
Yilo Krobo Municipal	Eastern	Municipal	26.2	13
Birim North District	Eastern	District	25.4	14
Okere District	Eastern	District	24.9	15
Akuapim South Municipal	Eastern	Municipal	24.7	16
Upper West Akim District	Eastern	District	23.1	17
New Juaben North Municipal District	Eastern	Municipal	22.7	18
Fanteakwa South District	Eastern	District	22.4	19

Name	Region	Description	Score	Ranking
West Akim Municipal	Eastern	Municipal	22.0	20
Upper Manya Krobo District	Eastern	District	21.8	21
Atiwa West District	Eastern	District	21.5	22
Kwahu Afram Plains North District	Eastern	District	21.5	23
Abuakwa North Municipal	Eastern	Municipal	21.4	24
Asene-Manso-Akroso District	Eastern	District	21.1	25
Ayensuano District	Eastern	District	20.0	26
Birim Central Municipal	Eastern	Municipal	19.1	27
Achiase District	Eastern	District	18.8	28
Kwahu East District	Eastern	District	17.8	29
Asuogyaman District	Eastern	District	16.3	30
Kwahu Afram Plains South District	Eastern	District	16.2	31
Birim South District	Eastern	District	12.8	32
Akyemansa District	Eastern	District	9.9	33
Greater Accra				
Shai-Osudoku District	Greater Accra	District	77.4	1
Ga West Municipal	Greater Accra	Municipal	62.8	2
Korle-Klottey Municipal	Greater Accra	Municipal	52.6	3
Kpone-Katamanso Municipal	Greater Accra	Municipal	39.4	4
Adentan Municipal	Greater Accra	Municipal	38.7	5
La Nkwantanang-Madina Municipal	Greater Accra	Municipal	38.4	6
Ningo-Prampram District	Greater Accra	District	37.5	7
Ayawaso West Municipal	Greater Accra	Municipal	36.3	8
Tema Metropolitan	Greater Accra	Metropolitan	34.8	9
Ledzekuku Municipal	Greater Accra	Municipal	34.7	10
Ashaiman Municipal	Greater Accra	Municipal	34.3	11
Ayawaso North Municipal	Greater Accra	Municipal	33.8	12
Weija-Gbawe Municipal	Greater Accra	Municipal	29.2	13
Ga North Municipal	Greater Accra	Municipal	27.9	14
Ada East District	Greater Accra	District	24.0	15
Okaikwei North Municipal	Greater Accra	Municipal	23.7	16
Ga East Municipal	Greater Accra	Municipal	23.4	17
Ayawaso East District	Greater Accra	District	23.3	18
La Dade-Kotopon Municipal	Greater Accra	Municipal	21.9	19
Tema West Municipal	Greater Accra	Municipal	20.0	20
Krowor Municipal	Greater Accra	Municipal	19.2	21
Accra Metropolitan	Greater Accra	Metropolitan	18.0	22
Ga South Municipal	Greater Accra	Municipal	17.8	23
Ga Central Municipal	Greater Accra	Municipal	17.5	24
Ada West District	Greater Accra	District	16.5	25

Name	Region	Description	Score	Ranking
Ayawaso Central Municipal	Greater Accra	Municipal	7.9	26
Ablekuma Central Municipal	Greater Accra	Municipal	5.5	27
Ablekuma North Municipal	Greater Accra	Municipal	5.3	28
Ablekuma West Municipal	Greater Accra	Municipal	4.0	29
North East				
East Mamprusi Municipal	North East	Municipal	49.4	1
Mamprugu-Moagduri District	North East	District	43.5	2
Chereponi District	North East	District	36.4	3
West Mamprusi Municipal	North East	Municipal	32.3	4
Bunkpurugu-Nakpanduri District	North East	District	32.0	5
Yunyoo-Nansuan District	North East	District	21.8	6
Northern				
Tamale Metropolitan	Northern	Metropolitan	77.4	1
Kumbungu District	Northern	District	72.7	2
Tolon District	Northern	District	48.2	3
Yendi Municipal	Northern	Municipal	47.1	4
Karaga District	Northern	District	43.5	5
Tatale-Sanguli District	Northern	District	42.6	6
Gushiegu Municipal	Northern	Municipal	41.9	7
Zabzugu District	Northern	District	41.4	8
Savelugu Municipal	Northern	Municipal	41.1	9
Kpandai District	Northern	District	36.1	10
Nanumba South District	Northern	District	35.1	11
Saboba District	Northern	District	34.3	12
Mion District	Northern	District	33.9	13
Sagnerigu Municipal	Northern	Municipal	33.9	14
Nanumba North Municipal	Northern	Municipal	33.7	15
Nanton District	Northern	District	32.4	16
Oti				
Nkwanta North District	Oti	District	44.4	1
Krachi West District	Oti	District	37.6	2
Biakoye Nkonya District	Oti	District	31.6	3
Krachi Nchumuru District	Oti	District	29.0	4
Kadjebi District	Oti	District	27.0	5
Krachi East Municipal	Oti	Municipal	26.3	6
Nkwanta South Municipal	Oti	Municipal	24.9	7
Jasikan District	Oti	District	23.4	8
Savannah				
Bole District	Savannah	District	54.7	1
West Gonja Municipal	Savannah	Municipal	39.5	2

Name	Region	Description	Score	Ranking
Central Gonja District	Savannah	District	37.2	3
Sawla-Tuna-Kalba District	Savannah	District	35.3	4
North Gonja District	Savannah	District	30.0	5
East Gonja Municipal	Savannah	Municipal	21.6	6
North-East Gonja District	Savannah	District	19.6	7
Upper East				
Bawku Municipal	Upper East	Municipal	47.4	1
Pusiga District	Upper East	District	42.9	2
Bongo District	Upper East	District	40.9	3
Bolgatanga Municipal	Upper East	Municipal	39.0	4
Tempane District	Upper East	District	35.3	5
Bawku West District	Upper East	District	35.3	6
Garu District	Upper East	District	34.6	7
Bolgatanga East District	Upper East	District	30.2	8
Talensi District	Upper East	District	29.5	9
Nabdam District	Upper East	District	24.3	10
Kassena Nankana West District	Upper East	District	23.7	11
Builsa South District	Upper East	District	22.0	12
Builsa North District	Upper East	District	18.8	13
Binduri District	Upper East	District	17.8	14
Kassena Nankana Municipal	Upper East	Municipal	16.0	15
Upper West				
Wa Municipal	Upper West	Municipal	51.3	1
Sissala East Municipal	Upper West	Municipal	44.2	2
Wa West District	Upper West	District	31.9	3
Nadowli-Kaleo District	Upper West	District	30.2	4
Sissala West District	Upper West	District	26.5	5
Nandom Municipal	Upper West	Municipal	26.3	6
Daffiama-Bussie-Issa District	Upper West	District	24.4	7
Wa East District	Upper West	District	24.1	8
Jirapa Municipal	Upper West	Municipal	21.2	9
Lawra Municipal	Upper West	Municipal	17.8	10
Lambussie District	Upper West	District	17.5	11
Volta				
Keta Municipal	Volta	Municipal	38.6	1
North Tongu District	Volta	District	30.0	2
South Tongu District	Volta	District	26.6	3
South Dayi District	Volta	District	25.7	4
Akatsi South District	Volta	District	23.8	5
Kpando Municipal	Volta	Municipal	23.7	6

Name	Region	Description	Score	Ranking
Agortime Ziope District	Volta	District	23.6	7
Central Tongu District	Volta	District	22.9	8
North Dayi District	Volta	District	22.2	9
Ketu South Municipal	Volta	Municipal	21.8	10
Ketu North Municipal	Volta	Municipal	19.2	11
Ho West District	Volta	District	18.2	12
Ho Municipal	Volta	Municipal	16.8	13
Adaklu District	Volta	District	16.4	14
Afadzato South District	Volta	District	16.4	15
Anloga District	Volta	District	10.8	16
Hohoe Municipal	Volta	Municipal	9.5	17
Akatsi North District	Volta	District	5.4	18
Western				
Tarkwa-Nsuaem Municipal	Western	Municipal	66.9	1
Wassa Amenfi West Municipal	Western	Municipal	43.6	2
Ellembele District	Western	District	38.3	3
Ahanta West Municipal	Western	Municipal	34.8	4
Mpohor District	Western	District	34.1	5
Amenfi Central District	Western	District	33.9	6
Shama District	Western	District	32.6	7
Nzema East Municipal	Western	Municipal	30.8	8
Wassa East District	Western	District	28.5	9
Jomoro Municipal	Western	Municipal	18.2	10
Effia/Kwesimintsim Municipal	Western	Municipal	15.2	11
Sekondi-Takoradi Metropolitan	Western	Metropolitan	15.0	12
Prestea-Huni Valley Municipal	Western	Municipal	13.5	13
Wassa Amenfi East Municipal	Western	Municipal	13.4	14
Western North				
Bia East District	Western North	District	49.3	1
Juaboso District	Western North	District	39.3	2
Bia West District	Western North	District	31.7	3
Bibiani-Ahwiaso-Bekwai Municipal	Western North	Municipal	31.7	4
Suaman District	Western North	District	26.1	5
Bodi District	Western North	District	22.9	6
Sefwi-Wiawso Municipal	Western North	Municipal	20.3	7
Aowin Municipal	Western North	Municipal	17.6	8
Sefwi Akontombra District	Western North	District	11.6	9

Table A10: Governance

Name	Region	Description	Score	Ranking
Ahafo				
Asutifi South District	Ahafo	District	90.0	1
Tano North Municipal	Ahafo	Municipal	84.0	2
Asunafo North Municipal	Ahafo	Municipal	82.0	3
Asunafo South District	Ahafo	District	75.0	4
Asutifi North District	Ahafo	District	73.5	5
Tano South Municipal	Ahafo	Municipal	70.4	6
Ashanti				
Mampong Municipal	Ashanti	Municipal	100.0	1
Afigya-Kwabre North District	Ashanti	District	98.9	2
Atwima Nwabiagya North District	Ashanti	District	98.4	3
Asante Akim South Municipal	Ashanti	Municipal	97.8	4
Amansie Central District	Ashanti	District	97.0	5
Suame Municipal	Ashanti	Municipal	97.0	5
Asante Akim Central Municipal	Ashanti	Municipal	97.0	5
Offinso South Municipal	Ashanti	Municipal	96.0	8
Ahafo Ano North Municipal	Ashanti	Municipal	96.0	8
Amansie South District	Ashanti	District	95.8	10
Adansi Asokwa District	Ashanti	District	94.4	11
Asokwa Municipal	Ashanti	Municipal	94.0	12
Kumasi Metropolitan	Ashanti	Metropolitan	94.0	12
Ahafo Ano South-West District	Ashanti	District	93.8	14
Adansi South District	Ashanti	District	93.5	15
Bosome Freho District	Ashanti	District	93.1	16
Akrofuom District	Ashanti	District	93.0	17
Atwima Nwabiagya Municipal	Ashanti	Municipal	91.0	18
Atwima Kwanwoma District	Ashanti	District	91.0	18
Ejura Sekyedumase District	Ashanti	District	90.0	20
Afigya Kwabre South District	Ashanti	District	90.0	20
Asante Akim North District	Ashanti	District	90.0	20
Adansi North District	Ashanti	District	89.6	23
Bosomtwe District	Ashanti	District	89.0	24
Sekyere Afram Plains District	Ashanti	District	88.7	25
Amansie West District	Ashanti	District	88.0	26
Asokore Mampong Municipal	Ashanti	Municipal	87.8	27
Ahafo Ano South East District	Ashanti	District	86.4	28
Offinso North District	Ashanti	District	86.0	29
Obuasi Municipal	Ashanti	Municipal	85.6	30
Kwabre East Municipal	Ashanti	Municipal	85.0	31

Name	Region	Description	Score	Ranking
Sekyere Central District	Ashanti	District	84.0	32
Obuasi East District	Ashanti	District	82.4	33
Sekyere East District	Ashanti	District	82.0	34
Oforikrom Municipal	Ashanti	Municipal	82.0	34
Bekwai Asante Municipal	Ashanti	Municipal	82.0	34
Old Tafo Municipal	Ashanti	Municipal	80.6	37
Kwadaso Municipal	Ashanti	Municipal	78.1	38
Sekyere South District	Ashanti	District	78.0	39
Sekyere Kumawu District	Ashanti	District	76.8	40
Ejisu Municipal	Ashanti	Municipal	74.3	41
Juaben Municipal	Ashanti	Municipal	60.8	42
Atwima Mponua District	Ashanti	District	50.0	43
Bono				
Sunyani West Municipal	Bono	Municipal	97.0	1
Jaman North District	Bono	District	96.2	2
Sunyani Municipal	Bono	Municipal	95.6	3
Tain District	Bono	District	95.0	4
Wenchi Municipal	Bono	Municipal	94.8	5
Berekum West District	Bono	District	94.7	6
Jaman South Municipal	Bono	Municipal	91.4	7
Banda District	Bono	District	91.3	8
Dormaa East District	Bono	District	91.0	9
Berekum East Municipal	Bono	Municipal	83.2	10
Dormaa Central Municipal	Bono	Municipal	81.0	11
Dormaa West District	Bono	District	76.7	12
Bono East				
Pru East District	Bono East	District	97.3	1
Nkoranza South Municipal	Bono East	Municipal	95.0	2
Atebubu-Amantin Municipal	Bono East	Municipal	93.3	3
Techiman North District	Bono East	District	92.6	4
Kintampo North Municipal	Bono East	Municipal	90.0	5
Sene West District	Bono East	District	89.8	6
Sene East District	Bono East	District	86.0	7
Pru West District	Bono East	District	82.0	8
Kintampo South District	Bono East	District	80.4	9
Techiman South Municipal	Bono East	Municipal	79.0	10
Nkoranza North District	Bono East	District	71.4	11
Central				
Gomoa Central Municipal	Central	Municipal	98.0	1
Gomoa East District	Central	District	98.0	1

Name	Region	Description	Score	Ranking
Mfantsiman Municipal	Central	Municipal	91.9	3
Abura/Asebu/Kwamankese District	Central	District	91.9	3
Upper Denkyira West District	Central	District	91.1	5
Gomoa West District	Central	District	91.0	6
Assin Fosu Municipal	Central	Municipal	90.2	7
Agona East District	Central	District	89.9	8
Asikuma/Odoben/Brakwa District	Central	District	88.3	9
Effutu Municipal	Central	Municipal	87.7	10
Twifo Heman Lower Denkyira District	Central	District	86.4	11
Twifo Ati-Morkwa District	Central	District	86.2	12
Ekumfi District	Central	District	85.0	13
Cape Coast Metropolitan	Central	Metropolitan	84.0	14
Awutu Senya District	Central	District	84.0	14
Komenda/Edina/Eguafo/ Abirem Municipal	Central	Municipal	84.0	14
Upper Dekyira East Municipal	Central	Municipal	83.2	17
Agona West Municipal	Central	Municipal	80.8	18
Awutu Senya East Municipal	Central	Municipal	80.7	19
Assin South District	Central	District	79.5	20
Assin North Municipal	Central	Municipal	77.5	21
Ajumako/Enyan/Essiam District	Central	District	77.1	22
Eastern				
Birim North District	Eastern	District	98.5	1
Atiwa West District	Eastern	District	98.3	2
New Juaben North Municipal District	Eastern	Municipal	93.0	3
Okere District	Eastern	District	92.4	4
Nsawam Adoagyiri Municipal	Eastern	Municipal	90.9	5
Kwahu West Municipal	Eastern	Municipal	90.8	6
Akyemansa District	Eastern	District	90.1	7
Suhum Municipal	Eastern	Municipal	90.0	8
Kwahu South District	Eastern	District	89.0	9
Upper West Akim District	Eastern	District	89.0	9
Fanteakwa North District	Eastern	District	88.5	11
Kwahu East District	Eastern	District	87.2	12
Abuakwa North Municipal	Eastern	Municipal	86.8	13
Upper Manya Krobo District	Eastern	District	86.0	14
Fanteakwa South District	Eastern	District	85.0	15
West Akim Municipal	Eastern	Municipal	85.0	15
Kwahu Afram Plains South District	Eastern	District	85.0	15
Achiase District	Eastern	District	84.3	18
Asene-Manso-Akroso District	Eastern	District	84.0	19

Name	Region	Description	Score	Ranking
Asuogyaman District	Eastern	District	82.6	20
Atiwa East District	Eastern	District	81.5	21
Akuapim North Municipal District	Eastern	Municipal	81.5	22
Birim Central Municipal	Eastern	Municipal	81.0	23
Kwaebibirem Municipal	Eastern	Municipal	81.0	23
Akuapim South Municipal	Eastern	Municipal	76.6	25
Yilo Krobo Municipal	Eastern	Municipal	76.0	26
Denkyembour District	Eastern	District	71.8	27
Birim South District	Eastern	District	70.0	28
Abuakwa South Municipal	Eastern	Municipal	69.0	29
Ayensuano District	Eastern	District	66.7	30
New Juaben South Municipal	Eastern	Municipal	61.7	31
Kwahu Afram Plains North District	Eastern	District	56.4	32
Lower Manya Krobo District	Eastern	District	51.0	33
Greater Accra				
Ayawaso West Municipal	Greater Accra	Municipal	100.0	1
Ablekuma Central Municipal	Greater Accra	Municipal	99.0	2
Ningo-Prampram District	Greater Accra	District	98.0	3
Ablekuma North Municipal	Greater Accra	Municipal	97.6	4
La Nkwantanang-Madina Municipal	Greater Accra	Municipal	96.6	5
Okaikwei North Municipal	Greater Accra	Municipal	96.3	6
Adentan Municipal	Greater Accra	Municipal	96.1	7
La Dade-Kotopon Municipal	Greater Accra	Municipal	96.0	8
Ga North Municipal	Greater Accra	Municipal	95.7	9
Ga Central Municipal	Greater Accra	Municipal	95.0	10
Tema Metropolitan	Greater Accra	Metropolitan	95.0	10
Ledzekuku Municipal	Greater Accra	Municipal	94.8	12
Weija-Gbawe Municipal	Greater Accra	Municipal	93.7	13
Ga West Municipal	Greater Accra	Municipal	93.0	14
Ayawaso North Municipal	Greater Accra	Municipal	93.0	14
Ablekuma West Municipal	Greater Accra	Municipal	92.0	16
Ada West District	Greater Accra	District	91.6	17
Ga East Municipal	Greater Accra	Municipal	91.4	18
Korle-Klottey Municipal	Greater Accra	Municipal	91.3	19
Ayawaso East District	Greater Accra	District	91.0	20
Shai-Osudoku District	Greater Accra	District	91.0	20
Kpone-Katamanso Municipal	Greater Accra	Municipal	90.0	22
Ada East District	Greater Accra	District	90.0	22
Accra Metropolitan	Greater Accra	Metropolitan	90.0	22
Ga South Municipal	Greater Accra	Municipal	90.0	22

Name	Region	Description	Score	Ranking
Ayawaso Central Municipal	Greater Accra	Municipal	89.7	26
Ashaiman Municipal	Greater Accra	Municipal	82.1	27
Krowor Municipal	Greater Accra	Municipal	80.0	28
Tema West Municipal	Greater Accra	Municipal	80.0	28
North East				
West Mamprusi Municipal	North East	Municipal	91.0	1
Bunkpurugu-Nakpanduri District	North East	District	90.0	2
Chereponi District	North East	District	89.4	3
East Mamprusi Municipal	North East	Municipal	81.1	4
Yunyoo-Nansuan District	North East	District	75.0	5
Mamprugu-Moagduri District	North East	District	71.6	6
Northern				
Saboba District	Northern	District	100.0	1
Kpandai District	Northern	District	98.0	2
Kumbungu District	Northern	District	96.0	3
Sagnerigu Municipal	Northern	Municipal	96.0	3
Yendi Municipal	Northern	Municipal	93.6	5
Karaga District	Northern	District	91.0	6
Nanumba South District	Northern	District	89.0	7
Gushiegu Municipal	Northern	Municipal	87.2	8
Mion District	Northern	District	87.0	9
Tamale Metropolitan	Northern	Metropolitan	85.5	10
Nanumba North Municipal	Northern	Municipal	85.0	11
Tolon District	Northern	District	84.7	12
Zabzugu District	Northern	District	80.0	13
Nanton District	Northern	District	75.0	14
Tatale-Sanguli District	Northern	District	70.0	15
Savelugu Municipal	Northern	Municipal	0.0	16
Oti				
Biakoye Nkonya District	Oti	District	95.0	1
Krachi East Municipal	Oti	Municipal	86.0	2
Nkwanta South Municipal	Oti	Municipal	85.6	3
Nkwanta North District	Oti	District	83.5	4
Krachi West District	Oti	District	75.0	5
Jasikan District	Oti	District	74.0	6
Krachi Nchumuru District	Oti	District	73.0	7
Kadjebi District	Oti	District	57.0	8
Savannah				
Central Gonja District	Savannah	District	95.0	1
North Gonja District	Savannah	District	92.1	2

Name	Region	Description	Score	Ranking
Sawla-Tuna-Kalba District	Savannah	District	90.7	3
Bole District	Savannah	District	85.0	4
West Gonja Municipal	Savannah	Municipal	83.5	5
North-East Gonja District	Savannah	District	75.0	6
East Gonja Municipal	Savannah	Municipal	65.0	7
Upper East				
Talensi District	Upper East	District	97.0	1
Bawku West District	Upper East	District	95.3	2
Builsa North District	Upper East	District	95.0	3
Bolgatanga Municipal	Upper East	Municipal	94.2	4
Garu District	Upper East	District	91.4	5
Kassena Nankana Municipal	Upper East	Municipal	91.2	6
Binduri District	Upper East	District	91.0	7
Bongo District	Upper East	District	89.5	8
Bolgatanga East District	Upper East	District	87.9	9
Nabdam District	Upper East	District	84.0	10
Bawku Municipal	Upper East	Municipal	83.9	11
Kassena Nankana West District	Upper East	District	82.0	12
Pusiga District	Upper East	District	81.7	13
Tempane District	Upper East	District	81.1	14
Builsa South District	Upper East	District	80.0	15
Upper West				
Wa Municipal	Upper West	Municipal	95.0	1
Sissala West District	Upper West	District	91.0	2
Daffiama-Bussie-Issa District	Upper West	District	89.9	3
Nandom Municipal	Upper West	Municipal	89.0	4
Wa East District	Upper West	District	87.5	5
Wa West District	Upper West	District	83.6	6
Sissala East Municipal	Upper West	Municipal	82.0	7
Lambussie District	Upper West	District	81.0	8
Nadowli-Kaleo District	Upper West	District	79.1	9
Lawra Municipal	Upper West	Municipal	77.0	10
Jirapa Municipal	Upper West	Municipal	72.4	11
Volta				
Ho Municipal	Volta	Municipal	97.0	1
Agortime Ziope District	Volta	District	96.0	2
Kpando Municipal	Volta	Municipal	94.0	3
Ho West District	Volta	District	92.5	4
Hohoe Municipal	Volta	Municipal	92.3	5
South Tongu District	Volta	District	92.0	6

Name	Region	Description	Score	Ranking
Central Tongu District	Volta	District	90.0	7
North Tongu District	Volta	District	90.0	7
Ketu North Municipal	Volta	Municipal	89.0	9
Adaklu District	Volta	District	87.9	10
Akatsi North District	Volta	District	82.8	11
Afadzato South District	Volta	District	82.6	12
Keta Municipal	Volta	Municipal	80.0	13
Ketu South Municipal	Volta	Municipal	80.0	13
Anloga District	Volta	District	79.6	15
South Dayi District	Volta	District	75.0	16
Akatsi South District	Volta	District	74.0	17
North Dayi District	Volta	District	57.0	18
Western				
Wassa Amenfi West Municipal	Western	Municipal	98.2	1
Ellembele District	Western	District	95.9	2
Nzema East Municipal	Western	Municipal	90.1	3
Ahanta West Municipal	Western	Municipal	87.9	4
Amenfi Central District	Western	District	85.7	5
Effia/Kwesimintsim Municipal	Western	Municipal	84.8	6
Prestea-Huni Valley Municipal	Western	Municipal	84.0	7
Shama District	Western	District	82.7	8
Tarkwa-Nsuaem Municipal	Western	Municipal	82.6	9
Wassa East District	Western	District	81.0	10
Jomoro Municipal	Western	Municipal	81.0	10
Wassa Amenfi East Municipal	Western	Municipal	79.0	12
Sekondi-Takoradi Metropolitan	Western	Metropolitan	73.6	13
Mpohor District	Western	District	72.6	14
Western North				
Bodi District	Western North	District	98.8	1
Aowin Municipal	Western North	Municipal	91.0	2
Sefwi Akontombra District	Western North	District	91.0	2
Bibiani-Ahwiaso-Bekwai Municipal	Western North	Municipal	90.0	4
Juaboso District	Western North	District	86.0	5
Sefwi-Wiawso Municipal	Western North	Municipal	80.0	6
Suaman District	Western North	District	79.2	7
Bia East District	Western North	District	74.0	8
Bia West District	Western North	District	71.8	9

Table A11: Water and Sanitation

Name	Region	Description	Score	Ranking
Ahafo				
Asunafo North Municipal	Ahafo	Municipal	79.1	1
Asutifi North District	Ahafo	District	77.8	2
Asunafo South District	Ahafo	District	76.6	3
Asutifi South District	Ahafo	District	73.1	4
Tano South Municipal	Ahafo	Municipal	71.8	5
Tano North Municipal	Ahafo	Municipal	69.4	6
Ashanti				
Asokwa Municipal	Ashanti	Municipal	88.5	1
Sekyere South District	Ashanti	District	86.2	2
Kwadaso Municipal	Ashanti	Municipal	85.4	3
Asante Akim North District	Ashanti	District	85.3	4
Atwima Mponua District	Ashanti	District	84.0	5
Amansie West District	Ashanti	District	84.0	6
Kwabre East Municipal	Ashanti	Municipal	83.4	7
Adansi Asokwa District	Ashanti	District	83.4	8
Atwima Nwabiagya Municipal	Ashanti	Municipal	82.6	9
Ahafo Ano South-West District	Ashanti	District	82.1	10
Bekwai Asante Municipal	Ashanti	Municipal	81.2	11
Asante Akim Central Municipal	Ashanti	Municipal	80.9	12
Asokore Mampong Municipal	Ashanti	Municipal	80.9	13
Kumasi Metropolitan	Ashanti	Metropolitan	80.5	14
Sekyere Central District	Ashanti	District	79.1	15
Afigya-Kwabre North District	Ashanti	District	79.0	16
Adansi North District	Ashanti	District	76.6	17
Oforikrom Municipal	Ashanti	Municipal	75.1	18
Ahafo Ano South East District	Ashanti	District	74.7	19
Offinso North District	Ashanti	District	74.6	20
Offinso South Municipal	Ashanti	Municipal	73.1	21
Ahafo Ano North Municipal	Ashanti	Municipal	72.8	22
Obuasi Municipal	Ashanti	Municipal	71.5	23
Ejisu Municipal	Ashanti	Municipal	71.2	24
Suame Municipal	Ashanti	Municipal	70.8	25
Asante Akim South Municipal	Ashanti	Municipal	70.8	26
Obuasi East District	Ashanti	District	70.8	27
Ejura Sekyedumase District	Ashanti	District	70.6	28
Atwima Kwanwoma District	Ashanti	District	69.9	29
Sekyere Kumawu District	Ashanti	District	68.4	30
Amansie South District	Ashanti	District	68.2	31

Name	Region	Description	Score	Ranking
Amansie Central District	Ashanti	District	67.8	32
Sekyere East District	Ashanti	District	67.2	33
Juaben Municipal	Ashanti	Municipal	66.6	34
Old Tafo Municipal	Ashanti	Municipal	66.1	35
Afigya Kwabre South District	Ashanti	District	64.1	36
Bosome Freho District	Ashanti	District	63.0	37
Bosomtwe District	Ashanti	District	62.3	38
Adansi South District	Ashanti	District	57.7	39
Akrofuom District	Ashanti	District	54.2	40
Mampong Municipal	Ashanti	Municipal	52.0	41
Atwima Nwabiagya North District	Ashanti	District	45.4	42
Sekyere Afram Plains District	Ashanti	District	22.5	43
Bono				
Berekum West District	Bono	District	86.6	1
Dormaa Central Municipal	Bono	Municipal	86.3	2
Sunyani West Municipal	Bono	Municipal	86.2	3
Jaman North District	Bono	District	85.2	4
Dormaa East District	Bono	District	80.5	5
Berekum East Municipal	Bono	Municipal	80.0	6
Banda District	Bono	District	77.7	7
Sunyani Municipal	Bono	Municipal	76.4	8
Wenchi Municipal	Bono	Municipal	71.4	9
Jaman South Municipal	Bono	Municipal	63.0	10
Tain District	Bono	District	46.9	11
Dormaa West District	Bono	District	45.5	12
Bono East				
Kintampo North Municipal	Bono East	Municipal	87.0	1
Techiman South Municipal	Bono East	Municipal	83.8	2
Nkoranza South Municipal	Bono East	Municipal	80.2	3
Nkoranza North District	Bono East	District	79.7	4
Pru West District	Bono East	District	78.9	5
Techiman North District	Bono East	District	74.9	6
Sene West District	Bono East	District	63.4	7
Atebubu-Amantin Municipal	Bono East	Municipal	60.0	8
Kintampo South District	Bono East	District	53.0	9
Pru East District	Bono East	District	39.8	10
Sene East District	Bono East	District	32.2	11
Central				
Agona East District	Central	District	91.7	1
Agona West Municipal	Central	Municipal	90.1	2

Name	Region	Description	Score	Ranking
Abura/Asebu/Kwamankese District	Central	District	89.8	3
Assin South District	Central	District	89.2	4
Twifo Ati-Morkwa District	Central	District	86.8	5
Assin Fosu Municipal	Central	Municipal	86.7	6
Komenda/Edina/Eguafo/ Abirem Municipal	Central	Municipal	85.7	7
Cape Coast Metropolitan	Central	Metropolitan	84.8	8
Gomoa West District	Central	District	84.5	9
Asikuma/Odoben/Brakwa District	Central	District	83.7	10
Gomoa Central Municipal	Central	Municipal	83.6	11
Ajumako/Enyan/Essiam District	Central	District	81.5	12
Gomoa East District	Central	District	80.5	13
Awutu Senya District	Central	District	79.5	14
Effutu Municipal	Central	Municipal	78.9	15
Twifo Heman Lower Denkyira District	Central	District	77.3	16
Mfantsiman Municipal	Central	Municipal	75.5	17
Assin North Municipal	Central	Municipal	72.7	18
Awutu Senya East Municipal	Central	Municipal	70.2	19
Ekumfi District	Central	District	70.1	20
Upper Dekyira East Municipal	Central	Municipal	68.6	21
Upper Denkyira West District	Central	District	63.6	22
Eastern				
Birim North District	Eastern	District	91.0	1
Akyemansa District	Eastern	District	89.6	2
Okere District	Eastern	District	88.1	3
Kwahu West Municipal	Eastern	Municipal	87.9	4
Asuogyaman District	Eastern	District	86.6	5
Akuapim North Municipal District	Eastern	Municipal	86.5	6
Kwaebibirem Municipal	Eastern	Municipal	85.9	7
Yilo Krobo Municipal	Eastern	Municipal	85.3	8
Upper Manya Krobo District	Eastern	District	84.7	9
Abuakwa South Municipal	Eastern	Municipal	83.1	10
Fanteakwa North District	Eastern	District	82.8	11
Nsawam Adoagyiri Municipal	Eastern	Municipal	82.5	12
Fanteakwa South District	Eastern	District	80.7	13
Birim South District	Eastern	District	80.5	14
Lower Manya Krobo District	Eastern	District	78.6	15
Ayensuano District	Eastern	District	78.2	16
Atiwa West District	Eastern	District	77.9	17
New Juaben South Municipal	Eastern	Municipal	76.8	18
Kwahu East District	Eastern	District	76.6	19

Name	Region	Description	Score	Ranking
Kwahu Afram Plains North District	Eastern	District	76.5	20
Suhum Municipal	Eastern	Municipal	75.2	21
Denkyembour District	Eastern	District	75.2	22
New Juaben North Municipal District	Eastern	Municipal	75.0	23
Asene-Manso-Akroso District	Eastern	District	74.7	24
Kwahu South District	Eastern	District	73.3	25
Abuakwa North Municipal	Eastern	Municipal	73.3	26
Achiase District	Eastern	District	69.3	27
Akuapim South Municipal	Eastern	Municipal	69.3	28
Birim Central Municipal	Eastern	Municipal	66.7	29
Upper West Akim District	Eastern	District	66.6	30
Kwahu Afram Plains South District	Eastern	District	64.9	31
West Akim Municipal	Eastern	Municipal	64.4	32
Atiwa East District	Eastern	District	60.4	33
Greater Accra				
Adentan Municipal	Greater Accra	Municipal	94.5	1
La Nkwantanang-Madina Municipal	Greater Accra	Municipal	93.0	2
Tema Metropolitan	Greater Accra	Metropolitan	92.5	3
Ablekuma North Municipal	Greater Accra	Municipal	91.7	4
Ayawaso West Municipal	Greater Accra	Municipal	90.4	5
La Dade-Kotopon Municipal	Greater Accra	Municipal	90.4	6
Ga Central Municipal	Greater Accra	Municipal	87.4	7
Ada East District	Greater Accra	District	87.3	8
Ashaiman Municipal	Greater Accra	Municipal	86.3	9
Weija-Gbawe Municipal	Greater Accra	Municipal	85.2	10
Ga North Municipal	Greater Accra	Municipal	83.8	11
Ayawaso East District	Greater Accra	District	83.8	12
Ablekuma Central Municipal	Greater Accra	Municipal	80.8	13
Shai-Osudoku District	Greater Accra	District	80.4	14
Tema West Municipal	Greater Accra	Municipal	79.9	15
Krowor Municipal	Greater Accra	Municipal	79.5	16
Korle-Klottey Municipal	Greater Accra	Municipal	79.0	17
Ayawaso Central Municipal	Greater Accra	Municipal	78.2	18
Ada West District	Greater Accra	District	78.1	19
Accra Metropolitan	Greater Accra	Metropolitan	78.0	20
Kpone-Katamanso Municipal	Greater Accra	Municipal	77.6	21
Ledzekuku Municipal	Greater Accra	Municipal	77.0	22
Ablekuma West Municipal	Greater Accra	Municipal	76.7	23
Ga West Municipal	Greater Accra	Municipal	76.5	24
Ningo-Prampram District	Greater Accra	District	76.3	25

Name	Region	Description	Score	Ranking
Okaikwei North Municipal	Greater Accra	Municipal	71.8	26
Ayawaso North Municipal	Greater Accra	Municipal	70.6	27
Ga East Municipal	Greater Accra	Municipal	70.3	28
Ga South Municipal	Greater Accra	Municipal	47.7	29
North East				
West Mamprusi Municipal	North East	Municipal	81.9	1
East Mamprusi Municipal	North East	Municipal	64.6	2
Bunkpurugu-Nakpanduri District	North East	District	58.2	3
Yunyoo-Nansuan District	North East	District	51.0	4
Mamprugu-Moagduri District	North East	District	41.0	5
Chereponi District	North East	District	21.3	6
Northern				
Yendi Municipal	Northern	Municipal	83.3	1
Nanton District	Northern	District	80.6	2
Tatale-Sanguli District	Northern	District	74.7	3
Saboba District	Northern	District	73.7	4
Savelugu Municipal	Northern	Municipal	72.2	5
Tamale Metropolitan	Northern	Metropolitan	71.8	6
Sagnerigu Municipal	Northern	Municipal	68.2	7
Tolon District	Northern	District	65.2	8
Nanumba South District	Northern	District	65.0	9
Gushiegu Municipal	Northern	Municipal	61.6	10
Kpandai District	Northern	District	61.4	11
Nanumba North Municipal	Northern	Municipal	60.5	12
Zabzugu District	Northern	District	57.6	13
Kumbungu District	Northern	District	39.3	14
Mion District	Northern	District	37.7	15
Karaga District	Northern	District	25.3	16
Oti				
Jasikan District	Oti	District	87.0	1
Biakoye Nkonya District	Oti	District	78.7	2
Nkwanta South Municipal	Oti	Municipal	77.6	3
Krachi East Municipal	Oti	Municipal	77.0	4
Kadjebi District	Oti	District	69.3	5
Krachi West District	Oti	District	64.2	6
Krachi Nchumuru District	Oti	District	62.1	7
Nkwanta North District	Oti	District	60.6	8
Savannah				
North Gonja District	Savannah	District	74.7	1
East Gonja Municipal	Savannah	Municipal	73.3	2

Name	Region	Description	Score	Ranking
West Gonja Municipal	Savannah	Municipal	72.6	3
North-East Gonja District	Savannah	District	70.9	4
Sawla-Tuna-Kalba District	Savannah	District	70.2	5
Central Gonja District	Savannah	District	63.9	6
Bole District	Savannah	District	62.3	7
Upper East				
Bawku West District	Upper East	District	83.4	1
Bolgatanga East District	Upper East	District	82.1	2
Builsa North District	Upper East	District	81.2	3
Bongo District	Upper East	District	80.1	4
Talensi District	Upper East	District	79.6	5
Kassena Nankana West District	Upper East	District	78.7	6
Garu District	Upper East	District	78.3	7
Bawku Municipal	Upper East	Municipal	76.6	8
Kassena Nankana Municipal	Upper East	Municipal	73.3	9
Bolgatanga Municipal	Upper East	Municipal	72.3	10
Pusiga District	Upper East	District	71.5	11
Tempane District	Upper East	District	67.8	12
Builsa South District	Upper East	District	65.4	13
Binduri District	Upper East	District	63.2	14
Nabdam District	Upper East	District	55.6	15
Upper West				
Sissala East Municipal	Upper West	Municipal	90.0	1
Sissala West District	Upper West	District	88.4	2
Nadowli-Kaleo District	Upper West	District	84.9	3
Lambussie District	Upper West	District	84.1	4
Jirapa Municipal	Upper West	Municipal	82.9	5
Lawra Municipal	Upper West	Municipal	78.4	6
Wa Municipal	Upper West	Municipal	76.6	7
Nandom Municipal	Upper West	Municipal	76.3	8
Wa West District	Upper West	District	74.0	9
Wa East District	Upper West	District	31.1	10
Daffiama-Bussie-Issa District	Upper West	District	28.9	11
Volta				
Ho Municipal	Volta	Municipal	90.4	1
Keta Municipal	Volta	Municipal	90.1	2
Afadzato South District	Volta	District	88.7	3
Hohoe Municipal	Volta	Municipal	86.5	4
South Tongu District	Volta	District	85.2	5
Anloga District	Volta	District	82.5	6

Name	Region	Description	Score	Ranking
Kpando Municipal	Volta	Municipal	82.4	7
Ho West District	Volta	District	82.0	8
Akatsi South District	Volta	District	81.5	9
Adaklu District	Volta	District	79.6	10
Ketu North Municipal	Volta	Municipal	78.8	11
Ketu South Municipal	Volta	Municipal	77.0	12
North Tongu District	Volta	District	76.6	13
Agortime Ziope District	Volta	District	72.2	14
Central Tongu District	Volta	District	72.0	15
North Dayi District	Volta	District	69.4	16
South Dayi District	Volta	District	64.7	17
Akatsi North District	Volta	District	59.6	18
Western				
Tarkwa-Nsuaem Municipal	Western	Municipal	86.6	1
Sekondi-Takoradi Metropolitan	Western	Metropolitan	86.5	2
Wassa East District	Western	District	81.7	3
Jomoro Municipal	Western	Municipal	81.5	4
Nzema East Municipal	Western	Municipal	81.4	5
Wassa Amenfi West Municipal	Western	Municipal	79.8	6
Ahanta West Municipal	Western	Municipal	77.8	7
Effia/Kwesimintsim Municipal	Western	Municipal	76.6	8
Ellembele District	Western	District	72.5	9
Shama District	Western	District	68.1	10
Prestea-Huni Valley Municipal	Western	Municipal	66.8	11
Wassa Amenfi East Municipal	Western	Municipal	62.2	12
Mpohor District	Western	District	61.7	13
Amenfi Central District	Western	District	48.8	14
Western North				
Suaman District	Western North	District	92.2	1
Sefwi Akontombra District	Western North	District	83.3	2
Sefwi-Wiawso Municipal	Western North	Municipal	80.2	3
Bibiani-Ahwiaso-Bekwai Municipal	Western North	Municipal	75.8	4
Aowin Municipal	Western North	Municipal	74.6	5
Bia West District	Western North	District	72.2	6
Bia East District	Western North	District	72.0	7
Juaboso District	Western North	District	70.9	8
Bodi District	Western North	District	66.7	9

Table A12: ICT

Name	Region	Description	Score	Ranking
Ahafo				
Asutifi North District	Ahafo	District	45.7	1
Tano South Municipal	Ahafo	Municipal	37.5	2
Asunafo North Municipal	Ahafo	Municipal	21.9	3
Tano North Municipal	Ahafo	Municipal	19.6	4
Asunafo South District	Ahafo	District	19.2	5
Asutifi South District	Ahafo	District	17.8	6
Ashanti				
Suame Municipal	Ashanti	Municipal	78.9	1
Asokwa Municipal	Ashanti	Municipal	76.0	2
Oforikrom Municipal	Ashanti	Municipal	71.7	3
Old Tafo Municipal	Ashanti	Municipal	69.7	4
Kwadaso Municipal	Ashanti	Municipal	66.1	5
Kumasi Metropolitan	Ashanti	Metropolitan	65.0	6
Offinso South Municipal	Ashanti	Municipal	64.3	7
Bosome Freho District	Ashanti	District	56.2	8
Adansi Asokwa District	Ashanti	District	52.3	9
Atwima Kwanwoma District	Ashanti	District	45.4	10
Ejisu Municipal	Ashanti	Municipal	45.1	11
Atwima Nwabiagya Municipal	Ashanti	Municipal	43.8	12
Adansi North District	Ashanti	District	43.8	13
Obuasi Municipal	Ashanti	Municipal	42.7	14
Afigya-Kwabre North District	Ashanti	District	42.6	15
Kwabre East Municipal	Ashanti	Municipal	40.9	16
Obuasi East District	Ashanti	District	40.2	17
Asokore Mampong Municipal	Ashanti	Municipal	38.4	18
Amansie West District	Ashanti	District	37.1	19
Adansi South District	Ashanti	District	36.6	20
Afigya Kwabre South District	Ashanti	District	36.5	21
Sekyere Central District	Ashanti	District	35.3	22
Bekwai Asante Municipal	Ashanti	Municipal	35.0	23
Sekyere South District	Ashanti	District	34.6	24
Asante Akim Central Municipal	Ashanti	Municipal	33.1	25
Amansie South District	Ashanti	District	32.3	26
Bosomtwe District	Ashanti	District	31.3	27
Asante Akim North District	Ashanti	District	31.1	28
Ahafo Ano South East District	Ashanti	District	29.9	29
Asante Akim South Municipal	Ashanti	Municipal	29.6	30
Ejura Sekyedumase District	Ashanti	District	25.4	31

Name	Region	Description	Score	Ranking
Sekyere East District	Ashanti	District	24.8	32
Sekyere Kumawu District	Ashanti	District	24.4	33
Mampong Municipal	Ashanti	Municipal	24.4	34
Juaben Municipal	Ashanti	Municipal	24.3	35
Akrofuom District	Ashanti	District	22.2	36
Atwima Nwabiagya North District	Ashanti	District	21.9	37
Ahafo Ano South-West District	Ashanti	District	18.8	38
Amansie Central District	Ashanti	District	18.1	39
Atwima Mponua District	Ashanti	District	18.1	40
Offinso North District	Ashanti	District	18.0	41
Ahafo Ano North Municipal	Ashanti	Municipal	17.1	42
Sekyere Afram Plains District	Ashanti	District	10.0	43
Bono				
Sunyani Municipal	Bono	Municipal	44.7	1
Berekum East Municipal	Bono	Municipal	34.2	2
Wenchi Municipal	Bono	Municipal	30.9	3
Berekum West District	Bono	District	28.8	4
Dormaa Central Municipal	Bono	Municipal	22.9	5
Dormaa East District	Bono	District	21.8	6
Jaman North District	Bono	District	21.7	7
Sunyani West Municipal	Bono	Municipal	21.0	8
Tain District	Bono	District	13.7	9
Jaman South Municipal	Bono	Municipal	12.7	10
Dormaa West District	Bono	District	10.6	11
Banda District	Bono	District	9.2	12
Bono East				
Nkoranza North District	Bono East	District	39.6	1
Nkoranza South Municipal	Bono East	Municipal	36.6	2
Techiman South Municipal	Bono East	Municipal	23.6	3
Techiman North District	Bono East	District	21.0	4
Atebubu-Amantin Municipal	Bono East	Municipal	16.0	5
Sene West District	Bono East	District	12.4	6
Kintampo North Municipal	Bono East	Municipal	11.6	7
Pru West District	Bono East	District	9.1	8
Kintampo South District	Bono East	District	8.0	9
Pru East District	Bono East	District	6.4	10
Sene East District	Bono East	District	1.6	11
Central				
Gomoa East District	Central	District	70.4	1
Awutu Senya East Municipal	Central	Municipal	65.8	2

Name	Region	Description	Score	Ranking
Gomoa Central Municipal	Central	Municipal	60.0	3
Awutu Senya District	Central	District	50.9	4
Assin Fosu Municipal	Central	Municipal	50.8	5
Gomoa West District	Central	District	49.3	6
Effutu Municipal	Central	Municipal	48.1	7
Komenda/Edina/Eguafo/ Abirem Municipal	Central	Municipal	43.1	8
Cape Coast Metropolitan	Central	Metropolitan	41.9	9
Abura/Asebu/Kwamankese District	Central	District	36.1	10
Mfantsiman Municipal	Central	Municipal	35.8	11
Assin South District	Central	District	34.9	12
Agona West Municipal	Central	Municipal	34.8	13
Assin North Municipal	Central	Municipal	34.0	14
Asikuma/Odoben/Brakwa District	Central	District	30.0	15
Upper Dekyira East Municipal	Central	Municipal	27.0	16
Ajumako/Enyan/Essiam District	Central	District	21.0	17
Agona East District	Central	District	19.4	18
Ekumfi District	Central	District	19.2	19
Twifo Heman Lower Denkyira District	Central	District	16.9	20
Twifo Ati-Morkwa District	Central	District	15.1	21
Upper Denkyira West District	Central	District	14.0	22
Eastern				
Birim North District	Eastern	District	69.0	1
New Juaben North Municipal District	Eastern	Municipal	60.7	2
New Juaben South Municipal	Eastern	Municipal	51.8	3
Abuakwa North Municipal	Eastern	Municipal	51.1	4
Akuapim North Municipal District	Eastern	Municipal	49.1	5
Asuogyaman District	Eastern	District	44.5	6
Lower Manya Krobo District	Eastern	District	42.0	7
Kwahu West Municipal	Eastern	Municipal	41.8	8
Nsawam Adoagyiri Municipal	Eastern	Municipal	38.6	9
Akyemansa District	Eastern	District	37.8	10
Birim South District	Eastern	District	37.0	11
Kwahu East District	Eastern	District	36.9	12
Okere District	Eastern	District	35.1	13
Suhum Municipal	Eastern	Municipal	34.5	14
Denkyembour District	Eastern	District	32.8	15
West Akim Municipal	Eastern	Municipal	30.4	16
Kwahu South District	Eastern	District	30.0	17
Atiwa West District	Eastern	District	29.0	18
Kwaebibirem Municipal	Eastern	Municipal	27.0	19

Name	Region	Description	Score	Ranking
Yilo Krobo Municipal	Eastern	Municipal	26.5	20
Fanteakwa South District	Eastern	District	23.9	21
Birim Central Municipal	Eastern	Municipal	23.6	22
Abuakwa South Municipal	Eastern	Municipal	22.9	23
Atiwa East District	Eastern	District	22.5	24
Asene-Manso-Akroso District	Eastern	District	22.1	25
Kwahu Afram Plains North District	Eastern	District	22.0	26
Achiase District	Eastern	District	22.0	27
Akuapim South Municipal	Eastern	Municipal	21.4	28
Ayensuano District	Eastern	District	20.9	29
Upper Manya Krobo District	Eastern	District	17.4	30
Fanteakwa North District	Eastern	District	17.1	31
Upper West Akim District	Eastern	District	14.4	32
Kwahu Afram Plains South District	Eastern	District	10.3	33
Greater Accra				
Ablekuma North Municipal	Greater Accra	Municipal	94.7	1
Ayawaso Central Municipal	Greater Accra	Municipal	92.4	2
Ayawaso West Municipal	Greater Accra	Municipal	88.8	3
Weija-Gbawe Municipal	Greater Accra	Municipal	85.9	4
Ga Central Municipal	Greater Accra	Municipal	84.1	5
Adentan Municipal	Greater Accra	Municipal	81.5	6
Ga East Municipal	Greater Accra	Municipal	81.3	7
Ga North Municipal	Greater Accra	Municipal	81.2	8
Tema Metropolitan	Greater Accra	Metropolitan	78.0	9
Ada East District	Greater Accra	District	77.6	10
Ablekuma West Municipal	Greater Accra	Municipal	76.9	11
Tema West Municipal	Greater Accra	Municipal	75.5	12
Okaikwei North Municipal	Greater Accra	Municipal	74.3	13
Ledzekuku Municipal	Greater Accra	Municipal	73.4	14
Krowor Municipal	Greater Accra	Municipal	70.3	15
Accra Metropolitan	Greater Accra	Metropolitan	69.5	16
Ablekuma Central Municipal	Greater Accra	Municipal	67.0	17
Ashaiman Municipal	Greater Accra	Municipal	66.8	18
La Dade-Kotopon Municipal	Greater Accra	Municipal	57.6	19
Korle-Klottey Municipal	Greater Accra	Municipal	57.6	20
Ningo-Prampram District	Greater Accra	District	56.6	21
Kpone-Katamanso Municipal	Greater Accra	Municipal	56.0	22
La Nkwantanang-Madina Municipal	Greater Accra	Municipal	56.0	23
Ayawaso East District	Greater Accra	District	54.4	24
Shai-Osudoku District	Greater Accra	District	53.6	25

Name	Region	Description	Score	Ranking
Ayawaso North Municipal	Greater Accra	Municipal	52.7	26
Ga West Municipal	Greater Accra	Municipal	50.4	27
Ga South Municipal	Greater Accra	Municipal	43.2	28
Ada West District	Greater Accra	District	34.7	29
North East				
Bunkpurugu-Nakpanduri District	North East	District	6.8	1
Mamprugu-Moagduri District	North East	District	4.9	2
West Mamprusi Municipal	North East	Municipal	4.5	3
East Mamprusi Municipal	North East	Municipal	3.1	4
Chereponi District	North East	District	2.8	5
Yunyoo-Nansuan District	North East	District	0.4	6
Northern				
Sagnerigu Municipal	Northern	Municipal	26.2	1
Savelugu Municipal	Northern	Municipal	20.5	2
Tamale Metropolitan	Northern	Metropolitan	17.8	3
Tolon District	Northern	District	14.9	4
Saboba District	Northern	District	14.2	5
Kumbungu District	Northern	District	12.8	6
Nanton District	Northern	District	9.0	7
Yendi Municipal	Northern	Municipal	8.9	8
Tatale-Sanguli District	Northern	District	7.8	9
Kpandai District	Northern	District	7.4	10
Karaga District	Northern	District	6.9	11
Nanumba North Municipal	Northern	Municipal	6.9	12
Zabzugu District	Northern	District	5.4	13
Nanumba South District	Northern	District	2.6	14
Gushiegu Municipal	Northern	Municipal	2.1	15
Mion District	Northern	District	0.0	16
Oti				
Jasikan District	Oti	District	28.1	1
Kadjebi District	Oti	District	19.7	2
Biakoye Nkonya District	Oti	District	12.8	3
Krachi East Municipal	Oti	Municipal	9.5	4
Nkwanta South Municipal	Oti	Municipal	7.0	5
Krachi West District	Oti	District	6.0	6
Nkwanta North District	Oti	District	5.1	7
Krachi Nchumuru District	Oti	District	2.9	8
Savannah				
East Gonja Municipal	Savannah	Municipal	14.3	1
Sawla-Tuna-Kalba District	Savannah	District	7.3	2

Name	Region	Description	Score	Ranking
Bole District	Savannah	District	6.3	3
West Gonja Municipal	Savannah	Municipal	5.4	4
Central Gonja District	Savannah	District	5.2	5
North Gonja District	Savannah	District	0.5	6
North-East Gonja District	Savannah	District	0.3	7
Upper East				
Bolgatanga East District	Upper East	District	35.6	1
Bolgatanga Municipal	Upper East	Municipal	31.8	2
Bawku West District	Upper East	District	27.5	3
Kassena Nankana Municipal	Upper East	Municipal	22.1	4
Bawku Municipal	Upper East	Municipal	21.6	5
Builsa South District	Upper East	District	20.9	6
Tempane District	Upper East	District	20.8	7
Garu District	Upper East	District	18.2	8
Builsa North District	Upper East	District	15.9	9
Binduri District	Upper East	District	14.9	10
Bongo District	Upper East	District	13.8	11
Nabdam District	Upper East	District	10.6	12
Kassena Nankana West District	Upper East	District	10.3	13
Talensi District	Upper East	District	8.6	14
Pusiga District	Upper East	District	6.9	15
Upper West				
Sissala West District	Upper West	District	38.9	1
Sissala East Municipal	Upper West	Municipal	31.0	2
Lambussie District	Upper West	District	15.9	3
Wa Municipal	Upper West	Municipal	11.8	4
Jirapa Municipal	Upper West	Municipal	11.7	5
Nandom Municipal	Upper West	Municipal	10.2	6
Lawra Municipal	Upper West	Municipal	7.7	7
Wa East District	Upper West	District	4.5	8
Daffiama-Bussie-Issa District	Upper West	District	3.4	9
Nadowli-Kaleo District	Upper West	District	2.7	10
Wa West District	Upper West	District	1.8	11
Volta				
Ho Municipal	Volta	Municipal	48.2	1
Keta Municipal	Volta	Municipal	44.5	2
Kpando Municipal	Volta	Municipal	43.7	3
Ketu South Municipal	Volta	Municipal	38.5	4
North Dayi District	Volta	District	36.4	5
Ho West District	Volta	District	36.2	6

Name	Region	Description	Score	Ranking
Afadzato South District	Volta	District	35.5	7
South Tongu District	Volta	District	35.4	8
Anloga District	Volta	District	34.8	9
Hohoe Municipal	Volta	Municipal	34.6	10
North Tongu District	Volta	District	31.0	11
Adaklu District	Volta	District	28.7	12
Akatsi South District	Volta	District	26.9	13
Agortime Ziope District	Volta	District	26.1	14
South Dayi District	Volta	District	26.0	15
Ketu North Municipal	Volta	Municipal	17.3	16
Akatsi North District	Volta	District	11.7	17
Central Tongu District	Volta	District	11.3	18
Western				
Effia/Kwesimintsim Municipal	Western	Municipal	70.1	1
Tarkwa-Nsuaem Municipal	Western	Municipal	50.5	2
Shama District	Western	District	46.5	3
Sekondi-Takoradi Metropolitan	Western	Metropolitan	41.0	4
Prestea-Huni Valley Municipal	Western	Municipal	34.6	5
Jomoro Municipal	Western	Municipal	34.5	6
Ahanta West Municipal	Western	Municipal	29.6	7
Wassa East District	Western	District	29.1	8
Wassa Amenfi West Municipal	Western	Municipal	28.2	9
Mpohor District	Western	District	22.9	10
Ellembele District	Western	District	18.4	11
Nzema East Municipal	Western	Municipal	14.5	12
Wassa Amenfi East Municipal	Western	Municipal	12.0	13
Amenfi Central District	Western	District	9.6	14
Western North				
Bibiani-Ahwiaso-Bekwai Municipal	Western North	Municipal	46.3	1
Bia West District	Western North	District	29.9	2
Suaman District	Western North	District	27.4	3
Sefwi Akontombra District	Western North	District	22.3	4
Sefwi-Wiawso Municipal	Western North	Municipal	20.6	5
Bia East District	Western North	District	15.2	6
Juaboso District	Western North	District	12.8	7
Bodi District	Western North	District	11.3	8
Aowin Municipal	Western North	Municipal	10.6	9

## ANNEX III: DISTRICT DLT TOTAL SCORES AND RANKING BY DISTRICT, MUNICIPAL/METROPOLITAN

Table A13: District DLT Total Scores and Ranking

Name	Region	Description	Score	Ranking
District				
Gomoa East District	Central	District	70.3	1
Shai-Osudoku District	Greater Accra	District	67.2	2
Ningo-Prampram District	Greater Accra	District	63.9	3
Atwima Kwanwoma District	Ashanti	District	63.1	4
Birim North District	Eastern	District	62.0	5
Afigya Kwabre South District	Ashanti	District	62.0	6
Ada East District	Greater Accra	District	61.7	7
Awutu Senya District	Central	District	60.7	8
Ejura Sekyedumase District	Ashanti	District	60.3	9
Afigya-Kwabre North District	Ashanti	District	59.1	10
Kumbungu District	Northern	District	58.0	11
Adansi Asokwa District	Ashanti	District	57.8	12
Asante Akim North District	Ashanti	District	56.9	13
Offinso North District	Ashanti	District	56.9	14
Atwima Nwabiagya North District	Ashanti	District	56.5	15
Twifo Ati-Morkwa District	Central	District	56.5	16
Amansie West District	Ashanti	District	56.5	17
Amansie South District	Ashanti	District	55.8	18
Bawku West District	Upper East	District	55.7	19
Gomoa West District	Central	District	55.7	20
Sissala West District	Upper West	District	55.4	21
Suaman District	Western North	District	55.3	22
Adansi North District	Ashanti	District	55.3	23
Abura/Asebu/Kwamankese District	Central	District	54.8	24
Adansi South District	Ashanti	District	54.7	25
South Tongu District	Volta	District	54.7	26
Agortime Ziope District	Volta	District	54.6	27
Bolgatanga East District	Upper East	District	54.0	28
Ayawaso East District	Greater Accra	District	54.0	29
Bosome Freho District	Ashanti	District	53.7	30
Bosomtwe District	Ashanti	District	53.5	31
Sekyere South District	Ashanti	District	53.5	32
Shama District	Western	District	53.3	33
Jaman North District	Bono	District	53.3	34

Name	Region	Description	Score	Ranking
Agona East District	Central	District	53.1	35
Obuasi East District	Ashanti	District	52.8	36
Bia East District	Western North	District	52.7	37
Asikuma/Odoben/Brakwa District	Central	District	52.7	38
Assin South District	Central	District	52.6	39
Asutifi North District	Ahafo	District	52.5	40
North Tongu District	Volta	District	52.3	41
Okere District	Eastern	District	52.2	42
Dormaa East District	Bono	District	51.9	43
Bongo District	Upper East	District	51.8	44
Asuogyaman District	Eastern	District	51.4	45
Techiman North District	Bono East	District	51.4	46
Ellembele District	Western	District	51.3	47
Garu District	Upper East	District	51.3	48
Juaboso District	Western North	District	51.1	49
Tolon District	Northern	District	51.0	50
Kwahu South District	Eastern	District	50.9	51
Atiwa West District	Eastern	District	50.8	52
Ho West District	Volta	District	50.8	53
Wassa East District	Western	District	50.7	54
Saboba District	Northern	District	50.6	55
Ahafo Ano South-West District	Ashanti	District	50.5	56
Ahafo Ano South East District	Ashanti	District	50.3	57
Akyemansa District	Eastern	District	50.1	58
Ada West District	Greater Accra	District	50.1	59
Biakoye Nkonya District	Oti	District	49.9	60
Sekyere East District	Ashanti	District	49.7	61
Berekum West District	Bono	District	49.7	62
Upper Denkyira West District	Central	District	49.1	63
Bole District	Savannah	District	48.7	64
Twifo Heman Lower Denkyira District	Central	District	48.5	65
Afadzato South District	Volta	District	48.5	66
Asutifi South District	Ahafo	District	48.4	67
Bia West District	Western North	District	48.2	68
Talensi District	Upper East	District	48.2	69
Jasikan District	Oti	District	48.1	70
Fanteakwa North District	Eastern	District	48.0	71
Lower Manya Krobo District	Eastern	District	48.0	72
Nkoranza North District	Bono East	District	48.0	73
Builsa North District	Upper East	District	47.9	74

Name	Region	Description	Score	Ranking
Sekyere Central District	Ashanti	District	47.8	75
Kwahu East District	Eastern	District	47.7	76
Sefwi Akontombra District	Western North	District	47.7	77
Fanteakwa South District	Eastern	District	47.7	78
Banda District	Bono	District	47.6	79
Pusiga District	Upper East	District	47.5	80
Anloga District	Volta	District	47.4	81
Adaklu District	Volta	District	47.2	82
Ekumfi District	Central	District	47.2	83
Upper Manya Krobo District	Eastern	District	47.0	84
Central Tongu District	Volta	District	46.9	85
Kassena Nankana West District	Upper East	District	46.9	86
Tempane District	Upper East	District	46.7	87
Bodi District	Western North	District	46.7	88
Kpandai District	Northern	District	46.6	89
Atwima Mponua District	Ashanti	District	46.4	90
Denkyembour District	Eastern	District	46.4	91
Amansie Central District	Ashanti	District	46.4	92
Nkwanta North District	Oti	District	45.9	93
Pru West District	Bono East	District	45.7	94
Asene-Manso-Akroso District	Eastern	District	45.7	95
Asunafo South District	Ahafo	District	45.6	96
Lambussie District	Upper West	District	45.6	97
Nadowli-Kaleo District	Upper West	District	45.6	98
Atiwa East District	Eastern	District	45.3	99
Sene West District	Bono East	District	45.0	100
Akatsi South District	Volta	District	44.9	101
Nanumba South District	Northern	District	44.9	102
Ajumako/Enyan/Essiam District	Central	District	44.9	103
Nanton District	Northern	District	44.8	104
Central Gonja District	Savannah	District	44.7	105
Sawla-Tuna-Kalba District	Savannah	District	44.3	106
Bunkpurugu-Nakpanduri District	North East	District	44.3	107
Mpohor District	Western	District	44.2	108
Wa West District	Upper West	District	44.2	109
South Dayi District	Volta	District	44.1	110
Birim South District	Eastern	District	43.9	111
Upper West Akim District	Eastern	District	43.7	112
Amenfi Central District	Western	District	43.7	113
Tatale-Sanguli District	Northern	District	43.6	114

Name	Region	Description	Score	Ranking
Sekyere Kumawu District	Ashanti	District	43.2	115
North Gonja District	Savannah	District	43.2	116
Binduri District	Upper East	District	42.9	117
Achiase District	Eastern	District	42.8	118
Ayensuano District	Eastern	District	42.7	119
Builsa South District	Upper East	District	42.6	120
Pru East District	Bono East	District	42.5	121
Zabzugu District	Northern	District	42.4	122
Krachi West District	Oti	District	42.4	123
North Dayi District	Volta	District	42.4	124
Kadjebi District	Oti	District	41.8	125
Tain District	Bono	District	40.9	126
Nabdam District	Upper East	District	40.8	127
Kintampo South District	Bono East	District	40.5	128
Akrofuom District	Ashanti	District	40.3	129
Karaga District	Northern	District	38.8	130
Krachi Nchumuru District	Oti	District	38.5	131
Kwahu Afram Plains South District	Eastern	District	38.2	132
Kwahu Afram Plains North District	Eastern	District	37.7	133
North-East Gonja District	Savannah	District	37.6	134
Dormaa West District	Bono	District	37.4	135
Akatsi North District	Volta	District	37.3	136
Chereponi District	North East	District	36.3	137
Mion District	Northern	District	36.1	138
Mamprugu-Moagduri District	North East	District	36.1	139
Daffiama-Bussie-Issa District	Upper West	District	35.3	140
Wa East District	Upper West	District	34.8	141
Yunyoo-Nansuan District	North East	District	33.6	142
Sekyere Afram Plains District	Ashanti	District	33.1	143
Sene East District	Bono East	District	32.1	144
Municipal				
Adentan Municipal	Greater Accra	Municipal	78.6	1
Ga West Municipal	Greater Accra	Municipal	75.6	2
Ayawaso West Municipal	Greater Accra	Municipal	72.1	3
Awutu Senya East Municipal	Central	Municipal	71.7	4
Kpone-Katamanso Municipal	Greater Accra	Municipal	71.1	5
Tarkwa-Nsuaem Municipal	Western	Municipal	70.4	6
Ga Central Municipal	Greater Accra	Municipal	69.0	7
La Nkwantanang-Madina Municipal	Greater Accra	Municipal	68.3	8
Ga North Municipal	Greater Accra	Municipal	67.2	9

Name	Region	Description	Score	Ranking
Atwima Nwabiagya Municipal	Ashanti	Municipal	67.1	10
Nsawam Adoagyiri Municipal	Eastern	Municipal	67.0	11
Ledzekuku Municipal	Greater Accra	Municipal	64.9	12
Ablekuma West Municipal	Greater Accra	Municipal	64.7	13
Weija-Gbawe Municipal	Greater Accra	Municipal	64.2	14
Offinso South Municipal	Ashanti	Municipal	63.3	15
Ga East Municipal	Greater Accra	Municipal	63.2	16
Ablekuma North Municipal	Greater Accra	Municipal	62.7	17
Kwabre East Municipal	Ashanti	Municipal	62.4	18
Ejisu Municipal	Ashanti	Municipal	60.8	19
Ashaiman Municipal	Greater Accra	Municipal	60.5	20
Tema West Municipal	Greater Accra	Municipal	60.4	21
Korle-Klottey Municipal	Greater Accra	Municipal	60.2	22
Kwahu West Municipal	Eastern	Municipal	59.9	23
Asokwa Municipal	Ashanti	Municipal	58.8	24
La Dade-Kotopon Municipal	Greater Accra	Municipal	58.7	25
Wa Municipal	Upper West	Municipal	58.6	26
Keta Municipal	Volta	Municipal	58.3	27
Assin Fosu Municipal	Central	Municipal	58.0	28
Agona West Municipal	Central	Municipal	57.9	29
Wassa Amenfi West Municipal	Western	Municipal	57.4	30
Ayawaso Central Municipal	Greater Accra	Municipal	57.4	31
New Juaben North Municipal District	Eastern	Municipal	57.4	32
Sissala East Municipal	Upper West	Municipal	57.0	33
Sagnerigu Municipal	Northern	Municipal	56.9	34
Effutu Municipal	Central	Municipal	56.7	35
Asante Akim Central Municipal	Ashanti	Municipal	56.5	36
Okaikwei North Municipal	Greater Accra	Municipal	56.5	37
Nkoranza South Municipal	Bono East	Municipal	56.4	38
Sunyani Municipal	Bono	Municipal	56.4	39
Akuapim North Municipal District	Eastern	Municipal	56.3	40
Ho Municipal	Volta	Municipal	56.1	41
Techiman South Municipal	Bono East	Municipal	56.0	42
Bibiani-Ahwiaso-Bekwai Municipal	Western North	Municipal	56.0	43
Bolgatanga Municipal	Upper East	Municipal	55.6	44
Yendi Municipal	Northern	Municipal	55.5	45
Old Tafo Municipal	Ashanti	Municipal	55.3	46
Gomoa Central Municipal	Central	Municipal	55.2	47
Krowor Municipal	Greater Accra	Municipal	55.1	48
Kpando Municipal	Volta	Municipal	54.8	49

Name	Region	Description	Score	Ranking
Wenchi Municipal	Bono	Municipal	54.8	50
Sunyani West Municipal	Bono	Municipal	54.7	51
Suame Municipal	Ashanti	Municipal	54.6	52
Berekum East Municipal	Bono	Municipal	54.2	53
Komenda/Edina/Eguafo/ Abirem Municipal	Central	Municipal	54.2	54
Ablekuma Central Municipal	Greater Accra	Municipal	53.9	55
Upper Dekyira East Municipal	Central	Municipal	53.8	56
Effia/Kwesimintsim Municipal	Western	Municipal	53.6	57
New Juaben South Municipal	Eastern	Municipal	53.5	58
Mfantsiman Municipal	Central	Municipal	53.3	59
Oforikrom Municipal	Ashanti	Municipal	53.3	60
Suhum Municipal	Eastern	Municipal	52.9	61
Bawku Municipal	Upper East	Municipal	52.6	62
Obuasi Municipal	Ashanti	Municipal	52.5	63
Kwadaso Municipal	Ashanti	Municipal	52.4	64
Ayawaso North Municipal	Greater Accra	Municipal	52.3	65
Asante Akim South Municipal	Ashanti	Municipal	52.0	66
Kintampo North Municipal	Bono East	Municipal	51.7	67
Bekwai Asante Municipal	Ashanti	Municipal	51.7	68
Ketu South Municipal	Volta	Municipal	51.7	69
Ahanta West Municipal	Western	Municipal	51.6	70
Abuakwa North Municipal	Eastern	Municipal	51.4	71
Kwaebibirem Municipal	Eastern	Municipal	50.4	72
Asunafo North Municipal	Ahafo	Municipal	49.9	73
Nzema East Municipal	Western	Municipal	49.9	74
Asokore Mampong Municipal	Ashanti	Municipal	49.5	75
Yilo Krobo Municipal	Eastern	Municipal	49.3	76
Dormaa Central Municipal	Bono	Municipal	49.2	77
Hohoe Municipal	Volta	Municipal	49.2	78
Ahafo Ano North Municipal	Ashanti	Municipal	48.7	79
West Mamprusi Municipal	North East	Municipal	48.5	80
Tano North Municipal	Ahafo	Municipal	48.2	81
Mampong Municipal	Ashanti	Municipal	48.1	82
Sefwi-Wiawso Municipal	Western North	Municipal	47.6	83
Prestea-Huni Valley Municipal	Western	Municipal	47.5	84
Jomoro Municipal	Western	Municipal	47.5	85
Assin North Municipal	Central	Municipal	47.3	86
Jaman South Municipal	Bono	Municipal	47.2	87
Ketu North Municipal	Volta	Municipal	47.2	88
Akuapim South Municipal	Eastern	Municipal	46.8	89

Name	Region	Description	Score	Ranking
West Gonja Municipal	Savannah	Municipal	46.7	90
Tano South Municipal	Ahafo	Municipal	46.5	91
Nandom Municipal	Upper West	Municipal	46.5	92
Abuakwa South Municipal	Eastern	Municipal	46.3	93
Atebubu-Amantin Municipal	Bono East	Municipal	46.0	94
Kassena Nankana Municipal	Upper East	Municipal	45.9	95
East Mamprusi Municipal	North East	Municipal	45.8	96
West Akim Municipal	Eastern	Municipal	45.5	97
Nkwanta South Municipal	Oti	Municipal	45.3	98
Aowin Municipal	Western North	Municipal	44.6	99
Juaben Municipal	Ashanti	Municipal	44.4	100
Wassa Amenfi East Municipal	Western	Municipal	43.8	101
Birim Central Municipal	Eastern	Municipal	43.8	102
Krachi East Municipal	Oti	Municipal	43.6	103
Ga South Municipal	Greater Accra	Municipal	43.5	104
Nanumba North Municipal	Northern	Municipal	43.3	105
Gushiegu Municipal	Northern	Municipal	42.6	106
Jirapa Municipal	Upper West	Municipal	42.4	107
Lawra Municipal	Upper West	Municipal	41.5	108
East Gonja Municipal	Savannah	Municipal	39.0	109
Savelugu Municipal	Northern	Municipal	33.8	110
Metropolitan				
Tema Metropolitan	Greater Accra	Metropolitan	66.6	1
Tamale Metropolitan	Northern	Metropolitan	60.2	2
Kumasi Metropolitan	Ashanti	Metropolitan	58.1	3
Cape Coast Metropolitan	Central	Metropolitan	56.7	4
Accra Metropolitan	Greater Accra	Metropolitan	55.0	5
Sekondi-Takoradi Metropolitan	Western	Metropolitan	48.0	6

Table A14: Education

Name	Region	Description	Score	Ranking
District				
Gomoa East District	Central	District	76.2	1
Atwima Kwanwoma District	Ashanti	District	74.6	2
Kumbungu District	Northern	District	69.0	3
Atwima Nwabiagya North District	Ashanti	District	61.7	4
Adansi South District	Ashanti	District	59.5	5
Twifo Ati-Morkwa District	Central	District	57.0	6
Agortime Ziope District	Volta	District	55.4	7
Afigya Kwabre South District	Ashanti	District	55.3	8
Bia East District	Western North	District	53.0	9
Suaman District	Western North	District	51.8	10
Ningo-Prampram District	Greater Accra	District	51.3	11
Ejura Sekyedumase District	Ashanti	District	50.9	12
Awutu Senya District	Central	District	49.7	13
Bosomtwe District	Ashanti	District	46.8	14
Juaboso District	Western North	District	46.5	15
Agona East District	Central	District	44.8	16
Afigya-Kwabre North District	Ashanti	District	44.8	17
Upper Denkyira West District	Central	District	44.1	18
Amansie South District	Ashanti	District	43.4	19
Tolon District	Northern	District	42.1	20
Offinso North District	Ashanti	District	41.9	21
Twifo Heman Lower Denkyira District	Central	District	41.2	22
Banda District	Bono	District	40.7	23
Amenfi Central District	Western	District	40.5	24
Amansie West District	Ashanti	District	40.1	25
Kassena Nankana West District	Upper East	District	39.7	26
Techiman North District	Bono East	District	38.8	27
Assin South District	Central	District	38.5	28
Sekyere East District	Ashanti	District	38.5	29
Central Tongu District	Volta	District	38.3	30
Bawku West District	Upper East	District	37.2	31
Asutifi North District	Ahafo	District	36.9	32
Shama District	Western	District	36.8	33
Asutifi South District	Ahafo	District	36.7	34
Atwima Mponua District	Ashanti	District	36.7	35
Nkwanta North District	Oti	District	35.9	36
Kadjebi District	Oti	District	35.8	37
Sekyere South District	Ashanti	District	35.5	38

Name	Region	Description	Score	Ranking
Bia West District	Western North	District	35.4	39
Bole District	Savannah	District	35.0	40
Kintampo South District	Bono East	District	34.8	41
Lower Manya Krobo District	Eastern	District	34.6	42
Bongo District	Upper East	District	34.6	43
Bunkpurugu-Nakpanduri District	North East	District	34.5	44
Bolgatanga East District	Upper East	District	34.4	45
Pusiga District	Upper East	District	34.3	46
South Tongu District	Volta	District	33.9	47
North Tongu District	Volta	District	33.9	48
Shai-Osudoku District	Greater Accra	District	33.8	49
Garu District	Upper East	District	33.8	50
Bodi District	Western North	District	33.5	51
Atiwa East District	Eastern	District	33.4	52
Dormaa East District	Bono	District	33.3	53
Wassa East District	Western	District	33.2	54
Nanumba South District	Northern	District	33.0	55
Obuasi East District	Ashanti	District	32.9	56
Ekumfi District	Central	District	32.9	57
Adansi North District	Ashanti	District	32.7	58
Adansi Asokwa District	Ashanti	District	32.5	59
Sissala West District	Upper West	District	32.0	60
Chereponi District	North East	District	31.6	61
Ellembele District	Western	District	31.4	62
Biakoye Nkonya District	Oti	District	31.2	63
Saboba District	Northern	District	31.1	64
Nadowli-Kaleo District	Upper West	District	30.9	65
Asante Akim North District	Ashanti	District	30.9	66
Pru East District	Bono East	District	30.8	67
Bosome Freho District	Ashanti	District	30.4	68
Berekum West District	Bono	District	30.4	69
Ahafo Ano South East District	Ashanti	District	30.3	70
Daffiama-Bussie-Issa District	Upper West	District	30.2	71
Jaman North District	Bono	District	30.2	72
Sefwi Akontombra District	Western North	District	30.1	73
Kpandai District	Northern	District	29.9	74
Mpohor District	Western	District	29.8	75
Ada East District	Greater Accra	District	29.7	76
Nabdam District	Upper East	District	29.6	77
Wa West District	Upper West	District	29.6	78

Name	Region	Description	Score	Ranking
Ada West District	Greater Accra	District	29.6	79
Anloga District	Volta	District	29.5	80
Lambussie District	Upper West	District	29.5	81
Kwahu South District	Eastern	District	29.4	82
South Dayi District	Volta	District	29.3	83
Asunafo South District	Ahafo	District	29.2	84
Krachi West District	Oti	District	29.2	85
Abura/Asebu/Kwamankese District	Central	District	28.9	86
Tempane District	Upper East	District	28.8	87
Builsa North District	Upper East	District	28.7	88
Tain District	Bono	District	28.6	89
Ajumako/Enyan/Essiam District	Central	District	28.2	90
Asikuma/Odoben/Brakwa District	Central	District	28.1	91
Jasikan District	Oti	District	27.9	92
Zabzugu District	Northern	District	27.8	93
Ayensuano District	Eastern	District	27.7	94
Binduri District	Upper East	District	27.6	95
Sekyere Kumawu District	Ashanti	District	27.5	96
Karaga District	Northern	District	27.4	97
Akatsi North District	Volta	District	27.3	98
Atiwa West District	Eastern	District	27.3	99
Asuogyaman District	Eastern	District	27.1	100
Ahafo Ano South-West District	Ashanti	District	27.1	101
North Dayi District	Volta	District	27.1	102
Nanton District	Northern	District	27.0	103
Wa East District	Upper West	District	27.0	104
Asene-Manso-Akroso District	Eastern	District	26.4	105
Dormaa West District	Bono	District	26.4	106
Birim North District	Eastern	District	26.4	107
Fanteakwa South District	Eastern	District	26.2	108
Gomoa West District	Central	District	26.2	109
Talensi District	Upper East	District	26.1	110
Sekyere Central District	Ashanti	District	25.7	111
Upper West Akim District	Eastern	District	25.5	112
Krachi Nchumuru District	Oti	District	25.4	113
Pru West District	Bono East	District	25.3	114
Nkoranza North District	Bono East	District	25.2	115
Upper Manya Krobo District	Eastern	District	25.2	116
Ho West District	Volta	District	25.1	117
Builsa South District	Upper East	District	24.9	118

Name	Region	Description	Score	Ranking
Sene West District	Bono East	District	24.6	119
Fanteakwa North District	Eastern	District	24.4	120
Amansie Central District	Ashanti	District	24.3	121
Sekyere Afram Plains District	Ashanti	District	23.9	122
Akyemansa District	Eastern	District	23.3	123
Adaklu District	Volta	District	23.1	124
Denkyembour District	Eastern	District	23.0	125
Tatale-Sanguli District	Northern	District	22.8	126
North-East Gonja District	Savannah	District	22.3	127
Central Gonja District	Savannah	District	22.2	128
Mion District	Northern	District	21.8	129
Okere District	Eastern	District	20.5	130
Kwahu East District	Eastern	District	20.3	131
Yunyoo-Nansuan District	North East	District	19.8	132
Birim South District	Eastern	District	19.4	133
Achiase District	Eastern	District	19.4	134
Mamprugu-Moagduri District	North East	District	19.2	135
Afadzato South District	Volta	District	19.1	136
Akatsi South District	Volta	District	18.5	137
North Gonja District	Savannah	District	18.5	138
Sene East District	Bono East	District	18.3	139
Sawla-Tuna-Kalba District	Savannah	District	18.2	140
Ayawaso East District	Greater Accra	District	17.6	141
Akrofuom District	Ashanti	District	16.6	142
Kwahu Afram Plains South District	Eastern	District	14.8	143
Kwahu Afram Plains North District	Eastern	District	12.0	144
Municipal				
Ga West Municipal	Greater Accra	Municipal	95.5	1
Kpone-Katamanso Municipal	Greater Accra	Municipal	92.6	2
Adentan Municipal	Greater Accra	Municipal	82.3	3
Awutu Senya East Municipal	Central	Municipal	81.7	4
Ablekuma West Municipal	Greater Accra	Municipal	73.7	5
Kwabre East Municipal	Ashanti	Municipal	65.6	6
Tarkwa-Nsuaem Municipal	Western	Municipal	65.5	7
Ga Central Municipal	Greater Accra	Municipal	61.0	8
Sagnerigu Municipal	Northern	Municipal	60.4	9
Atwima Nwabiagya Municipal	Ashanti	Municipal	58.6	10
Wa Municipal	Upper West	Municipal	58.5	11
La Nkwantanang-Madina Municipal	Greater Accra	Municipal	57.4	12
Ejisu Municipal	Ashanti	Municipal	52.9	13

Name	Region	Description	Score	Ranking
Sunyani Municipal	Bono	Municipal	52.7	14
Wassa Amenfi East Municipal	Western	Municipal	52.4	15
Ga East Municipal	Greater Accra	Municipal	49.7	16
Nsawam Adoagyiri Municipal	Eastern	Municipal	49.7	17
Upper Dekyira East Municipal	Central	Municipal	49.4	18
Offinso South Municipal	Ashanti	Municipal	48.3	19
Ga North Municipal	Greater Accra	Municipal	47.7	20
Tema West Municipal	Greater Accra	Municipal	46.8	21
Ayawaso West Municipal	Greater Accra	Municipal	45.1	22
Yendi Municipal	Northern	Municipal	44.6	23
Ledzekuku Municipal	Greater Accra	Municipal	44.4	24
Kwahu West Municipal	Eastern	Municipal	43.0	25
Effutu Municipal	Central	Municipal	42.7	26
Akuapim South Municipal	Eastern	Municipal	42.2	27
Techiman South Municipal	Bono East	Municipal	41.8	28
Ketu South Municipal	Volta	Municipal	41.2	29
Bolgatanga Municipal	Upper East	Municipal	40.8	30
Sunyani West Municipal	Bono	Municipal	39.1	31
Prestea-Huni Valley Municipal	Western	Municipal	38.7	32
Keta Municipal	Volta	Municipal	38.3	33
Asante Akim Central Municipal	Ashanti	Municipal	38.1	34
Agona West Municipal	Central	Municipal	37.8	35
Sissala East Municipal	Upper West	Municipal	37.7	36
Wassa Amenfi West Municipal	Western	Municipal	37.4	37
Mampong Municipal	Ashanti	Municipal	37.3	38
Sefwi-Wiawso Municipal	Western North	Municipal	37.0	39
Akuapim North Municipal District	Eastern	Municipal	36.9	40
Obuasi Municipal	Ashanti	Municipal	36.1	41
Juaben Municipal	Ashanti	Municipal	36.0	42
Bibiani-Ahwiaso-Bekwai Municipal	Western North	Municipal	36.0	43
Wenchi Municipal	Bono	Municipal	35.4	44
Tano North Municipal	Ahafo	Municipal	35.4	45
New Juaben North Municipal District	Eastern	Municipal	35.3	46
Savelugu Municipal	Northern	Municipal	35.0	47
Assin Fosu Municipal	Central	Municipal	34.0	48
Assin North Municipal	Central	Municipal	34.0	49
Berekum East Municipal	Bono	Municipal	33.8	50
Mfantsiman Municipal	Central	Municipal	33.8	51
Suhum Municipal	Eastern	Municipal	33.8	52
Bawku Municipal	Upper East	Municipal	33.7	53

Name	Region	Description	Score	Ranking
Asunafo North Municipal	Ahafo	Municipal	33.2	54
Tano South Municipal	Ahafo	Municipal	33.1	55
Ashaiman Municipal	Greater Accra	Municipal	33.0	56
New Juaben South Municipal	Eastern	Municipal	32.8	57
West Gonja Municipal	Savannah	Municipal	32.7	58
Ahafo Ano North Municipal	Ashanti	Municipal	32.7	59
West Mamprusi Municipal	North East	Municipal	32.6	60
Yilo Krobo Municipal	Eastern	Municipal	32.6	61
Nkoranza South Municipal	Bono East	Municipal	32.6	62
Nzema East Municipal	Western	Municipal	32.5	63
Asante Akim South Municipal	Ashanti	Municipal	32.2	64
Komenda/Edina/Eguafo/ Abirem Municipal	Central	Municipal	32.1	65
Bekwai Asante Municipal	Ashanti	Municipal	31.9	66
Ketu North Municipal	Volta	Municipal	31.7	67
Nkwanta South Municipal	Oti	Municipal	31.4	68
Jaman South Municipal	Bono	Municipal	31.3	69
East Mamprusi Municipal	North East	Municipal	31.0	70
Nandom Municipal	Upper West	Municipal	30.6	71
Nanumba North Municipal	Northern	Municipal	30.3	72
Kwaebibirem Municipal	Eastern	Municipal	30.2	73
Kpando Municipal	Volta	Municipal	30.2	74
Atebubu-Amantin Municipal	Bono East	Municipal	29.2	75
Aowin Municipal	Western North	Municipal	29.1	76
Asokwa Municipal	Ashanti	Municipal	28.9	77
Birim Central Municipal	Eastern	Municipal	28.4	78
Ho Municipal	Volta	Municipal	28.2	79
Ahanta West Municipal	Western	Municipal	28.1	80
La Dade-Kotopon Municipal	Greater Accra	Municipal	27.8	81
Abuakwa South Municipal	Eastern	Municipal	27.8	82
Dormaa Central Municipal	Bono	Municipal	27.2	83
Weija-Gbawe Municipal	Greater Accra	Municipal	27.1	84
Kintampo North Municipal	Bono East	Municipal	27.0	85
Kassena Nankana Municipal	Upper East	Municipal	26.9	86
Lawra Municipal	Upper West	Municipal	26.8	87
Krowor Municipal	Greater Accra	Municipal	26.3	88
West Akim Municipal	Eastern	Municipal	25.7	89
Abuakwa North Municipal	Eastern	Municipal	24.3	90
Ablekuma North Municipal	Greater Accra	Municipal	24.1	91
Jirapa Municipal	Upper West	Municipal	23.8	92
Hohoe Municipal	Volta	Municipal	23.1	93

Name	Region	Description	Score	Ranking
Jomoro Municipal	Western	Municipal	22.5	94
Suame Municipal	Ashanti	Municipal	21.8	95
Effia/Kwesimintsim Municipal	Western	Municipal	21.3	96
East Gonja Municipal	Savannah	Municipal	20.6	97
Korle-Klottey Municipal	Greater Accra	Municipal	20.4	98
Gushiegu Municipal	Northern	Municipal	20.1	99
Krachi East Municipal	Oti	Municipal	19.4	100
Gomoa Central Municipal	Central	Municipal	19.1	101
Ga South Municipal	Greater Accra	Municipal	18.9	102
Ayawaso Central Municipal	Greater Accra	Municipal	18.8	103
Oforikrom Municipal	Ashanti	Municipal	18.7	104
Ablekuma Central Municipal	Greater Accra	Municipal	17.3	105
Asokore Mampong Municipal	Ashanti	Municipal	17.2	106
Kwadaso Municipal	Ashanti	Municipal	16.8	107
Old Tafo Municipal	Ashanti	Municipal	16.8	108
Okaikwei North Municipal	Greater Accra	Municipal	16.2	109
Ayawaso North Municipal	Greater Accra	Municipal	11.1	110
Metropolitan				
Tamale Metropolitan	Northern	Metropolitan	48.7	1
Cape Coast Metropolitan	Central	Metropolitan	40.9	2
Tema Metropolitan	Greater Accra	Metropolitan	32.6	3
Sekondi-Takoradi Metropolitan	Western	Metropolitan	23.8	4
Kumasi Metropolitan	Ashanti	Metropolitan	21.9	5
Accra Metropolitan	Greater Accra	Metropolitan	19.2	6

Table A15: Health

Name	Region	Description	Score	Ranking
District				
Shai-Osudoku District	Greater Accra	District	77.4	1
Kumbungu District	Northern	District	72.7	2
Ejura Sekyedumase District	Ashanti	District	64.7	3
Afigya Kwabre South District	Ashanti	District	63.9	4
Offinso North District	Ashanti	District	63.8	5
Atwima Nwabiagya North District	Ashanti	District	55.3	6
Bole District	Savannah	District	54.7	7
Bia East District	Western North	District	49.3	8
Tolon District	Northern	District	48.2	9
Asante Akim North District	Ashanti	District	47.2	10
Nkwanta North District	Oti	District	44.4	11
Mamprugu-Moagduri District	North East	District	43.5	12
Karaga District	Northern	District	43.5	13
Atwima Mponua District	Ashanti	District	43.4	14
Pusiga District	Upper East	District	42.9	15
Tatale-Sanguli District	Northern	District	42.6	16
Zabzugu District	Northern	District	41.4	17
Bongo District	Upper East	District	40.9	18
Awutu Senya District	Central	District	39.5	19
Juaboso District	Western North	District	39.3	20
Amansie South District	Ashanti	District	39.3	21
Pru East District	Bono East	District	38.3	22
Ellembele District	Western	District	38.3	23
Bosomtwe District	Ashanti	District	38.0	24
Krachi West District	Oti	District	37.6	25
Obuasi East District	Ashanti	District	37.6	26
Ningo-Prampram District	Greater Accra	District	37.5	27
Twifo Ati-Morkwa District	Central	District	37.3	28
Central Gonja District	Savannah	District	37.2	29
Chereponi District	North East	District	36.4	30
Sekyere East District	Ashanti	District	36.1	31
Kpandai District	Northern	District	36.1	32
Sawla-Tuna-Kalba District	Savannah	District	35.3	33
Tempane District	Upper East	District	35.3	34
Bawku West District	Upper East	District	35.3	35
Nanumba South District	Northern	District	35.1	36
Garu District	Upper East	District	34.6	37
Sene West District	Bono East	District	34.5	38

Name	Region	Description	Score	Ranking
Atwima Kwanwoma District	Ashanti	District	34.4	39
Saboba District	Northern	District	34.3	40
Mpohor District	Western	District	34.1	41
Adansi North District	Ashanti	District	33.9	42
Amenfi Central District	Western	District	33.9	43
Mion District	Northern	District	33.9	44
Lower Manya Krobo District	Eastern	District	33.8	45
Amansie West District	Ashanti	District	33.2	46
Asikuma/Odoben/Brakwa District	Central	District	33.2	47
Pru West District	Bono East	District	33.2	48
Jaman North District	Bono	District	33.1	49
Sekyere South District	Ashanti	District	33.1	50
Dormaa East District	Bono	District	32.9	51
Upper Denkyira West District	Central	District	32.7	52
Shama District	Western	District	32.6	53
Kwahu South District	Eastern	District	32.5	54
Nanton District	Northern	District	32.4	55
Bunkpurugu-Nakpanduri District	North East	District	32.0	56
Wa West District	Upper West	District	31.9	57
Bia West District	Western North	District	31.7	58
Biakoye Nkonya District	Oti	District	31.6	59
Ahafo Ano South-West District	Ashanti	District	30.6	60
Ahafo Ano South East District	Ashanti	District	30.5	61
Afigya-Kwabre North District	Ashanti	District	30.4	62
Nadowli-Kaleo District	Upper West	District	30.2	63
Bolgatanga East District	Upper East	District	30.2	64
North Gonja District	Savannah	District	30.0	65
North Tongu District	Volta	District	30.0	66
Techiman North District	Bono East	District	29.7	67
Talensi District	Upper East	District	29.5	68
Denkyembour District	Eastern	District	29.4	69
Krachi Nchumuru District	Oti	District	29.0	70
Ekumfi District	Central	District	28.6	71
Asutifi North District	Ahafo	District	28.6	72
Atiwa East District	Eastern	District	28.6	73
Wassa East District	Western	District	28.5	74
Asunafo South District	Ahafo	District	28.3	75
Dormaa West District	Bono	District	27.6	76
Gomoa West District	Central	District	27.4	77
Fanteakwa North District	Eastern	District	27.2	78

Name	Region	Description	Score	Ranking
Kadjebi District	Oti	District	27.0	79
Abura/Asebu/Kwamankese District	Central	District	27.0	80
South Tongu District	Volta	District	26.6	81
Gomoa East District	Central	District	26.6	82
Adansi Asokwa District	Ashanti	District	26.5	83
Sissala West District	Upper West	District	26.5	84
Adansi South District	Ashanti	District	26.4	85
Kintampo South District	Bono East	District	26.3	86
Suaman District	Western North	District	26.1	87
Bosome Freho District	Ashanti	District	25.9	88
South Dayi District	Volta	District	25.7	89
Birim North District	Eastern	District	25.4	90
Okere District	Eastern	District	24.9	91
Amansie Central District	Ashanti	District	24.8	92
Asutifi South District	Ahafo	District	24.5	93
Daffiama-Bussie-Issa District	Upper West	District	24.4	94
Nabdam District	Upper East	District	24.3	95
Wa East District	Upper West	District	24.1	96
Ada East District	Greater Accra	District	24.0	97
Nkoranza North District	Bono East	District	24.0	98
Akatsi South District	Volta	District	23.8	99
Kassena Nankana West District	Upper East	District	23.7	100
Agortime Ziope District	Volta	District	23.6	101
Jasikan District	Oti	District	23.4	102
Ayawaso East District	Greater Accra	District	23.3	103
Upper West Akim District	Eastern	District	23.1	104
Bodi District	Western North	District	22.9	105
Central Tongu District	Volta	District	22.9	106
Sene East District	Bono East	District	22.7	107
Fanteakwa South District	Eastern	District	22.4	108
North Dayi District	Volta	District	22.2	109
Builsa South District	Upper East	District	22.0	110
Upper Manya Krobo District	Eastern	District	21.8	111
Yunyoo-Nansuan District	North East	District	21.8	112
Atiwa West District	Eastern	District	21.5	113
Kwahu Afram Plains North District	Eastern	District	21.5	114
Assin South District	Central	District	21.2	115
Asene-Manso-Akroso District	Eastern	District	21.1	116
Twifo Heman Lower Denkyira District	Central	District	20.7	117
Tain District	Bono	District	20.5	118

Name	Region	Description	Score	Ranking
Sekyere Afram Plains District	Ashanti	District	20.3	119
Ayensuano District	Eastern	District	20.0	120
North-East Gonja District	Savannah	District	19.6	121
Agona East District	Central	District	19.6	122
Banda District	Bono	District	19.2	123
Builsa North District	Upper East	District	18.8	124
Sekyere Kumawu District	Ashanti	District	18.8	125
Achiase District	Eastern	District	18.8	126
Ho West District	Volta	District	18.2	127
Binduri District	Upper East	District	17.8	128
Kwahu East District	Eastern	District	17.8	129
Lambussie District	Upper West	District	17.5	130
Ajumako/Enyan/Essiam District	Central	District	16.7	131
Ada West District	Greater Accra	District	16.5	132
Adaklu District	Volta	District	16.4	133
Afadzato South District	Volta	District	16.4	134
Asuogyaman District	Eastern	District	16.3	135
Kwahu Afram Plains South District	Eastern	District	16.2	136
Akrofuom District	Ashanti	District	15.6	137
Sekyere Central District	Ashanti	District	14.7	138
Birim South District	Eastern	District	12.8	139
Sefwi Akontombra District	Western North	District	11.6	140
Anloga District	Volta	District	10.8	141
Akyemansa District	Eastern	District	9.9	142
Berekum West District	Bono	District	7.8	143
Akatsi North District	Volta	District	5.4	144
Municipal				
Nsawam Adoagyiri Municipal	Eastern	Municipal	73.3	1
Tarkwa-Nsuaem Municipal	Western	Municipal	66.9	2
Ga West Municipal	Greater Accra	Municipal	62.8	3
Ejisu Municipal	Ashanti	Municipal	60.5	4
Awutu Senya East Municipal	Central	Municipal	60.2	5
Atwima Nwabiagya Municipal	Ashanti	Municipal	59.3	6
Korle-Klottey Municipal	Greater Accra	Municipal	52.6	7
Techiman South Municipal	Bono East	Municipal	51.7	8
Wa Municipal	Upper West	Municipal	51.3	9
East Mamprusi Municipal	North East	Municipal	49.4	10
Bawku Municipal	Upper East	Municipal	47.4	11
Yendi Municipal	Northern	Municipal	47.1	12
Agona West Municipal	Central	Municipal	45.8	13

Name	Region	Description	Score	Ranking
New Juaben South Municipal	Eastern	Municipal	44.4	14
Sissala East Municipal	Upper West	Municipal	44.2	15
Wassa Amenfi West Municipal	Western	Municipal	43.6	16
Old Tafo Municipal	Ashanti	Municipal	43.3	17
Kintampo North Municipal	Bono East	Municipal	43.2	18
Gushiegu Municipal	Northern	Municipal	41.9	19
Wenchi Municipal	Bono	Municipal	41.4	20
Savelugu Municipal	Northern	Municipal	41.1	21
Upper Dekyira East Municipal	Central	Municipal	40.5	22
Berekum East Municipal	Bono	Municipal	39.5	23
West Gonja Municipal	Savannah	Municipal	39.5	24
Kpone-Katamanso Municipal	Greater Accra	Municipal	39.4	25
Bolgatanga Municipal	Upper East	Municipal	39.0	26
Adentan Municipal	Greater Accra	Municipal	38.7	27
Keta Municipal	Volta	Municipal	38.6	28
La Nkwantanang-Madina Municipal	Greater Accra	Municipal	38.4	29
Jaman South Municipal	Bono	Municipal	37.8	30
Nkoranza South Municipal	Bono East	Municipal	37.7	31
Kwabre East Municipal	Ashanti	Municipal	37.2	32
Ayawaso West Municipal	Greater Accra	Municipal	36.3	33
Kwahu West Municipal	Eastern	Municipal	35.7	34
Offinso South Municipal	Ashanti	Municipal	34.9	35
Ahanta West Municipal	Western	Municipal	34.8	36
Ledzekuku Municipal	Greater Accra	Municipal	34.7	37
Juaben Municipal	Ashanti	Municipal	34.4	38
Ashaiman Municipal	Greater Accra	Municipal	34.3	39
Sagnerigu Municipal	Northern	Municipal	33.9	40
Ayawaso North Municipal	Greater Accra	Municipal	33.8	41
Nanumba North Municipal	Northern	Municipal	33.7	42
Asante Akim Central Municipal	Ashanti	Municipal	33.5	43
Asunafo North Municipal	Ahafo	Municipal	33.5	44
Tano North Municipal	Ahafo	Municipal	32.8	45
West Mamprusi Municipal	North East	Municipal	32.3	46
Bibiani-Ahwiaso-Bekwai Municipal	Western North	Municipal	31.7	47
Atebubu-Amantin Municipal	Bono East	Municipal	31.4	48
Suhum Municipal	Eastern	Municipal	31.2	49
Nzema East Municipal	Western	Municipal	30.8	50
Sunyani West Municipal	Bono	Municipal	30.0	51
Asante Akim South Municipal	Ashanti	Municipal	29.7	52
Mfantsiman Municipal	Central	Municipal	29.6	53

Name	Region	Description	Score	Ranking
Weija-Gbawe Municipal	Greater Accra	Municipal	29.2	54
Dormaa Central Municipal	Bono	Municipal	28.7	55
Abuakwa South Municipal	Eastern	Municipal	28.6	56
Bekwai Asante Municipal	Ashanti	Municipal	28.4	57
Assin Fosu Municipal	Central	Municipal	28.4	58
Ga North Municipal	Greater Accra	Municipal	27.9	59
Kwaebibirem Municipal	Eastern	Municipal	27.7	60
Akuapim North Municipal District	Eastern	Municipal	27.5	61
Obuasi Municipal	Ashanti	Municipal	26.8	62
Mampong Municipal	Ashanti	Municipal	26.8	63
Nandom Municipal	Upper West	Municipal	26.3	64
Krachi East Municipal	Oti	Municipal	26.3	65
Yilo Krobo Municipal	Eastern	Municipal	26.2	66
Komenda/Edina/Eguafo/ Abirem Municipal	Central	Municipal	25.9	67
Effutu Municipal	Central	Municipal	25.9	68
Ahafo Ano North Municipal	Ashanti	Municipal	25.0	69
Nkwanta South Municipal	Oti	Municipal	24.9	70
Akuapim South Municipal	Eastern	Municipal	24.7	71
Kpando Municipal	Volta	Municipal	23.7	72
Okaikwei North Municipal	Greater Accra	Municipal	23.7	73
Asokore Mampong Municipal	Ashanti	Municipal	23.4	74
Ga East Municipal	Greater Accra	Municipal	23.4	75
New Juaben North Municipal District	Eastern	Municipal	22.7	76
West Akim Municipal	Eastern	Municipal	22.0	77
La Dade-Kotopon Municipal	Greater Accra	Municipal	21.9	78
Ketu South Municipal	Volta	Municipal	21.8	79
East Gonja Municipal	Savannah	Municipal	21.6	80
Abuakwa North Municipal	Eastern	Municipal	21.4	81
Jirapa Municipal	Upper West	Municipal	21.2	82
Sefwi-Wiawso Municipal	Western North	Municipal	20.3	83
Tema West Municipal	Greater Accra	Municipal	20.0	84
Tano South Municipal	Ahafo	Municipal	19.7	85
Krowor Municipal	Greater Accra	Municipal	19.2	86
Ketu North Municipal	Volta	Municipal	19.2	87
Birim Central Municipal	Eastern	Municipal	19.1	88
Oforikrom Municipal	Ashanti	Municipal	18.8	89
Jomoro Municipal	Western	Municipal	18.2	90
Assin North Municipal	Central	Municipal	18.2	91
Lawra Municipal	Upper West	Municipal	17.8	92
Ga South Municipal	Greater Accra	Municipal	17.8	93

Name	Region	Description	Score	Ranking
Aowin Municipal	Western North	Municipal	17.6	94
Ga Central Municipal	Greater Accra	Municipal	17.5	95
Ho Municipal	Volta	Municipal	16.8	96
Kassena Nankana Municipal	Upper East	Municipal	16.0	97
Kwadaso Municipal	Ashanti	Municipal	15.6	98
Gomoa Central Municipal	Central	Municipal	15.3	99
Effia/Kwesimintsim Municipal	Western	Municipal	15.2	100
Prestea-Huni Valley Municipal	Western	Municipal	13.5	101
Wassa Amenfi East Municipal	Western	Municipal	13.4	102
Sunyani Municipal	Bono	Municipal	12.4	103
Hohoe Municipal	Volta	Municipal	9.5	104
Ayawaso Central Municipal	Greater Accra	Municipal	7.9	105
Asokwa Municipal	Ashanti	Municipal	6.7	106
Ablekuma Central Municipal	Greater Accra	Municipal	5.5	107
Ablekuma North Municipal	Greater Accra	Municipal	5.3	108
Suame Municipal	Ashanti	Municipal	4.5	109
Ablekuma West Municipal	Greater Accra	Municipal	4.0	110
Metropolitan				
Tamale Metropolitan	Northern	Metropolitan	77.4	1
Tema Metropolitan	Greater Accra	Metropolitan	34.8	2
Cape Coast Metropolitan	Central	Metropolitan	31.9	3
Kumasi Metropolitan	Ashanti	Metropolitan	29.2	4
Accra Metropolitan	Greater Accra	Metropolitan	18.0	5
Sekondi-Takoradi Metropolitan	Western	Metropolitan	15.0	6

Table A16: Governance

Name	Region	Description	Score	Ranking
District				
Saboba District	Northern	District	100.0	1
Afigya-Kwabre North District	Ashanti	District	98.9	2
Bodi District	Western North	District	98.8	3
Birim North District	Eastern	District	98.5	4
Atwima Nwabiagya North District	Ashanti	District	98.4	5
Atiwa West District	Eastern	District	98.3	6
Gomoa East District	Central	District	98.0	7
Ningo-Prampram District	Greater Accra	District	98.0	7
Kpandai District	Northern	District	98.0	7
Pru East District	Bono East	District	97.3	10
Amansie Central District	Ashanti	District	97.0	11
Talensi District	Upper East	District	97.0	11
Jaman North District	Bono	District	96.2	13
Kumbungu District	Northern	District	96.0	14
Agortime Ziope District	Volta	District	96.0	14
Ellembele District	Western	District	95.9	16
Amansie South District	Ashanti	District	95.8	17
Bawku West District	Upper East	District	95.3	18
Builsa North District	Upper East	District	95.0	19
Tain District	Bono	District	95.0	20
Biakoye Nkonya District	Oti	District	95.0	20
Central Gonja District	Savannah	District	95.0	20
Berekum West District	Bono	District	94.7	23
Adansi Asokwa District	Ashanti	District	94.4	24
Ahafo Ano South-West District	Ashanti	District	93.8	25
Adansi South District	Ashanti	District	93.5	26
Bosome Freho District	Ashanti	District	93.1	27
Akrofuom District	Ashanti	District	93.0	28
Techiman North District	Bono East	District	92.6	29
Ho West District	Volta	District	92.5	30
Okere District	Eastern	District	92.4	31
North Gonja District	Savannah	District	92.1	32
South Tongu District	Volta	District	92.0	33
Abura/Asebu/Kwamankese District	Central	District	91.9	34
Ada West District	Greater Accra	District	91.6	35
Garu District	Upper East	District	91.4	36
Banda District	Bono	District	91.3	37
Upper Denkyira West District	Central	District	91.1	38

Name	Region	Description	Score	Ranking
Atwima Kwanwoma District	Ashanti	District	91.0	39
Dormaa East District	Bono	District	91.0	39
Gomoa West District	Central	District	91.0	39
Ayawaso East District	Greater Accra	District	91.0	39
Shai-Osudoku District	Greater Accra	District	91.0	39
Karaga District	Northern	District	91.0	39
Binduri District	Upper East	District	91.0	39
Sissala West District	Upper West	District	91.0	39
Sefwi Akontombra District	Western North	District	91.0	39
Sawla-Tuna-Kalba District	Savannah	District	90.7	48
Akyemansa District	Eastern	District	90.1	49
Asutifi South District	Ahafo	District	90.0	50
Ejura Sekyedumase District	Ashanti	District	90.0	50
Afigya Kwabre South District	Ashanti	District	90.0	50
Asante Akim North District	Ashanti	District	90.0	50
Ada East District	Greater Accra	District	90.0	50
Bunkpurugu-Nakpanduri District	North East	District	90.0	50
Central Tongu District	Volta	District	90.0	50
North Tongu District	Volta	District	90.0	50
Agona East District	Central	District	89.9	58
Daffiama-Bussie-Issa District	Upper West	District	89.9	58
Sene West District	Bono East	District	89.8	60
Adansi North District	Ashanti	District	89.6	61
Bongo District	Upper East	District	89.5	62
Chereponi District	North East	District	89.4	63
Bosomtwe District	Ashanti	District	89.0	64
Kwahu South District	Eastern	District	89.0	64
Upper West Akim District	Eastern	District	89.0	64
Nanumba South District	Northern	District	89.0	64
Sekyere Afram Plains District	Ashanti	District	88.7	68
Fanteakwa North District	Eastern	District	88.5	69
Asikuma/Odoben/Brakwa District	Central	District	88.3	70
Amansie West District	Ashanti	District	88.0	71
Bolgatanga East District	Upper East	District	87.9	72
Adaklu District	Volta	District	87.9	72
Wa East District	Upper West	District	87.5	74
Kwahu East District	Eastern	District	87.2	75
Mion District	Northern	District	87.0	76
Ahafo Ano South East District	Ashanti	District	86.4	77
Twifo Heman Lower Denkyira District	Central	District	86.4	77

Name	Region	Description	Score	Ranking
Twifo Ati-Morkwa District	Central	District	86.2	79
Offinso North District	Ashanti	District	86.0	80
Sene East District	Bono East	District	86.0	80
Upper Manya Krobo District	Eastern	District	86.0	80
Juaboso District	Western North	District	86.0	80
Amenfi Central District	Western	District	85.7	84
Ekumfi District	Central	District	85.0	85
Fanteakwa South District	Eastern	District	85.0	85
Kwahu Afram Plains South District	Eastern	District	85.0	85
Bole District	Savannah	District	85.0	85
Tolon District	Northern	District	84.7	89
Achiase District	Eastern	District	84.3	90
Asene-Manso-Akroso District	Eastern	District	84.0	91
Sekyere Central District	Ashanti	District	84.0	92
Awutu Senya District	Central	District	84.0	92
Nabdam District	Upper East	District	84.0	92
Wa West District	Upper West	District	83.6	95
Nkwanta North District	Oti	District	83.5	96
Akatsi North District	Volta	District	82.8	97
Shama District	Western	District	82.7	98
Asuogyaman District	Eastern	District	82.6	99
Afadzato South District	Volta	District	82.6	99
Obuasi East District	Ashanti	District	82.4	101
Sekyere East District	Ashanti	District	82.0	102
Pru West District	Bono East	District	82.0	102
Kassena Nankana West District	Upper East	District	82.0	102
Pusiga District	Upper East	District	81.7	105
Atiwa East District	Eastern	District	81.5	106
Tempane District	Upper East	District	81.1	107
Lambussie District	Upper West	District	81.0	108
Wassa East District	Western	District	81.0	108
Kintampo South District	Bono East	District	80.4	110
Zabzugu District	Northern	District	80.0	111
Builsa South District	Upper East	District	80.0	111
Anloga District	Volta	District	79.6	113
Assin South District	Central	District	79.5	114
Suaman District	Western North	District	79.2	115
Nadowli-Kaleo District	Upper West	District	79.1	116
Sekyere South District	Ashanti	District	78.0	117
Ajumako/Enyan/Essiam District	Central	District	77.1	118

Name	Region	Description	Score	Ranking
Sekyere Kumawu District	Ashanti	District	76.8	119
Dormaa West District	Bono	District	76.7	120
Asunafo South District	Ahafo	District	75.0	121
Yunyoo-Nansuan District	North East	District	75.0	121
Nanton District	Northern	District	75.0	121
Krachi West District	Oti	District	75.0	121
North-East Gonja District	Savannah	District	75.0	121
South Dayi District	Volta	District	75.0	121
Jasikan District	Oti	District	74.0	127
Akatsi South District	Volta	District	74.0	127
Bia East District	Western North	District	74.0	127
Asutifi North District	Ahafo	District	73.5	130
Krachi Nchumuru District	Oti	District	73.0	131
Mpohor District	Western	District	72.6	132
Denkyembour District	Eastern	District	71.8	133
Bia West District	Western North	District	71.8	133
Mamprugu-Moagduri District	North East	District	71.6	135
Nkoranza North District	Bono East	District	71.4	136
Birim South District	Eastern	District	70.0	137
Tatale-Sanguli District	Northern	District	70.0	137
Ayensuano District	Eastern	District	66.7	139
Kadjebi District	Oti	District	57.0	140
North Dayi District	Volta	District	57.0	140
Kwahu Afram Plains North District	Eastern	District	56.4	142
Lower Manya Krobo District	Eastern	District	51.0	143
Atwima Mponua District	Ashanti	District	50.0	144
Municipal				
Mampong Municipal	Ashanti	Municipal	100.0	1
Ayawaso West Municipal	Greater Accra	Municipal	100.0	1
Ablekuma Central Municipal	Greater Accra	Municipal	99.0	3
Wassa Amenfi West Municipal	Western	Municipal	98.2	4
Gomoa Central Municipal	Central	Municipal	98.0	5
Asante Akim South Municipal	Ashanti	Municipal	97.8	6
Ablekuma North Municipal	Greater Accra	Municipal	97.6	7
Suame Municipal	Ashanti	Municipal	97.0	8
Asante Akim Central Municipal	Ashanti	Municipal	97.0	8
Sunyani West Municipal	Bono	Municipal	97.0	8
Ho Municipal	Volta	Municipal	97.0	8
La Nkwantanang-Madina Municipal	Greater Accra	Municipal	96.6	12
Okaikwei North Municipal	Greater Accra	Municipal	96.3	13

Name	Region	Description	Score	Ranking
Adentan Municipal	Greater Accra	Municipal	96.1	14
Offinso South Municipal	Ashanti	Municipal	96.0	15
Ahafo Ano North Municipal	Ashanti	Municipal	96.0	15
La Dade-Kotopon Municipal	Greater Accra	Municipal	96.0	15
Sagnerigu Municipal	Northern	Municipal	96.0	15
Ga North Municipal	Greater Accra	Municipal	95.7	19
Sunyani Municipal	Bono	Municipal	95.6	20
Nkoranza South Municipal	Bono East	Municipal	95.0	21
Ga Central Municipal	Greater Accra	Municipal	95.0	21
Wa Municipal	Upper West	Municipal	95.0	21
Wenchi Municipal	Bono	Municipal	94.8	24
Ledzekuku Municipal	Greater Accra	Municipal	94.8	24
Bolgatanga Municipal	Upper East	Municipal	94.2	26
Asokwa Municipal	Ashanti	Municipal	94.0	27
Kpando Municipal	Volta	Municipal	94.0	27
Weija-Gbawe Municipal	Greater Accra	Municipal	93.7	29
Yendi Municipal	Northern	Municipal	93.6	30
Atebubu-Amantin Municipal	Bono East	Municipal	93.3	31
New Juaben North Municipal District	Eastern	Municipal	93.0	32
Ga West Municipal	Greater Accra	Municipal	93.0	32
Ayawaso North Municipal	Greater Accra	Municipal	93.0	32
Hohoe Municipal	Volta	Municipal	92.3	35
Ablekuma West Municipal	Greater Accra	Municipal	92.0	36
Mfantsiman Municipal	Central	Municipal	91.9	37
Jaman South Municipal	Bono	Municipal	91.4	38
Ga East Municipal	Greater Accra	Municipal	91.4	38
Korle-Klottey Municipal	Greater Accra	Municipal	91.3	40
Kassena Nankana Municipal	Upper East	Municipal	91.2	41
Atwima Nwabiagya Municipal	Ashanti	Municipal	91.0	42
West Mamprusi Municipal	North East	Municipal	91.0	42
Aowin Municipal	Western North	Municipal	91.0	42
Nsawam Adoagyiri Municipal	Eastern	Municipal	90.9	45
Kwahu West Municipal	Eastern	Municipal	90.8	46
Assin Fosu Municipal	Central	Municipal	90.2	47
Nzema East Municipal	Western	Municipal	90.1	48
Kintampo North Municipal	Bono East	Municipal	90.0	49
Suhum Municipal	Eastern	Municipal	90.0	49
Kpone-Katamanso Municipal	Greater Accra	Municipal	90.0	49
Ga South Municipal	Greater Accra	Municipal	90.0	49
Bibiani-Ahwiaso-Bekwai Municipal	Western North	Municipal	90.0	49

Name	Region	Description	Score	Ranking
Ayawaso Central Municipal	Greater Accra	Municipal	89.7	54
Nandom Municipal	Upper West	Municipal	89.0	55
Ketu North Municipal	Volta	Municipal	89.0	55
Ahanta West Municipal	Western	Municipal	87.9	57
Asokore Mampong Municipal	Ashanti	Municipal	87.8	58
Effutu Municipal	Central	Municipal	87.7	59
Gushiegu Municipal	Northern	Municipal	87.2	60
Abuakwa North Municipal	Eastern	Municipal	86.8	61
Krachi East Municipal	Oti	Municipal	86.0	62
Obuasi Municipal	Ashanti	Municipal	85.6	63
Nkwanta South Municipal	Oti	Municipal	85.6	63
Kwabre East Municipal	Ashanti	Municipal	85.0	65
West Akim Municipal	Eastern	Municipal	85.0	65
Nanumba North Municipal	Northern	Municipal	85.0	65
Effia/Kwesimintsim Municipal	Western	Municipal	84.8	68
Tano North Municipal	Ahafo	Municipal	84.0	69
Komenda/Edina/Eguafo/ Abirem Municipal	Central	Municipal	84.0	69
Prestea-Huni Valley Municipal	Western	Municipal	84.0	69
Bawku Municipal	Upper East	Municipal	83.9	72
West Gonja Municipal	Savannah	Municipal	83.5	73
Upper Dekyira East Municipal	Central	Municipal	83.2	74
Berekum East Municipal	Bono	Municipal	83.2	75
Tarkwa-Nsuaem Municipal	Western	Municipal	82.6	76
Ashaiman Municipal	Greater Accra	Municipal	82.1	77
Asunafo North Municipal	Ahafo	Municipal	82.0	78
Oforikrom Municipal	Ashanti	Municipal	82.0	78
Bekwai Asante Municipal	Ashanti	Municipal	82.0	78
Sissala East Municipal	Upper West	Municipal	82.0	78
Akuapim North Municipal District	Eastern	Municipal	81.5	82
East Mamprusi Municipal	North East	Municipal	81.1	83
Dormaa Central Municipal	Bono	Municipal	81.0	84
Birim Central Municipal	Eastern	Municipal	81.0	84
Kwaebibirem Municipal	Eastern	Municipal	81.0	84
Jomoro Municipal	Western	Municipal	81.0	84
Agona West Municipal	Central	Municipal	80.8	88
Awutu Senya East Municipal	Central	Municipal	80.7	89
Old Tafo Municipal	Ashanti	Municipal	80.6	90
Krowor Municipal	Greater Accra	Municipal	80.0	91
Tema West Municipal	Greater Accra	Municipal	80.0	91
Keta Municipal	Volta	Municipal	80.0	91

Name	Region	Description	Score	Ranking
Ketu South Municipal	Volta	Municipal	80.0	91
Sefwi-Wiawso Municipal	Western North	Municipal	80.0	91
Techiman South Municipal	Bono East	Municipal	79.0	96
Wassa Amenfi East Municipal	Western	Municipal	79.0	96
Kwadaso Municipal	Ashanti	Municipal	78.1	98
Assin North Municipal	Central	Municipal	77.5	99
Lawra Municipal	Upper West	Municipal	77.0	100
Akuapim South Municipal	Eastern	Municipal	76.6	101
Yilo Krobo Municipal	Eastern	Municipal	76.0	102
Ejisu Municipal	Ashanti	Municipal	74.3	103
Jirapa Municipal	Upper West	Municipal	72.4	104
Tano South Municipal	Ahafo	Municipal	70.4	105
Abuakwa South Municipal	Eastern	Municipal	69.0	106
East Gonja Municipal	Savannah	Municipal	65.0	107
New Juaben South Municipal	Eastern	Municipal	61.7	108
Juaben Municipal	Ashanti	Municipal	60.8	109
Savelugu Municipal	Northern	Municipal	0.0	110
Metropolitan				
Tema Metropolitan	Greater Accra	Metropolitan	95.0	1
Kumasi Metropolitan	Ashanti	Metropolitan	94.0	2
Accra Metropolitan	Greater Accra	Metropolitan	90.0	3
Tamale Metropolitan	Northern	Metropolitan	85.5	4
Cape Coast Metropolitan	Central	Metropolitan	84.0	5
Sekondi-Takoradi Metropolitan	Western	Metropolitan	73.6	6

Table A17: Water and Sanitation

Name	Region	Description	Score	Ranking
District				
Suaman District	Western North	District	92.2	1
Agona East District	Central	District	91.7	2
Birim North District	Eastern	District	91.0	3
Abura/Asebu/Kwamankese District	Central	District	89.8	4
Akyemansa District	Eastern	District	89.6	5
Assin South District	Central	District	89.2	6
Afadzato South District	Volta	District	88.7	7
Sissala West District	Upper West	District	88.4	8
Okere District	Eastern	District	88.1	9
Ada East District	Greater Accra	District	87.3	10
Jasikan District	Oti	District	87.0	11
Twifo Ati-Morkwa District	Central	District	86.8	12
Asuogyaman District	Eastern	District	86.6	13
Berekum West District	Bono	District	86.6	14
Sekyere South District	Ashanti	District	86.2	15
Asante Akim North District	Ashanti	District	85.3	16
South Tongu District	Volta	District	85.2	17
Jaman North District	Bono	District	85.2	18
Nadowli-Kaleo District	Upper West	District	84.9	19
Upper Manya Krobo District	Eastern	District	84.7	20
Gomoa West District	Central	District	84.5	21
Lambussie District	Upper West	District	84.1	22
Atwima Mponua District	Ashanti	District	84.0	23
Amansie West District	Ashanti	District	84.0	24
Ayawaso East District	Greater Accra	District	83.8	25
Asikuma/Odoben/Brakwa District	Central	District	83.7	26
Bawku West District	Upper East	District	83.4	27
Adansi Asokwa District	Ashanti	District	83.4	28
Sefwi Akontombra District	Western North	District	83.3	29
Fanteakwa North District	Eastern	District	82.8	30
Anloga District	Volta	District	82.5	31
Bolgatanga East District	Upper East	District	82.1	32
Ahafo Ano South-West District	Ashanti	District	82.1	33
Ho West District	Volta	District	82.0	34
Wassa East District	Western	District	81.7	35
Akatsi South District	Volta	District	81.5	36
Ajumako/Enyan/Essiam District	Central	District	81.5	37
Builsa North District	Upper East	District	81.2	38

Name	Region	Description	Score	Ranking
Fanteakwa South District	Eastern	District	80.7	39
Nanton District	Northern	District	80.6	40
Birim South District	Eastern	District	80.5	41
Dormaa East District	Bono	District	80.5	42
Gomoa East District	Central	District	80.5	43
Shai-Osudoku District	Greater Accra	District	80.4	44
Bongo District	Upper East	District	80.1	45
Nkoranza North District	Bono East	District	79.7	46
Talensi District	Upper East	District	79.6	47
Adaklu District	Volta	District	79.6	48
Awutu Senya District	Central	District	79.5	49
Sekyere Central District	Ashanti	District	79.1	50
Afigya-Kwabre North District	Ashanti	District	79.0	51
Pru West District	Bono East	District	78.9	52
Biakoye Nkonya District	Oti	District	78.7	53
Kassena Nankana West District	Upper East	District	78.7	54
Lower Manya Krobo District	Eastern	District	78.6	55
Garu District	Upper East	District	78.3	56
Ayensuano District	Eastern	District	78.2	57
Ada West District	Greater Accra	District	78.1	58
Atiwa West District	Eastern	District	77.9	59
Asutifi North District	Ahafo	District	77.8	60
Banda District	Bono	District	77.7	61
Twifo Heman Lower Denkyira District	Central	District	77.3	62
North Tongu District	Volta	District	76.6	63
Adansi North District	Ashanti	District	76.6	64
Kwahu East District	Eastern	District	76.6	65
Asunafo South District	Ahafo	District	76.6	66
Kwahu Afram Plains North District	Eastern	District	76.5	67
Ningo-Prampram District	Greater Accra	District	76.3	68
Denkyembour District	Eastern	District	75.2	69
Techiman North District	Bono East	District	74.9	70
Asene-Manso-Akroso District	Eastern	District	74.7	71
Ahafo Ano South East District	Ashanti	District	74.7	72
Tatale-Sanguli District	Northern	District	74.7	73
North Gonja District	Savannah	District	74.7	74
Offinso North District	Ashanti	District	74.6	75
Wa West District	Upper West	District	74.0	76
Saboba District	Northern	District	73.7	77
Kwahu South District	Eastern	District	73.3	78

Name	Region	Description	Score	Ranking
Asutifi South District	Ahafo	District	73.1	79
Ellembele District	Western	District	72.5	80
Agortime Ziope District	Volta	District	72.2	81
Bia West District	Western North	District	72.2	82
Central Tongu District	Volta	District	72.0	83
Bia East District	Western North	District	72.0	84
Pusiga District	Upper East	District	71.5	85
North-East Gonja District	Savannah	District	70.9	86
Juaboso District	Western North	District	70.9	87
Obuasi East District	Ashanti	District	70.8	88
Ejura Sekyedumase District	Ashanti	District	70.6	89
Sawla-Tuna-Kalba District	Savannah	District	70.2	90
Ekumfi District	Central	District	70.1	91
Atwima Kwanwoma District	Ashanti	District	69.9	92
North Dayi District	Volta	District	69.4	93
Kadjebi District	Oti	District	69.3	94
Achiase District	Eastern	District	69.3	95
Sekyere Kumawu District	Ashanti	District	68.4	96
Amansie South District	Ashanti	District	68.2	97
Shama District	Western	District	68.1	98
Tempane District	Upper East	District	67.8	99
Amansie Central District	Ashanti	District	67.8	100
Sekyere East District	Ashanti	District	67.2	101
Bodi District	Western North	District	66.7	102
Upper West Akim District	Eastern	District	66.6	103
Builsa South District	Upper East	District	65.4	104
Tolon District	Northern	District	65.2	105
Nanumba South District	Northern	District	65.0	106
Kwahu Afram Plains South District	Eastern	District	64.9	107
South Dayi District	Volta	District	64.7	108
Krachi West District	Oti	District	64.2	109
Afigya Kwabre South District	Ashanti	District	64.1	110
Central Gonja District	Savannah	District	63.9	111
Upper Denkyira West District	Central	District	63.6	112
Sene West District	Bono East	District	63.4	113
Binduri District	Upper East	District	63.2	114
Bosome Freho District	Ashanti	District	63.0	115
Bosomtwe District	Ashanti	District	62.3	116
Bole District	Savannah	District	62.3	117
Krachi Nchumuru District	Oti	District	62.1	118

Name	Region	Description	Score	Ranking
Mpohor District	Western	District	61.7	119
Kpandai District	Northern	District	61.4	120
Nkwanta North District	Oti	District	60.6	121
Atiwa East District	Eastern	District	60.4	122
Akatsi North District	Volta	District	59.6	123
Bunkpurugu-Nakpanduri District	North East	District	58.2	124
Adansi South District	Ashanti	District	57.7	125
Zabzugu District	Northern	District	57.6	126
Nabdam District	Upper East	District	55.6	127
Akrofuom District	Ashanti	District	54.2	128
Kintampo South District	Bono East	District	53.0	129
Yunyoo-Nansuan District	North East	District	51.0	130
Amenfi Central District	Western	District	48.8	131
Tain District	Bono	District	46.9	132
Dormaa West District	Bono	District	45.5	133
Atwima Nwabiagya North District	Ashanti	District	45.4	134
Mamprugu-Moagduri District	North East	District	41.0	135
Pru East District	Bono East	District	39.8	136
Kumbungu District	Northern	District	39.3	137
Mion District	Northern	District	37.7	138
Sene East District	Bono East	District	32.2	139
Wa East District	Upper West	District	31.1	140
Daffiama-Bussie-Issa District	Upper West	District	28.9	141
Karaga District	Northern	District	25.3	142
Sekyere Afram Plains District	Ashanti	District	22.5	143
Chereponi District	North East	District	21.3	144
Municipal				
Adentan Municipal	Greater Accra	Municipal	94.5	1
La Nkwantanang-Madina Municipal	Greater Accra	Municipal	93.0	2
Ablekuma North Municipal	Greater Accra	Municipal	91.7	3
Ayawaso West Municipal	Greater Accra	Municipal	90.4	4
Ho Municipal	Volta	Municipal	90.4	5
La Dade-Kotopon Municipal	Greater Accra	Municipal	90.4	6
Keta Municipal	Volta	Municipal	90.1	7
Agona West Municipal	Central	Municipal	90.1	8
Sissala East Municipal	Upper West	Municipal	90.0	9
Asokwa Municipal	Ashanti	Municipal	88.5	10
Kwahu West Municipal	Eastern	Municipal	87.9	11
Ga Central Municipal	Greater Accra	Municipal	87.4	12
Kintampo North Municipal	Bono East	Municipal	87.0	13

Name	Region	Description	Score	Ranking
Assin Fosu Municipal	Central	Municipal	86.7	14
Tarkwa-Nsuaem Municipal	Western	Municipal	86.6	15
Akuapim North Municipal District	Eastern	Municipal	86.5	16
Hohoe Municipal	Volta	Municipal	86.5	17
Ashaiman Municipal	Greater Accra	Municipal	86.3	18
Dormaa Central Municipal	Bono	Municipal	86.3	19
Sunyani West Municipal	Bono	Municipal	86.2	20
Kwaebibirem Municipal	Eastern	Municipal	85.9	21
Komenda/Edina/Eguafo/ Abirem Municipal	Central	Municipal	85.7	22
Kwadaso Municipal	Ashanti	Municipal	85.4	23
Yilo Krobo Municipal	Eastern	Municipal	85.3	24
Weija-Gbawe Municipal	Greater Accra	Municipal	85.2	25
Ga North Municipal	Greater Accra	Municipal	83.8	26
Techiman South Municipal	Bono East	Municipal	83.8	27
Gomoa Central Municipal	Central	Municipal	83.6	28
Kwabre East Municipal	Ashanti	Municipal	83.4	29
Yendi Municipal	Northern	Municipal	83.3	30
Abuakwa South Municipal	Eastern	Municipal	83.1	31
Jirapa Municipal	Upper West	Municipal	82.9	32
Atwima Nwabiagya Municipal	Ashanti	Municipal	82.6	33
Nsawam Adoagyiri Municipal	Eastern	Municipal	82.5	34
Kpando Municipal	Volta	Municipal	82.4	35
West Mamprusi Municipal	North East	Municipal	81.9	36
Jomoro Municipal	Western	Municipal	81.5	37
Nzema East Municipal	Western	Municipal	81.4	38
Bekwai Asante Municipal	Ashanti	Municipal	81.2	39
Asante Akim Central Municipal	Ashanti	Municipal	80.9	40
Asokore Mampong Municipal	Ashanti	Municipal	80.9	41
Ablekuma Central Municipal	Greater Accra	Municipal	80.8	42
Sefwi-Wiawso Municipal	Western North	Municipal	80.2	43
Nkoranza South Municipal	Bono East	Municipal	80.2	44
Berekum East Municipal	Bono	Municipal	80.0	45
Tema West Municipal	Greater Accra	Municipal	79.9	46
Wassa Amenfi West Municipal	Western	Municipal	79.8	47
Krowor Municipal	Greater Accra	Municipal	79.5	48
Asunafo North Municipal	Ahafo	Municipal	79.1	49
Korle-Klottey Municipal	Greater Accra	Municipal	79.0	50
Effutu Municipal	Central	Municipal	78.9	51
Ketu North Municipal	Volta	Municipal	78.8	52
Lawra Municipal	Upper West	Municipal	78.4	53

Name	Region	Description	Score	Ranking
Ayawaso Central Municipal	Greater Accra	Municipal	78.2	54
Ahanta West Municipal	Western	Municipal	77.8	55
Kpone-Katamanso Municipal	Greater Accra	Municipal	77.6	56
Nkwanta South Municipal	Oti	Municipal	77.6	57
Krachi East Municipal	Oti	Municipal	77.0	58
Ketu South Municipal	Volta	Municipal	77.0	59
Ledzekuku Municipal	Greater Accra	Municipal	77.0	60
New Juaben South Municipal	Eastern	Municipal	76.8	61
Ablekuma West Municipal	Greater Accra	Municipal	76.7	62
Wa Municipal	Upper West	Municipal	76.6	63
Effia/Kwesimintsim Municipal	Western	Municipal	76.6	64
Bawku Municipal	Upper East	Municipal	76.6	65
Ga West Municipal	Greater Accra	Municipal	76.5	66
Sunyani Municipal	Bono	Municipal	76.4	67
Nandom Municipal	Upper West	Municipal	76.3	68
Bibiani-Ahwiaso-Bekwai Municipal	Western North	Municipal	75.8	69
Mfantsiman Municipal	Central	Municipal	75.5	70
Suhum Municipal	Eastern	Municipal	75.2	71
Oforikrom Municipal	Ashanti	Municipal	75.1	72
New Juaben North Municipal District	Eastern	Municipal	75.0	73
Aowin Municipal	Western North	Municipal	74.6	74
Kassena Nankana Municipal	Upper East	Municipal	73.3	75
East Gonja Municipal	Savannah	Municipal	73.3	76
Abuakwa North Municipal	Eastern	Municipal	73.3	77
Offinso South Municipal	Ashanti	Municipal	73.1	78
Ahafo Ano North Municipal	Ashanti	Municipal	72.8	79
Assin North Municipal	Central	Municipal	72.7	80
West Gonja Municipal	Savannah	Municipal	72.6	81
Bolgatanga Municipal	Upper East	Municipal	72.3	82
Savelugu Municipal	Northern	Municipal	72.2	83
Okaikwei North Municipal	Greater Accra	Municipal	71.8	84
Tano South Municipal	Ahafo	Municipal	71.8	85
Obuasi Municipal	Ashanti	Municipal	71.5	86
Wenchi Municipal	Bono	Municipal	71.4	87
Ejisu Municipal	Ashanti	Municipal	71.2	88
Suame Municipal	Ashanti	Municipal	70.8	89
Asante Akim South Municipal	Ashanti	Municipal	70.8	90
Ayawaso North Municipal	Greater Accra	Municipal	70.6	91
Ga East Municipal	Greater Accra	Municipal	70.3	92
Awutu Senya East Municipal	Central	Municipal	70.2	93

Name	Region	Description	Score	Ranking
Tano North Municipal	Ahafo	Municipal	69.4	94
Akuapim South Municipal	Eastern	Municipal	69.3	95
Upper Dekyira East Municipal	Central	Municipal	68.6	96
Sagnerigu Municipal	Northern	Municipal	68.2	97
Prestea-Huni Valley Municipal	Western	Municipal	66.8	98
Birim Central Municipal	Eastern	Municipal	66.7	99
Juaben Municipal	Ashanti	Municipal	66.6	100
Old Tafo Municipal	Ashanti	Municipal	66.1	101
East Mamprusi Municipal	North East	Municipal	64.6	102
West Akim Municipal	Eastern	Municipal	64.4	103
Jaman South Municipal	Bono	Municipal	63.0	104
Wassa Amenfi East Municipal	Western	Municipal	62.2	105
Gushiegu Municipal	Northern	Municipal	61.6	106
Nanumba North Municipal	Northern	Municipal	60.5	107
Atebubu-Amantin Municipal	Bono East	Municipal	60.0	108
Mampong Municipal	Ashanti	Municipal	52.0	109
Ga South Municipal	Greater Accra	Municipal	47.7	110
Metropolitan				
Tema Metropolitan	Greater Accra	Metropolitan	92.5	1
Sekondi-Takoradi Metropolitan	Western	Metropolitan	86.5	2
Cape Coast Metropolitan	Central	Metropolitan	84.8	3
Kumasi Metropolitan	Ashanti	Metropolitan	80.5	4
Accra Metropolitan	Greater Accra	Metropolitan	78.0	5
Tamale Metropolitan	Northern	Metropolitan	71.8	6

Table A18: ICT

Name	Region	Description	Score	Ranking
District				
Ada East District	Greater Accra	District	77.6	1
Gomoa East District	Central	District	70.4	2
Birim North District	Eastern	District	69.0	3
Ningo-Prampram District	Greater Accra	District	56.6	4
Bosome Freho District	Ashanti	District	56.2	5
Ayawaso East District	Greater Accra	District	54.4	6
Shai-Osudoku District	Greater Accra	District	53.6	7
Adansi Asokwa District	Ashanti	District	52.3	8
Awutu Senya District	Central	District	50.9	9
Gomoa West District	Central	District	49.3	10
Shama District	Western	District	46.5	11
Asutifi North District	Ahafo	District	45.7	12
Atwima Kwanwoma District	Ashanti	District	45.4	13
Asuogyaman District	Eastern	District	44.5	14
Adansi North District	Ashanti	District	43.8	15
Afigya-Kwabre North District	Ashanti	District	42.6	16
Lower Manya Krobo District	Eastern	District	42.0	17
Obuasi East District	Ashanti	District	40.2	18
Nkoranza North District	Bono East	District	39.6	19
Sissala West District	Upper West	District	38.9	20
Akyemansa District	Eastern	District	37.8	21
Amansie West District	Ashanti	District	37.1	22
Birim South District	Eastern	District	37.0	23
Kwahu East District	Eastern	District	36.9	24
Adansi South District	Ashanti	District	36.6	25
Afigya Kwabre South District	Ashanti	District	36.5	26
North Dayi District	Volta	District	36.4	27
Ho West District	Volta	District	36.2	28
Abura/Asebu/Kwamankese District	Central	District	36.1	29
Bolgatanga East District	Upper East	District	35.6	30
Afadzato South District	Volta	District	35.5	31
South Tongu District	Volta	District	35.4	32
Sekyere Central District	Ashanti	District	35.3	33
Okere District	Eastern	District	35.1	34
Assin South District	Central	District	34.9	35
Anloga District	Volta	District	34.8	36
Ada West District	Greater Accra	District	34.7	37
Sekyere South District	Ashanti	District	34.6	38

Name	Region	Description	Score	Ranking
Denkyembour District	Eastern	District	32.8	39
Amansie South District	Ashanti	District	32.3	40
Bosomtwe District	Ashanti	District	31.3	41
Asante Akim North District	Ashanti	District	31.1	42
North Tongu District	Volta	District	31.0	43
Kwahu South District	Eastern	District	30.0	44
Asikuma/Odoben/Brakwa District	Central	District	30.0	45
Bia West District	Western North	District	29.9	46
Ahafo Ano South East District	Ashanti	District	29.9	47
Wassa East District	Western	District	29.1	48
Atiwa West District	Eastern	District	29.0	49
Berekum West District	Bono	District	28.8	50
Adaklu District	Volta	District	28.7	51
Jasikan District	Oti	District	28.1	52
Bawku West District	Upper East	District	27.5	53
Suaman District	Western North	District	27.4	54
Akatsi South District	Volta	District	26.9	55
Agortime Ziope District	Volta	District	26.1	56
South Dayi District	Volta	District	26.0	57
Ejura Sekyedumase District	Ashanti	District	25.4	58
Sekyere East District	Ashanti	District	24.8	59
Sekyere Kumawu District	Ashanti	District	24.4	60
Fanteakwa South District	Eastern	District	23.9	61
Mpohor District	Western	District	22.9	62
Atiwa East District	Eastern	District	22.5	63
Sefwi Akontombra District	Western North	District	22.3	64
Akrofuom District	Ashanti	District	22.2	65
Asene-Manso-Akroso District	Eastern	District	22.1	66
Kwahu Afram Plains North District	Eastern	District	22.0	67
Achiase District	Eastern	District	22.0	68
Atwima Nwabiagya North District	Ashanti	District	21.9	69
Dormaa East District	Bono	District	21.8	70
Jaman North District	Bono	District	21.7	71
Techiman North District	Bono East	District	21.0	72
Ajumako/Enyan/Essiam District	Central	District	21.0	73
Ayensuano District	Eastern	District	20.9	74
Builsa South District	Upper East	District	20.9	75
Tempane District	Upper East	District	20.8	76
Kadjebi District	Oti	District	19.7	77
Agona East District	Central	District	19.4	78

Name	Region	Description	Score	Ranking
Ekumfi District	Central	District	19.2	79
Asunafo South District	Ahafo	District	19.2	80
Ahafo Ano South-West District	Ashanti	District	18.8	81
Ellembele District	Western	District	18.4	82
Garu District	Upper East	District	18.2	83
Amansie Central District	Ashanti	District	18.1	84
Atwima Mponua District	Ashanti	District	18.1	85
Offinso North District	Ashanti	District	18.0	86
Asutifi South District	Ahafo	District	17.8	87
Upper Manya Krobo District	Eastern	District	17.4	88
Fanteakwa North District	Eastern	District	17.1	89
Twifo Heman Lower Denkyira District	Central	District	16.9	90
Lambussie District	Upper West	District	15.9	91
Builsa North District	Upper East	District	15.9	92
Bia East District	Western North	District	15.2	93
Twifo Ati-Morkwa District	Central	District	15.1	94
Tolon District	Northern	District	14.9	95
Binduri District	Upper East	District	14.9	96
Upper West Akim District	Eastern	District	14.4	97
Saboba District	Northern	District	14.2	98
Upper Denkyira West District	Central	District	14.0	99
Bongo District	Upper East	District	13.8	100
Tain District	Bono	District	13.7	101
Juaboso District	Western North	District	12.8	102
Biakoye Nkonya District	Oti	District	12.8	103
Kumbungu District	Northern	District	12.8	104
Sene West District	Bono East	District	12.4	105
Akatsi North District	Volta	District	11.7	106
Bodi District	Western North	District	11.3	107
Central Tongu District	Volta	District	11.3	108
Nabdam District	Upper East	District	10.6	109
Dormaa West District	Bono	District	10.6	110
Kassena Nankana West District	Upper East	District	10.3	111
Kwahu Afram Plains South District	Eastern	District	10.3	112
Sekyere Afram Plains District	Ashanti	District	10.0	113
Amenfi Central District	Western	District	9.6	114
Banda District	Bono	District	9.2	115
Pru West District	Bono East	District	9.1	116
Nanton District	Northern	District	9.0	117
Talensi District	Upper East	District	8.6	118

Name	Region	Description	Score	Ranking
Kintampo South District	Bono East	District	8.0	119
Tatale-Sanguli District	Northern	District	7.8	120
Kpandai District	Northern	District	7.4	121
Sawla-Tuna-Kalba District	Savannah	District	7.3	122
Karaga District	Northern	District	6.9	123
Pusiga District	Upper East	District	6.9	124
Bunkpurugu-Nakpanduri District	North East	District	6.8	125
Pru East District	Bono East	District	6.4	126
Bole District	Savannah	District	6.3	127
Krachi West District	Oti	District	6.0	128
Zabzugu District	Northern	District	5.4	129
Central Gonja District	Savannah	District	5.2	130
Nkwanta North District	Oti	District	5.1	131
Mamprugu-Moagduri District	North East	District	4.9	132
Wa East District	Upper West	District	4.5	133
Daffiama-Bussie-Issa District	Upper West	District	3.4	134
Krachi Nchumuru District	Oti	District	2.9	135
Chereponi District	North East	District	2.8	136
Nadowli-Kaleo District	Upper West	District	2.7	137
Nanumba South District	Northern	District	2.6	138
Wa West District	Upper West	District	1.8	139
Sene East District	Bono East	District	1.6	140
North Gonja District	Savannah	District	0.5	141
Yunyoo-Nansuan District	North East	District	0.4	142
North-East Gonja District	Savannah	District	0.3	143
Mion District	Northern	District	0.0	144
Municipal				
Ablekuma North Municipal	Greater Accra	Municipal	94.7	1
Ayawaso Central Municipal	Greater Accra	Municipal	92.4	2
Ayawaso West Municipal	Greater Accra	Municipal	88.8	3
Weija-Gbawe Municipal	Greater Accra	Municipal	85.9	4
Ga Central Municipal	Greater Accra	Municipal	84.1	5
Adentan Municipal	Greater Accra	Municipal	81.5	6
Ga East Municipal	Greater Accra	Municipal	81.3	7
Ga North Municipal	Greater Accra	Municipal	81.2	8
Suame Municipal	Ashanti	Municipal	78.9	9
Ablekuma West Municipal	Greater Accra	Municipal	76.9	10
Asokwa Municipal	Ashanti	Municipal	76.0	11
Tema West Municipal	Greater Accra	Municipal	75.5	12
Okaikwei North Municipal	Greater Accra	Municipal	74.3	13

Name	Region	Description	Score	Ranking
Ledzekuku Municipal	Greater Accra	Municipal	73.4	14
Oforikrom Municipal	Ashanti	Municipal	71.7	15
Krowor Municipal	Greater Accra	Municipal	70.3	16
Effia/Kwesimintsim Municipal	Western	Municipal	70.1	17
Old Tafo Municipal	Ashanti	Municipal	69.7	18
Ablekuma Central Municipal	Greater Accra	Municipal	67.0	19
Ashaiman Municipal	Greater Accra	Municipal	66.8	20
Kwadaso Municipal	Ashanti	Municipal	66.1	21
Awutu Senya East Municipal	Central	Municipal	65.8	22
Offinso South Municipal	Ashanti	Municipal	64.3	23
New Juaben North Municipal District	Eastern	Municipal	60.7	24
Gomoa Central Municipal	Central	Municipal	60.0	25
La Dade-Kotopon Municipal	Greater Accra	Municipal	57.6	26
Korle-Klottey Municipal	Greater Accra	Municipal	57.6	27
Kpone-Katamanso Municipal	Greater Accra	Municipal	56.0	28
La Nkwantanang-Madina Municipal	Greater Accra	Municipal	56.0	29
Ayawaso North Municipal	Greater Accra	Municipal	52.7	30
New Juaben South Municipal	Eastern	Municipal	51.8	31
Abuakwa North Municipal	Eastern	Municipal	51.1	32
Assin Fosu Municipal	Central	Municipal	50.8	33
Tarkwa-Nsuaem Municipal	Western	Municipal	50.5	34
Ga West Municipal	Greater Accra	Municipal	50.4	35
Akuapim North Municipal District	Eastern	Municipal	49.1	36
Ho Municipal	Volta	Municipal	48.2	37
Effutu Municipal	Central	Municipal	48.1	38
Bibiani-Ahwiaso-Bekwai Municipal	Western North	Municipal	46.3	39
Ejisu Municipal	Ashanti	Municipal	45.1	40
Sunyani Municipal	Bono	Municipal	44.7	41
Keta Municipal	Volta	Municipal	44.5	42
Atwima Nwabiagya Municipal	Ashanti	Municipal	43.8	43
Kpando Municipal	Volta	Municipal	43.7	44
Ga South Municipal	Greater Accra	Municipal	43.2	45
Komenda/Edina/Eguafo/ Abirem Municipal	Central	Municipal	43.1	46
Obuasi Municipal	Ashanti	Municipal	42.7	47
Kwahu West Municipal	Eastern	Municipal	41.8	48
Kwabre East Municipal	Ashanti	Municipal	40.9	49
Nsawam Adoagyiri Municipal	Eastern	Municipal	38.6	50
Ketu South Municipal	Volta	Municipal	38.5	51
Asokore Mampong Municipal	Ashanti	Municipal	38.4	52
Tano South Municipal	Ahafo	Municipal	37.5	53

Name	Region	Description	Score	Ranking
Nkoranza South Municipal	Bono East	Municipal	36.6	54
Mfantsiman Municipal	Central	Municipal	35.8	55
Bekwai Asante Municipal	Ashanti	Municipal	35.0	56
Agona West Municipal	Central	Municipal	34.8	57
Prestea-Huni Valley Municipal	Western	Municipal	34.6	58
Hohoe Municipal	Volta	Municipal	34.6	59
Suhum Municipal	Eastern	Municipal	34.5	60
Jomoro Municipal	Western	Municipal	34.5	61
Berekum East Municipal	Bono	Municipal	34.2	62
Assin North Municipal	Central	Municipal	34.0	63
Asante Akim Central Municipal	Ashanti	Municipal	33.1	64
Bolgatanga Municipal	Upper East	Municipal	31.8	65
Sissala East Municipal	Upper West	Municipal	31.0	66
Wenchi Municipal	Bono	Municipal	30.9	67
West Akim Municipal	Eastern	Municipal	30.4	68
Ahanta West Municipal	Western	Municipal	29.6	69
Asante Akim South Municipal	Ashanti	Municipal	29.6	70
Wassa Amenfi West Municipal	Western	Municipal	28.2	71
Upper Dekyira East Municipal	Central	Municipal	27.0	72
Kwaebibirem Municipal	Eastern	Municipal	27.0	73
Yilo Krobo Municipal	Eastern	Municipal	26.5	74
Sagnerigu Municipal	Northern	Municipal	26.2	75
Mampong Municipal	Ashanti	Municipal	24.4	76
Juaben Municipal	Ashanti	Municipal	24.3	77
Birim Central Municipal	Eastern	Municipal	23.6	78
Techiman South Municipal	Bono East	Municipal	23.6	79
Abuakwa South Municipal	Eastern	Municipal	22.9	80
Dormaa Central Municipal	Bono	Municipal	22.9	81
Kassena Nankana Municipal	Upper East	Municipal	22.1	82
Asunafo North Municipal	Ahafo	Municipal	21.9	83
Bawku Municipal	Upper East	Municipal	21.6	84
Akuapim South Municipal	Eastern	Municipal	21.4	85
Sunyani West Municipal	Bono	Municipal	21.0	86
Sefwi-Wiawso Municipal	Western North	Municipal	20.6	87
Savelugu Municipal	Northern	Municipal	20.5	88
Tano North Municipal	Ahafo	Municipal	19.6	89
Ketu North Municipal	Volta	Municipal	17.3	90
Ahafo Ano North Municipal	Ashanti	Municipal	17.1	91
Atebubu-Amantin Municipal	Bono East	Municipal	16.0	92
Nzema East Municipal	Western	Municipal	14.5	93

Name	Region	Description	Score	Ranking
East Gonja Municipal	Savannah	Municipal	14.3	94
Jaman South Municipal	Bono	Municipal	12.7	95
Wassa Amenfi East Municipal	Western	Municipal	12.0	96
Wa Municipal	Upper West	Municipal	11.8	97
Jirapa Municipal	Upper West	Municipal	11.7	98
Kintampo North Municipal	Bono East	Municipal	11.6	99
Aowin Municipal	Western North	Municipal	10.6	100
Nandom Municipal	Upper West	Municipal	10.2	101
Krachi East Municipal	Oti	Municipal	9.5	102
Yendi Municipal	Northern	Municipal	8.9	103
Lawra Municipal	Upper West	Municipal	7.7	104
Nkwanta South Municipal	Oti	Municipal	7.0	105
Nanumba North Municipal	Northern	Municipal	6.9	106
West Gonja Municipal	Savannah	Municipal	5.4	107
West Mamprusi Municipal	North East	Municipal	4.5	108
East Mamprusi Municipal	North East	Municipal	3.1	109
Gushiegu Municipal	Northern	Municipal	2.1	110
Metropolitan				
Tema Metropolitan	Greater Accra	Metropolitan	78.0	1
Accra Metropolitan	Greater Accra	Metropolitan	69.5	2
Kumasi Metropolitan	Ashanti	Metropolitan	65.0	3
Cape Coast Metropolitan	Central	Metropolitan	41.9	4
Sekondi-Takoradi Metropolitan	Western	Metropolitan	41.0	5
Tamale Metropolitan	Northern	Metropolitan	17.8	6





